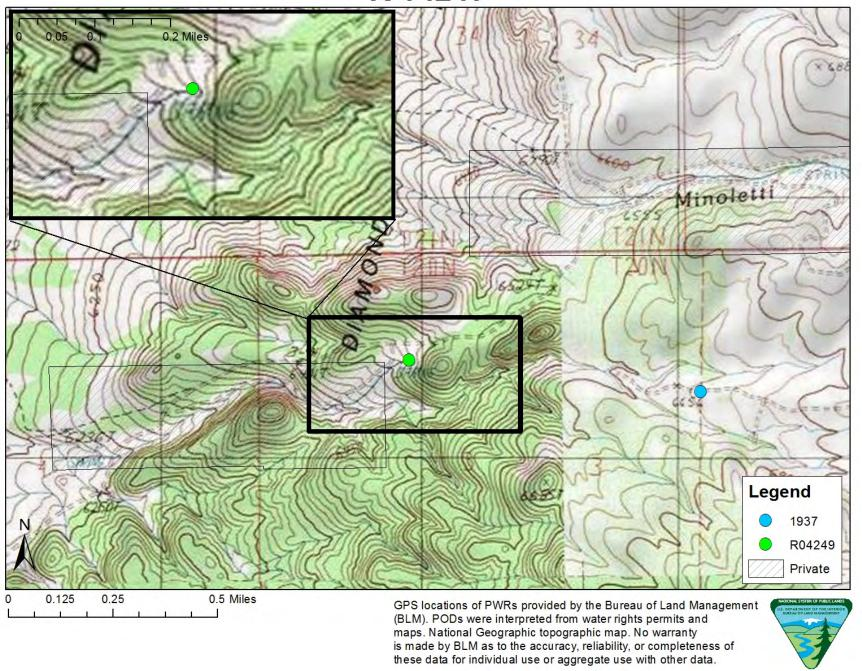
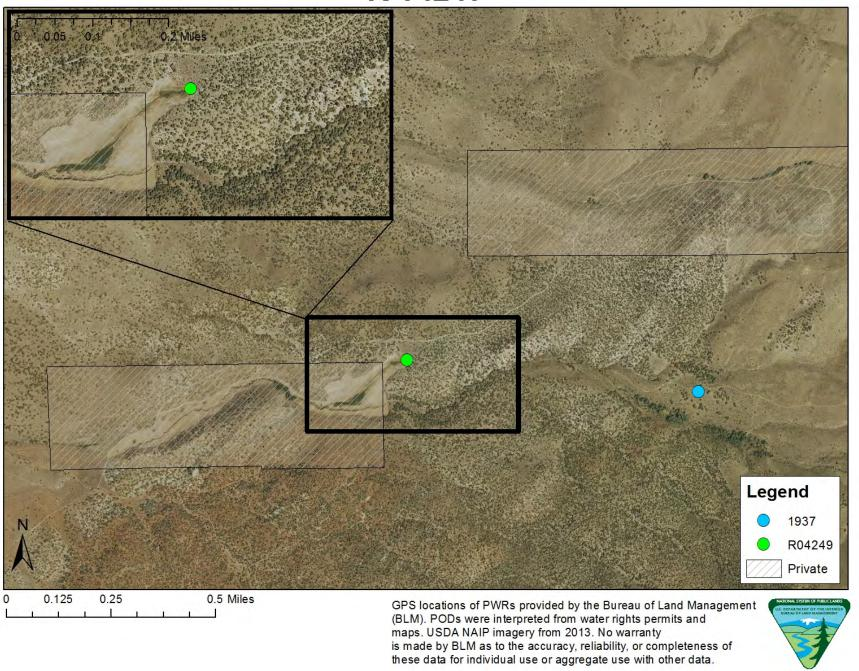
# **BLM-003**

# R-04249



# R-04249



#### ORIGINAL

APPLICATION FOR PERMIT Serial No. /1937 TO APPROPRIATE THE PUBLIC WATERS OF THE STATE OF NEVADA

Date of first receipt and filing in State Engineer's office JAN 25 1911 Returned to applicant for correction Corrected application filed FEB 28 28 28 28 28 28 28 28 28 28 28 28 28
The undersigned August and South and
as hereinafter stated. (If applicant is a corporation give date and
place of incorporation.)
1. The source of the proposed appropriation is  Name of stream, lake, or other source.  Name of stream, lake, or other source.  Name of stream, lake, or other source.  Second-feet.  One second-foot equals 40 miners inches.  The water to be used for Irrigation, power, mining manufacturing, domestic, or other use.  The water is to be diverted from its source at the following point:  Elypeithe as being within a 40-acra subdivision opublic survey, or by course and diviance to a section corner. If on unsurveyed land it should be so stated.
IF THE WATER IS TO BE USED FOR IRRIGATION, SUPPLY THE FOLLOWING INFORMATION:
(a) Number of acres to be irrigated is
381/1 of 381/4 and the 3/81/4 of WE1/4 and US/4 NB/4 of Sec 36, 5 3
(c) Irrigation will begin about and end about and end about, of each year.
IF WATER IS TO BE USED FOR POWER, MINING, TRANSPORTATION, OR OTHER USE, SUPPLY THE FOLLOWING INFORMATION:
(d) Power to be developed ishorse power.
(e) Works to be located
Give 40-acre subdivision on which works will be located, or lacate by course and distance to a section corner.
2
(f) Point of return of water to stream
(g) Remarks

#### DESCRIPTION OF PROPOSED WORKS

stored in reservoirs it should be so stated and i	ne location of the reservoir sho	ald be given with reference to	the legal subdivisions.
Direct ser	- viens	- w	m galing
3 3 3 3 3 3			
<b></b>			
	4		
5. Estimated cost of work	s #500		
3. Estimated time require		t works Co	m tale.
7. Remarks	- · · · · · · ·	a litte	e enen
~	For use of ap	plicant.	
Joan .	, mes,	0- 41	•
7	acorros/	matte	, Applicant.
ig.	udila M	attei	
0	Ву		
		_	
APPRO	VAL OF STATE I	ENGINEER	
This is to certify t	hat I have ex	amined the	foregoing appli-
cation, and do hereby gra			
itations and conditions:	iv viio bamo, b		o rollowing rim
itations and conditions:			
	,		
	9		
	,		
		and shall be	limited to the
amount which can be appl	ied to benefi		
	ied to benefi		
amount which can be appl	ied to benefi second.	cial use, and	d not to exceed
amount which can be appl	ied to benefi second.	cial use, and	d not to exceed
The amount of water to be amount which can be appl cubic feet per Actual construction work	ied to benefi second. shall begin on	cial use, and	d not to exceed
amount which can be applcubic feet per Actual construction work	ied to benefi second. shall begin on ork shall be fi	or beforeled before	d not to exceed
amount which can be applcubic feet per Actual construction work Proof of commencement of we	ied to benefi second. shall begin on ork shall be fi	or beforeled before	d not to exceed
amount which can be applcubic feet per Actual construction work Proof of commencement of wo Work must be prosecuted won or before	ied to benefi second. shall begin or ork shall be fi th reasonable	cial use, and or beforeled beforee diligence	not to exceed
amount which can be applcubic feet per Actual construction work Proof of commencement of we Work must be prosecuted w	ied to benefi second. shall begin or ork shall be fi th reasonable	cial use, and or beforeled beforee diligence	not to exceed
amount which can be applcubic feet per Actual construction work Proof of commencement of we Work must be prosecuted we on or before	ied to benefi second. shall begin or ork shall be fi th reasonable eneficial use	cial use, and or before led before e diligence a	and be completed
amount which can be applcubic feet per Actual construction work Proof of commencement of wo Work must be prosecuted won or before	ied to benefi second. shall begin or ork shall be fi th reasonable eneficial use	cial use, and or before led before e diligence a	and be completed
amount which can be applcubic feet per Actual construction work Proof of commencement of we Work must be prosecuted we on or before	ied to beneficed to beneficial use of water to be	or beforeled beforee diligence as shall be made eneficial us	and be completed ade on or before
amount which can be applcubic feet per Actual construction work Proof of commencement of we work must be prosecuted w on or before Application of water to be Proof of the application with the State Engineer of	ied to beneficed to beneficed to begin on the first threasonable eneficial use of water to be nor before—	or beforeled beforee diligence as shall be made eneficial us	and be completed ade on or before
amount which can be applcubic feet per Actual construction work Proof of commencement of we Work must be prosecuted w on or before Application of water to b	ied to beneficed to beneficed to begin on the first threasonable eneficial use of water to be nor before—	or beforeled beforee diligence as shall be made eneficial us	and be completed ade on or before

#### OMIGINAL

Serial No.193

### APPLICATION FOR PERMIT TO APPROPRIATE THE PUBLIC WATERS OF THE STATE OF NEVADA


Date of first receipt and filing in State Engineer's office 124 25 1311
Returned to applicant for correction 28 1311 165 -9 1311
Corrected application filed 550 23 1311

	Th							Name of	applicant					
of.	E	ur <b>é</b> ka					, C	ount	y of	Eu	reka			
Sta	ate	of_N	bave	9.	_		9	_, he	reby	mak	e_8 a	applio	cation	fo
pe	rmiss	sion t	o aj	propriat	е	the	publi	ic wa	aters	of	the S	State	of Ne	vada
as	here	inaf	er	stated. (	ſſ	app:	Lican	ıt is	acc	orpo	ratio	n giv	e date	an
018	ace o	of in	corp	oration.)						_				
1.	The	sour	ео	f the pro	popo	sed	appr	opr	iatio	n is			small	source.
	spri	ngs,	but	mostly fr	om	snow	wate	er				-		
2.				f water a				0	ne second	_	als 40 miner		econd-	feet
3.	The	water	to	be used	fo	r_ir						domestic, or	other use.	
<b>1</b> .	The	water	is	to be d	iv	erte	d fr	om i	its s	sour	ce at	the	follo	win
escr		g within a 4	0-acre su	E <sup>‡</sup> Sec. 1 bedivision of public sec. 1, T.	irvey	, or by co	urse and d	ilstance t	o a section					
				-				-						
											14			
				S TO BE USED									MATION:	
` '	Num	ber o	f ac	res to b	e i	rri	gated	l is_	28	50 or	less	ı.		
` '	Num	ber o	f ac		e i	rri	gated	l is_	2 t d_SE	0 0r	less	Sec.	4, and	land it
2	Num Des	ber o cript ½ Sec	f acion	eres to be of land	e i	be	gated irri: 4 R <b>a</b> ș	l is gate	d SE	50 or 4 of the by leg	SE <sup>1</sup> al subdivis to the	Sec.	4, and unsurveyed of SE4	land it
b)	Num Des of N	ber o cript 4 Sec	f acion	res to b	to	be	gated irri: 4 Raș dal instruct	l is_gate	d SE Descri	of or of the by leg	SE <sup>1</sup> al subdivis to the	Sec.	4, and unsurveyed of SE4 urned for con	rection,
b)	Num Des of N	ber o cript 4 Sec	f acion	of land T. 20 N.	to	be	gated irri: 4 Raș dal instruct	l is_gate	d SE Descri	of or of the by leg	SE <sup>1</sup> al subdivis to the	Sec.	4, and unsurveyed of SE4 urned for con	rection,
b)	Num Des of N	ber o cript 4 Sec	f acion	of land T. 20 N.	to	be	gated irri: 4 Raș dal instruct	l is_gate	d SE Descri	of or of the by leg	SE <sup>1</sup> al subdivis to the	Sec.	4, and unsurveyed of SE4 urned for con	rection,
b)	Num  Des  of Num  besosta  nd th	ber o cript 1 Sec ted and a de te SE1	f action . 3,	of land T. 20 N.  provided in accord NE and N	to	be R. 54 with spec	gated irri: 1 Ras dal instruct NE 1 0	l is_gate t, M dion from f Se	d SE Descri Described the State	of or of the by leg	SE <sup>1</sup> al subdivis to the	Sec.  Sec.  Sec.  Sec.  SE2  cation is ret	4, and unsurveyed of SE1 urned for cor 54 Es	rection,
b)	Num  Des  of N  be so stand the	ber o	f action . 3,	of land T. 20 N. provided in accord NE1 and N	e i to , i ance E4	be R. 54 with spec	gated irrig	l is gate t, M donfrom f Se	d SE Descri Described the State	of or of	SE <sup>1</sup> al subdivis to the	Sec.  Sec.  Sec.  Sec.  SE2  cation is ret	4, and of SE4	rection,
b)	Num  Des  of Num  besosta  nd th	ber o	f action . 3, scriptor of	of land T. 20 N.  provided in accord NE and N	e i to , i ance E4	be R. 54 with spec	gated irrig	l is gate t, M donfrom f Se	d SE Described the State C . 36	of or of	SE <sup>1</sup> al subdivis to the	Sec.  Sec.  Sec.  Sec.  SE2  cation is ret	4, and unsurveyed of SE1 urned for cor 54 Es	rection,
b)  hould a.	Num  Des  of Notes of the so stand the so st	ber of cript 12 Sected and a due SE 12 igati	f action 3, seription of	of land T. 20 N. provided in accord NE1 and N	to to	be R. 56 with spec of	gated irri Res statinstruct E1 0	gate t, M donfrom f Se	d SE Descri Do M the State C 36	of or of the by leg als Engineer	SE 1 al subdivision the when application to the subdivision that the sub	Sec.	4, and unsurveyed of SE4 to compare the compared for comp	rection, st.
b)  hould a.	Num  Des  of Notes of the so stand the so st	ber of cript 12 Sected and a due SE 12 igati	f action 3, seription of	of land T. 20 N. provided in accord. NE and N	to  to  mance  f  we	be R. 54 with spec of	gated irri Res statinstruct E1 0	gate t, M donfrom f Se  Marc.	d SE Descri. D. M. the State C. 36	of or of the by leg als Engineer	SE 1 al subdivision the when application to the subdivision that the sub	Sec.	4, and unsurveyed of SE4 to compare the compared for comp	rection, st.
c)	Num  Des  of No.  Deso stand the so stand the so stand the so stand the stand the stand the standard s	ber o cript \$\frac{1}{2} \text{ Sec}\$  ted and a de te \text{ SE}\$  igati  st  Month  ER IS T	f action . 3, secription of	of land T. 20 N. provided in accord. NE and N	to  to  mance  E4  market  f  we  For	be R. 56 with spec of	gated irrig 1 Ras slalinstruct NE1 o	gate t, M donfrom f Se  Marc:	d SE Descrit Do M. the State C. 36	of or of the by legs als Engineer b. T.	less SE4 alsubdivis o the when appli	Sec.  Sec.  Ions, or if or in SE2  Cation is retained.  And  and  R USE, S	4, and unsurveyed of SE4 to compare the compared for comp	rection, st.
(b) 1 2 hould a.	Num Des of No. Desosta hd ti	ber o cript \$\frac{1}{2} \text{ Sec} ted and a de te \text{ SE} igati  igati  ER IS T er to ks to	f action . 3, . 3, . of	of land T. 20 N. provided in accord. NE and N	to to to ance E  T  WE FO	be R. 50 of )	gated irrig 4 Ras jal instruct NE 2 0	gate t, M dion from f Se	d SE Descrit D	of of one of	SET al subdivise of the when apply 21 I	Sec.  Sec.  Jons, or if or  SE2  Cation is ret  and  R USE, S	4, and unsurveyed of SE4 to compare the compared for comp	rection, st.
(b) 1/2 hould a c)	Num Des of No. Desosta hd ti	ber o cript \$\frac{1}{2} \text{ Sec} ted and a de te \text{ SE} igati  igati  ER IS T er to ks to	f action . 3, . 3, . of	of land T. 20 N. provided in accord NET and N  ill begi  used for Po develope located	to to to ance E  T  WE FO	be R. 50 of )	gated irrig 4 Ras jal instruct NE 2 0	gate t, M dion from f Se	d SE Descrit D	of of one of	SET al subdivise of the when apply 21 I	Sec.  Sec.  Jons, or if or  SE2  Cation is ret  and  R USE, S	4, and unsurveyed of SE4 to compare the compared for comp	rection, st.
(b) 12 hould a. (c) (d) (e)	Num Dessof Nm Desso Nm De	igati  st  Monti	faction 3, 3, of on W  be be be be be	of land T. 20 N. provided in accord. NE and N  ill begi , o  USED FOR PO  develope  located abdivision on which	to  to  f  m a  f  we  food  d  work	be Re 5-6 of j	gated irrig Ras lalinstruct NE1 o	l is_gate tt, M lion from f Se  Marc. r.  RANSF	d SE Descrit the State c 36	of of one of	SET al subdivise of the when apply 21 I	Sec.  Sec.  Jons, or if or  SE2  Cation is ret  and  R USE, S	4, and unsurveyed of SE4 to compare the compared for comp	rection, st.
c)	Num Dessof Nm Desso Nm De	igati  st  Monti	faction 3, 3, of on W  be be be be be	of land T. 20 N. provided in accord NET and N  ill begi  used for Po develope located	to  to  f  m a  f  we  food  d  work	be Re 5-6 of j	gated irrig Ras lalinstruct NE1 o	l is_gate tt, M lion from f Se  Marc. r.  RANSF	d SE  Descrit. D. M. the State C. 36  h Month  PORTAT.  TION:	of the by lege agine and the control of the control	R OTHE	Sec.  Sec.  Ions, or if or or SE2  Catton is retained in retained	4, and unsurveyed of SE4 to compare the compared for comp	rection, st.
(b) 1/2 hould a c)	Num Dess of Num Dess state Dess s	igati  st  Monti	faction 3, 3, of on W  be be be be be	of land T. 20 N. provided in accord. NE and N  ill begi , o  USED FOR PO  develope  located abdivision on which	to  to  f  m a  f  we  food  d  work	be Re 5-6 of j	gated irrig Ras lalinstruct NE1 o	l is_gate tt, M lion from f Se  Marc. r.  RANSF	d SE  Descrit. D. M. the State C. 36  h Month  PORTAT.  TION:	of the by lege agine and the control of the control	R OTHE	Sec.  Sec.  Ions, or if or or SE2  Catton is retained in retained	4, and unsurveyed of SE4 transfer of SE4 transfer of SUPPLY 1	rection, st.



stored in reservoirs it should be so stated and t	he location of the reservoir should be given with reference to	the legal subdivisions.
		. ×
5. Estimated cost of work	s	
3. Estimated time require	d to construct works	<u> </u>
7. Remarks	2 2	
	For use of applicant.	
	TARMES IN MINE T	
	JAMES MATTEI,	
./	Ву	
Compared N. G. Collins		
This sheet inspected		
	, Engineer.	
A 5 8 20	0 V 0 0	
	VAL OF STATE ENGINEER	
This is to certify the cation, and do hereby gran	hat I have examined the fat the same, subject to the	
This is to certify the cation, and do hereby gran	nt the same, subject to the	
This is to certify the	nt the same, subject to the	e following lim
This is to certify the cation, and do hereby gran	nt the same, subject to the	e following lim
This is to certify the cation, and do hereby gran	nt the same, subject to the	e following lim
This is to certify the cation, and do hereby granitations and conditions:	the same, subject to the same, subject to the same of the same, subject to the same of the same of the same of the same of the same, subject to the same of the same, subject to the same of the same	e following lim
This is to certify the cation, and do hereby grantitations and conditions:  The amount of water to be amount which can be applianced.	the same, subject to the same, subject to the same of the same, subject to the same of the same of the same of the same of the same, subject to the same of the same, subject to the same of the same	e following lim
This is to certify the cation, and do hereby grantitations and conditions:  The amount of water to be amount which can be applicated feet per Actual construction work services.	the same, subject to the same, subject to the same appropriated shall be ied to beneficial use, and second.	e following lim
This is to certify the cation, and do hereby grantitations and conditions:  The amount of water to be amount which can be applicated by the construction works.  Proof of commencement of we	the same, subject to the second to beneficial use, and second.	e following lim
This is to certify the cation, and do hereby grantitations and conditions:  The amount of water to be amount which can be applicated by the construction works.  Proof of commencement of we	the same, subject to the second second.  Shall begin on or before the shall be filed before the second the reasonable diligence as	e following lim
This is to certify the cation, and do hereby grantitations and conditions:  The amount of water to be amount which can be applicable feet per actual construction works. Proof of commencement of wow work must be prosecuted without or before	the same, subject to the second second.  Shall begin on or before the shall be filed before the second the reasonable diligence as	limited to the not to exceed
This is to certify the cation, and do hereby grantitations and conditions:  The amount of water to be amount which can be applicable feet per actual construction works. Proof of commencement of wow work must be prosecuted without or before	the same, subject to the see appropriated shall be ied to beneficial use, and second.  Shall begin on or beforeork shall be filed beforeork reasonable diligence a	limited to the not to exceed
This is to certify the cation, and do hereby grantitations and conditions:  The amount of water to be amount which can be application work some cubic feet per actual construction work some proof of commencement of wo work must be prosecuted without or before	the same, subject to the second of the second.  Shall begin on or before the second or the second or the second of	limited to the not to exceed and be completed de on or before
This is to certify the cation, and do hereby grantitations and conditions:  The amount of water to be amount which can be application work some cubic feet per actual construction work some proof of commencement of work must be prosecuted without or before.  Application of water to be proof of the application	the same, subject to the second second.  Shall begin on or before the shall be filed before the reasonable diligence a second second water to beneficial use shall be material use shall use shall be material use shall be material use shall be material use shall be material use shall use shall be material use shall use s	limited to the not to exceed and be completed de on or before
This is to certify the cation, and do hereby grantitations and conditions:  The amount of water to be amount which can be application work as Proof of commencement of wo work must be prosecuted with on or before  Proof of the application with the State Engineer of	the same, subject to the second second.  Shall begin on or before the shall be filed before the reasonable diligence a second second water to beneficial use shall be material use shall use shall be material use shall be material use shall be material use shall be material use shall use shall be material use shall use s	limited to the not to exceed the completed de on or before e must be filed

MENDED



#### APPLICATION FOR PERMIT

#### TO APPROPRIATE THE PUBLIC WATERS OF THE STATE OF NEVADA

	The und	ersigned	Guidi	ta Mattei				
		-		Nume of				
of_	Eureka			, County	y of Eureka			
Sta	te of	evada		, he	reby make <u>s</u>	appli	catio	n f
per	mission t	o approp	riate the	public wa	ters of the	State	of N	leva
as	hereinaft	er stated	i. (If ap	plicant is	a corporati	ion giv	re da	te a
pla	ce of inc	orporati	on.)					
1.	The sourc	e of the	propose	d appropri	ation is	roston	Cany	on ler sourc
2.	The amoun	t of wat	er appli	ed for is_	1	ners' Inches.	econ	d-fe
3.	The water	to be us	ed for_	-rrigation	and domesti	c		
4.	The water	is to b	oe diver		wer, miniug, manufacturin ts source 2			
poi	nt: SE4 0	f SE 3 Sec	. 1, T. 2	0 N., R. 5	4 E., M.D.H.			
Describ	e as being within a 40-	acre subdivision of p	public survey, or by	course and distance to	a section corner. If on un	isurveyed land	l it should b	e so stal
20	Number of Descripti N., R. 54	acres ton of la	o be irr	igated is_	75 or less.  SE <sup>1</sup> / <sub>4</sub> of S	E Sec.	1, 1	ed land
(b)	Number of Descripti N., R. 54	acres ton of la	o be irr	igated is_	75 or less. $SE_{4}^{1} \text{ of } S$	E Sec.	1, 1	ed land i
(b)	Number of Descripti N., R. 54	acres ton of la	o be irr	igated is_	75 or less.  SE1 of S  Describe by legal subdiv	E Sec.	1, 1	ed land f
(b)	Number of Descripti N., R. 54	acres ton of la	o be irr	igated is_	75 or less.  SE1 of S  Describe by legal subdiv	E Sec.	1, 1	ed land i
(b)	Number of Descripti N., R. 54 e so stated and a desc	acres to on of la	o be irr nd to be	igated is_	75 or less.  SE4 of S  Describe by legal subdivine State Engineer when an	E Sec.	n unsurveyor	ed land i
(b) 20 should b	Number of Descripti N., R. 54 e so stated and a desc	acres ton of late., M.D. Tription provided in	o be irr nd to be .M. accordance with sp	igated is_ irrigated eclal Instruction from tr	75 or less.  SE <sup>1</sup> of S  Describe by legal subdiv	E Sec.	n unsurveyed or co	abo
(b) 20 should b	Number of Descripti N., R. 54 e so stated and a desc  Irrigatio eptember  Month.	acres to on of late on of late on of late on of late o	o be irr nd to be .M. accordance with sp egin about , of eac	igated is_ irrigated ectal Instruction from tr  atMarch h year.	75 or less.  SE4 of S  Describe by legal subdivine State Engineer when an	Ei Sec. visions, or if or	end	abor
(b) 20 should b	Number of Descripti N., R. 54 e so stated and a desc  Irrigatio eptember  Month.	n will be	o be irr nd to be .M. accordance with ap egin about , of eac R POWER, MO FOLLOW	igated is_ irrigated eclal Instruction from tr  atMarch h year.  INING, TRANSPO:	75 or less.  SE4 of S  Describe by legal subdivine State Engineer when an	et Sec.	end	abor
(b) 20 should b	Number of Descripti No., Ro. 54 Les ostated and a description Les	n will be be develobe locat	o be irr nd to be .M. accordance with ap egin about , of eac R POWER, MO FOLLOW	igated is_ irrigated cecial instruction from tr  atMarch h year.  INING, TRANSPO: ING INFORMATI no	SE <sup>1</sup> / <sub>4</sub> of SI Describe by legal subdivise State Engineer when an Month.  RTATION, OR OTHEON:	et Sec. visions, or if or visions, or if or and and ER USE, S	end	abor
(b) 20 should b	Number of Descripti No., Ro. 54 Les ostated and a description Les	n will be be develobe locat	o be irr nd to be .M. accordance with ap egin about , of eac R POWER, MO FOLLOW	igated is_ irrigated cecial instruction from tr  atMarch h year.  INING, TRANSPO: ING INFORMATI no	SE <sup>1</sup> of S  Describe by legal subdivine State Engineer when an Month.  RTATION, OR OTHEON:  horse p	et Sec. visions, or if or visions, or if or and and ER USE, S	end	about the carried and the carried to the carried and the carri
(b) 20 should b	Number of Descripti No., Ro. 54 Les ostated and a description Les	n will be be developed acres subdivision on	o be irr nd to be .M. accordance with as egin about , of eac R POWER, MI FOLLOW DPED is_	igated is_ irrigated irrigated  irrigated  irrigated  irrigated  irrigated  irrigated  irrigated  irrigated  irrigated  irrigated	SE <sup>1</sup> of S  Describe by legal subdivine State Engineer when an Month.  RTATION, OR OTHEON:  horse p	et Sec. visions, or if or visions, or if or and and ER USE, S	end	about the carried and the carried to the carried and the carri
(b) 20 should b	Number of Descripti No., Ro. 54 Les ostated and a description Les	n will be be developed acres subdivision on	o be irr nd to be .M. accordance with as egin about , of eac R POWER, MI FOLLOW DPED is_	igated is_ irrigated cecial instruction from tr  atMarch h year.  INING, TRANSPO: ING INFORMATI no	SE <sup>1</sup> of S  Describe by legal subdivine State Engineer when an Month.  RTATION, OR OTHEON:  horse p	etion corner.	end	about the state of
(b) 20 should b	Number of Descripti No., Ro. 54 Les ostated and a description Les	n will be be developed acres subdivision on	o be irr nd to be .M. accordance with as egin about , of eac R POWER, MI FOLLOW DPED is_	igated is_ irrigated irrigated  irrigated  irrigated  irrigated  irrigated  irrigated  irrigated  irrigated  irrigated  irrigated	75 or less.  SE1 of S  Describe by legal subdit  se State Engineer when an  Month.  RTATION, OR OTH:  ON:  horse p	etion corner.	end	about start THE

State manner in which water is	to be diverted, whether by dam or other works, whether through pipes, ditches, flumes, or other conduits. If water is to
stored in reservoire	s it should be so stated and the location of the reservoir should be given with reference to the legal subdivisions.
*	
,	
5. Estimated	cost of works \$150.00
3. Estimated	time required to construct works <u>Can't tell</u> ,
7. Remarks <u>im</u>	proving a little every year.
	For use of applicant.
	GUIDITA MATTEI,, Applicant.
	Ву
Compared Nag	olline.
	spected
	Engineer.
	, angliou.
	* * * * * * *
	APPROVAL OF STATE ENGINEER
	o certify that I have examined the foregoing appli-
tation, and do	hereby grant the same, subject to the following lime
This pe	ermit is issued subject to any rights on this source
This pe	
This pe	ermit is issued subject to any rights on this source
This pe	ormit is issued subject to any rights on this source of record in this office.
This pe	ormit is issued subject to any rights on this source of record in this office.
This pe	ormit is issued subject to any rights on this source of record in this office.
This pend to a matter	ormit is issued subject to any rights on this source of record in this office.  water to be appropriated shall be limited to the
This pends a matter the amount of mount which c	ormit is issued subject to any rights on this source of record in this office.
This pends a matter  he amount of mount which co.75 cubi	of record in this office.  water to be appropriated shall be limited to the an be applied to beneficial use, and not to exceed
This pend to a matter  he amount of mount which constructions cubic cual constructions.	of record in this office.  water to be appropriated shall be limited to the an be applied to beneficial use, and not to exceed c feet per second.
This per not a matter  the amount of mount which construction construction construction of commence of	of record in this office.  water to be appropriated shall be limited to the an be applied to beneficial use, and not to exceed a feet per second.
This pend not a matter  he amount of mount which constructions cubic ctual constructions for commence or k must be presented as the construction of the construction o	of record in this office.  water to be appropriated shall be limited to the an be applied to beneficial use, and not to exceed a feet per second.  ction work shall begin on or before October 16th.1911.
This per not a matter  the amount of mount which constructions cubic ctual constructions for comment or the must be presented or the presented or the construction or	water to be appropriated shall be limited to the an be applied to beneficial use, and not to exceed a feet per second.  ction work shall begin on or before October 16th.1911 cement of work shall be filed beforeNovember,16th.1911.  cosecuted with reasonable diligence and be completed June 16th,1912.
This per not a matter  the amount of mount which constructions cubic ctual constructions for comment or the must be presented or the presented or the construction or	water to be appropriated shall be limited to the an be applied to beneficial use, and not to exceed a feet per second.  Cition work shall begin on or before October 16th.1911 cement of work shall be filed beforeNovember,16th.1911.  Cosecuted with reasonable diligence and be completed June 16th,1912.  Water to beneficial use shall be made on or before
This per not a matter  the amount of mount which construction of comment or k must be presented in or before pplication of October 16th, 1	water to be appropriated shall be limited to the an be applied to beneficial use, and not to exceed a feet per second.  The content of work shall be filed before November, 16th. 1911.  To secuted with reasonable diligence and be completed June 16th, 1912.  Water to beneficial use shall be made on or before 914.
This per not a matter  the amount of mount which coologo cubic ctual construction of comment or the most be proposed for the approach of the a	water to be appropriated shall be limited to the an be applied to beneficial use, and not to exceed a feet per second.  Cition work shall begin on or before October 16th.1911 cement of work shall be filed beforeNovember,16th.1911.  Cosecuted with reasonable diligence and be completed June 16th,1912.  Water to beneficial use shall be made on or before 1914.
This per not a matter  the amount of mount which construction of comments or k must be presented for the period of the against the State	water to be appropriated shall be limited to the an be applied to beneficial use, and not to exceed a feet per second.  The content of work shall be filed before November, 16th. 1911.  To secuted with reasonable diligence and be completed June 16th, 1912.  Water to beneficial use shall be made on or before 914.  Engineer on or before November, 16th, 1914.
This per not a matter  the amount of mount which construction of comments or k must be presented for the period of the against the State	water to be appropriated shall be limited to the an be applied to beneficial use, and not to exceed a feet per second.  Cition work shall begin on or before October 16th.1911 cement of work shall be filed beforeNovember,16th.1911.  Cosecuted with reasonable diligence and be completed June 16th,1912.  water to beneficial use shall be made on or before 1914.  Explication of water to beneficial use must be filed Engineer on or before November,16th,1914.  HAND AND SEAL this 5th day of September,1911.
This per not a matter  the amount of mount which construction of comments or which the properties of the application of the applications.	water to be appropriated shall be limited to the an be applied to beneficial use, and not to exceed a feet per second.  The content of work shall be filed before November, 16th. 1911.  To secuted with reasonable diligence and be completed June 16th, 1912.  Water to beneficial use shall be made on or before 914.  The polication of water to beneficial use must be filed Engineer on or before November, 16th, 1914.  HAND AND SEAL this 5th day of September, 1911.

# THE STATE OF NEVADA CERTIFICATE OF APPROPRIATION OF WATER

( Mrs.Mary Minoletti, Assignee. ) WHEREAS, ( of Giuditta Mattei. ) has presented to the State Engin	
of the State of Nevada Proof of Application of Water to Beneficial Use, from	.C1
PRESTON CREEK	
through the Mattei ditch, pipe line, flume (and reservoir)	
irrigation, power, stock ( stockwatering ) and domestic purposes, the point of diverson named in se	fe
application being as follows: Main point and first up stream lies in the	11
SWH of NWH of Sec. 2 T. 20 N. R.54 E. M.D.B.& M.	
AND	
NOW KNOW YE. That the State Francisco 1	
Now Know YE, That the State Engineer, under the provisions of Section 29, Chapter XVIII, Statutes	0
1907, has determined the amount of such appropriation as follows:	
Name of appropriator Mrs. Mary Minoletti. Assignee of Giuditta Mattei	٠
Postoffice address Eureka, Eureka County, Nevada.	
Amount of appropriation 0.43 Cubic feet per second.	
Date of appropriation January 25th. 1911.	
Description of irrigated land 9.69 Acres in SW NE Sec. 4.	;
4.42 " " SE; NE; Sec. 4./	
19.21 " " SW NW Sec. 3.	
3.74 " " SE NW Sec. 3.	
1.02 " " SW 1 NE 2 Sec. 3.	
4.08 " " SE 1 NE 2 Sec. 3.	
All in T.20 N, R.54 E, M.D.B.& M.	•
Description of use other than irrigation Domestic and stockwatering.	
The right to water hereby determined is limited toDomestic, stockwatering	
and irrigation. and the use is restricted to the place where acquired and to the	•
surpose for which acquired; rights for irrigation not to exceed three acre-feet per year for each person of him to	
minum appropriation is never determined. Continued title to water depends upon beneficial use of several	
ppropriated.	
IN TESTIMONY WHEREOF, I. W.M. Kearney. State Engineer of Nevada, have hereunto	:
set my hand and the seal of my office, this 17th. day of	
August, A. D. 191.2.	

WUKewuly State Engineer

Checked by Miller April 6, 1912. Township 20 North, Range 54 East 5.44 19.21 3.74

STATE OF NEVADA ) \$5.

County of Eureka ) \$5.

1. Geo. & Nickerson, of Sacramento, Cal., hereby certify that the above map is a true and accurate plat of the Giuditte Matter irrigation morks as taken from the field notes of a survey made by me on Jan. 31, 1812, and at the instance of Mary Minoletti, successor to said Giuditta Matter: that it represents the morks described in Application Nº 1837, together with the location of streams and ditches in the immediate vicinity.

Ges. S. Hickoryon Surveyor

Londs and Wier Rounts -Deeded to Maria Minoletti on 5.pt. 18-1911. Application of GIUDITTA MATTEI

PRESTON CREEK Eureka County NEVADA

43BK3 8-17-12. for 0.43c.f.s.

APPLICATION No. 1937