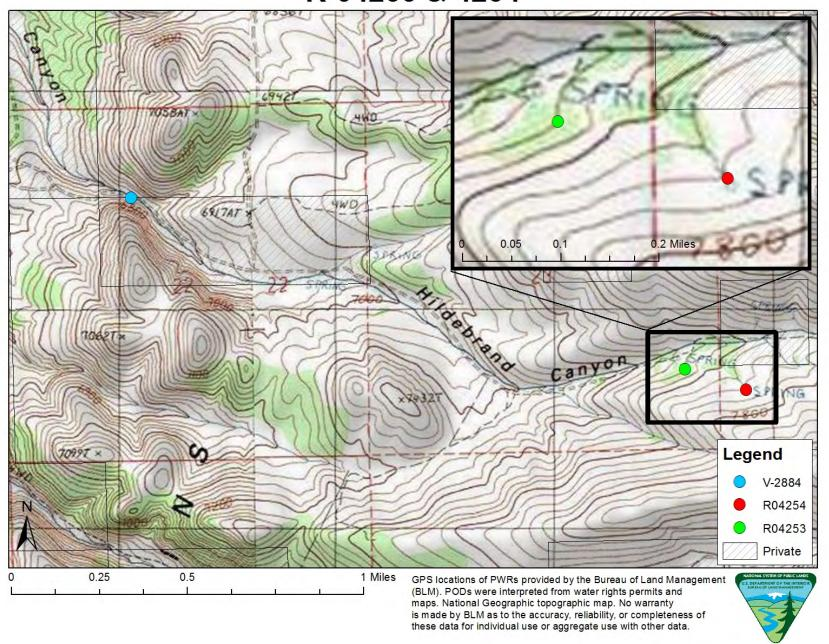
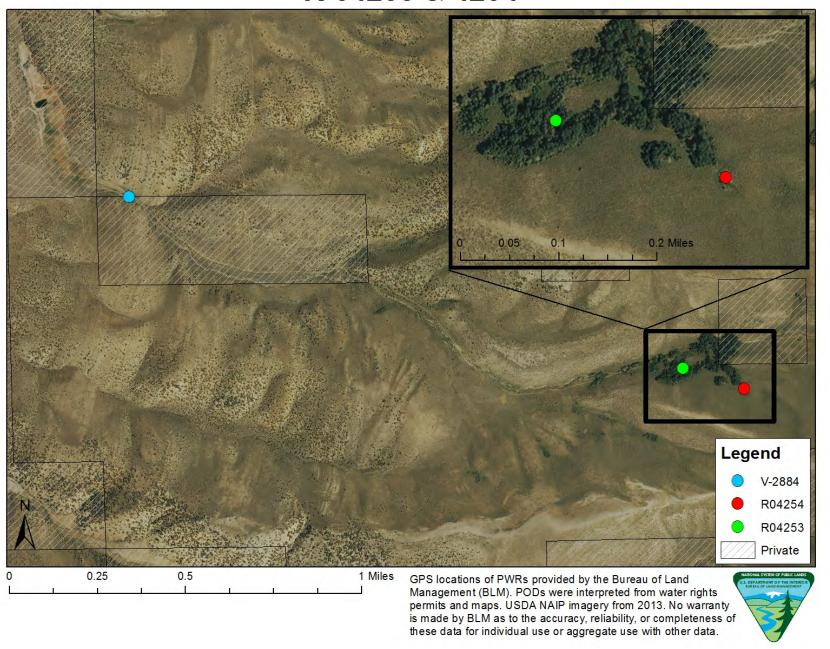
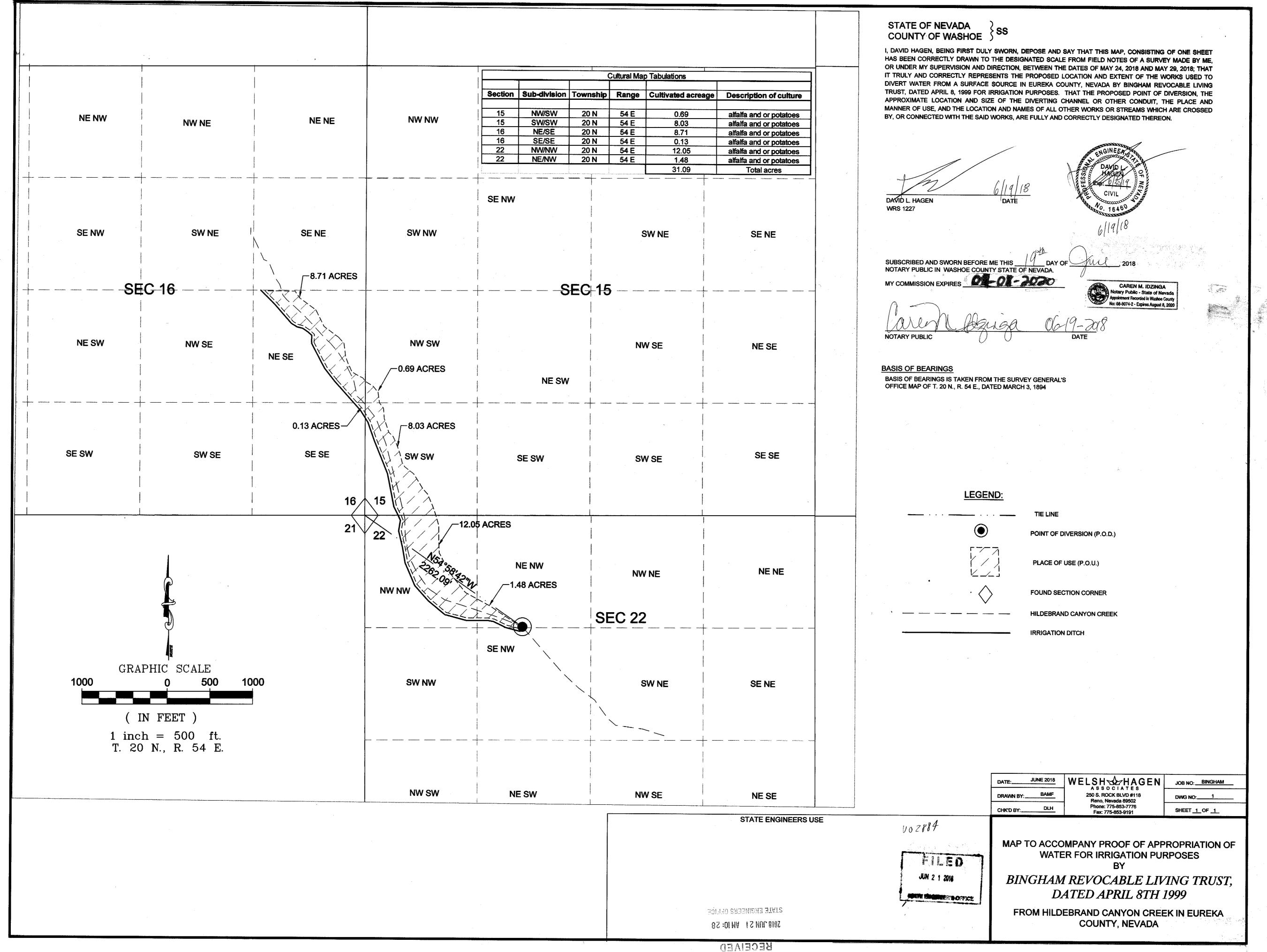
BLM-006

R-04253 & 4254




R-04253 & 4254





V02884



Proof No. V-\$2884

STATE OF NEVADA

PROOF OF APPROPRIATION OF WATER

(Statutory vested water rights are those with a priority date prior to: March 1, 1905 for All Surface Sources; March 22, 1913 for Underground Artesian Waters; March 25, 1939 for Underground Percolating Water)

USE(S):.								
Primary (Plea	ase select onl	y one):						
Irrigation	✓	Stock water		Mining	and Milling		Domestic	
Municipal	\Box	Industrial	\sqcap	Quasi-N	Aunicipal		Commercial	
Federal Rese	rved Right		Other (OT	H)				
Secondary (S	elect all that	may be applicab	le):					
Stock water	\checkmark	Domestic	\checkmark					
NAME OF C	CLAIMANT	Bingl	nam Revoc	able Livin	g Trust, dated	April 8, 199	9	
Address	340 Junipe	r Hill Road		City of	Reno	Cou	nty of Washoe	:
State of Ne	evada	Telephone No.	775-443-	-8077	Email Addre	ss jbingh	am@mtrosehvac	.com
					-			
1. Source of	water	F	Hildebrand	Canyon C	reek and its Tr	ibutaries	· ···	
	Name	of natural water sour	ce (use separa	ate proofs for	each major source	e such as a spri	ng, creek, river or un	derground)
2. The mean				Dite				·
			Dam and	ditch, pipeli	ne, flume, natural	channel, under	ground, etc.	201
3. The water	is diverted f	rom the followin	g point(s):				[7]	ھے سے
NE¼ NW¼	Section 22 T	rom the following	M. D. B. &	M. or at a	point from w	nich the No	thwest corner of	said
Section 22 b	ears N 54° 5	8' 42" W, a distan	ce of 2262	.09 feet				
							1 [2	A
								=
		m the source, attachin nee to a section corne						
4. The date of	of construction	on of the ditch or	other work	s was beg	un 1892			
and complete			1892					
vop.								
5. The natur	e of the clain	nant's title to the	land upon v	which the	source of water	and place	of use is located:	
	USA Land	Patent						
		Patented,	deeded, publi	ic domain wi	th grazing permit,	etc.		
6. The claim	ant's water r	ight was		rded in the	office of the (County Reco	order of	
		County, at Page	e		of Book		of	_ •
7. The amou	int of water o	liverted for the cl	aim's purpo	ose has be	en measured at			
	0	.17		cubic 1	eet per second			
448.83 ga	llons per minute	equals 1 cubic feet p	er second					
06/16 11004								Page

8. The place of use location (For <u>irrigation</u>, skip question #8 and proceed to Question #12):

(List all places of use for the primary and any secondary purposes being claimed, attaching additional sheet(s) as needed. Describe them as being within a 40-acre subdivision, section, township and range of public survey. If on unsurveyed land, it should be stated. If the watering of livestock is accomplished by utilizing the natural stream channel, then describe the 40-acre legal subdivision at the beginning (upstream point) and the legal subdivision at the end of the stream reach.)

QUESTIONS REGARDING WATERING OF LIVESTOCK

9. The approximate nun	nber of animals watered by the	claimant during	the first year of	Year	was
cattle	horses	sheep		other (describe	in remarks)
The watering was condu	acted during each of the followi				
10. The approximate nur	mber of animals watered by the	e claimant in subs	sequent years w	as:	
cattle	horses	sheep		other (describe	in remarks)
11. The water is impour					
	Trou	gh(s), tank(s)s, pool(s), reservoir, natura	al channel, etc.	
	QUESTIONS WITH R	REGARD TO IR	RIGATION		
12. The date of survey of	of ditch, canal, or pipe line was		1892		
13. The dimensions of t	he ditch or canal as originally o	constructed were:	Width on bott	tom2	feet,
width on top3	feet, depth 1	feet, for	+ 5400	lineal feet of in	provement
on a grade of 2 to 4	feet per thousand feet. If o	conduit has been	since enlarged,	complete questi	ions 16 & 1
14. The dimensions and	type of pipeline as originally c	constructed were:	Diameter of		inches wit
a type of pipe of			for		feet in lengt
Exampl	les: Corrugated Metal Pipe, Riveted Iro	on Pipe or Wrapped V	Vooden Pipe		
If conduit has been since	e enlarged, complete questions	16 & 17.			
15. The conduit	<u>has not</u> been enlarged. e one)				
	ement of the ditch, canal or pip		i		
and completed					
06/15 - POA					Page

06/15 - POA

Page 3

27. List the year of priority for reages irrigated prior to March 1, 1905, from all prints of diversion previously described, with their corresponding subdivision. (Attach additional sheets as needed.)

Date	Acres	Q	uarter-Quarter	Section	Township	Range
1892	0.69	acres in the	nw/sw of Sec.	15, T	. <u>20N</u> (N./S.), R. <u>54</u> E.
					(circle	one)
1892	8.03	acres in the	sw/sw of Sec.	, T	. <u>20N</u> (N./S.), R. <u>54</u> E.
					(circle	,
1892	8.71	acres in the	ne/se of Sec.	<u>16</u> , T		
1800					(circle	,
1892	0.13	acres in the	se/se of Sec.	16 , T	(N./S	
1892	12.05	aanaa in tha	/	22 T	`	·
	12.03	acres in the	nw/nw of Sec.	, 1,	(N./S	
1892	1.48	acres in the	ne/nw of Sec.	22 т	20N (N/S), R. <u>54</u> E.
				, , 1.	(circle	one)
		acres in the	of Sec.	, T.	(N./S.), R. E.
	·. 				(circle	
<u> </u>		acres in the	of Sec.	, T.	(N./S.), R E.
					(circle	one)
		acres in the	of Sec.	, T.	(N./S.), R E.
					(circle	,
		acres in the	of Sec.	, T.	(N./S.)), R E.
					•	,
		acres in the	of Sec.	, T.	(N./S.)), R E.
		acres in the	offoo	т	O. 10.	A.D. P.
		acres in the	of Sec.	, 1.	(circle c	one)
		acres in the	of Sec.	. Т.	(N/S.)	ıR. E
			of Sec.	 ,	(eirele d	one)
		acres in the	of Sec.	, T.	(N./S.)	, R. E.
			·		(circle o	one)
		acres in the	of Sec.	, T.	(N./S.)	, R E.
		acres in the	of Sec.	, T.	(N./S.)	, R E.
		acres in the	of Sec.	, T.	(N./S.)	, R E.
					,	*

06/15 - POA

Page 4

ADDITIONAL SUPPORTING REMARKS REGARDING THIS PROOF'S FILING

This creek has been used to irrigate crops for well over 130 years. A copy of the deeds, page 633, 634, and 635 (Eureka County, Nevada) describe the patented land and the transfer of farm utensils and machinery where said land is irrigated. Also mentioned is the John Peters Ranch which was a livestock operation using this land to pasture and water livestock well before the 1900's. Water is removed at the point of diversion and then spread over the land by feeder ditches designed to give maximum coverage for the water. The main ditch (see Application map) follows a course of north-north westerly along the western side of the canyon. John Hancock filed an Application for Patent in 1894 on 560 acres of which the irrigated lands are part. Patent recorded in Nevada State Land Office, Carson City, Nevada. A Land Patent was issued to John Joseph Teicheira in 1901.

Attached is a copy of the 1894 Survey General's Office map of T. 20 N., R. 54 E., showing a reservoir straddling portions of the SW¼ SW¼ of Section 15 and the NW¼ NW¼ of Section 22. This suggests irrigation was occurring before 1894. Also attached is an Affidavit dated September 22, 1976 and signed by Raymond Labarry, Jr. stating that the waters of Hindebrand Canyon Creek had been used for a period of at least ninety (90) years prior to his acquisition of the property.

The undersigned, being first duly sworn, deposes and says that the	facts relative to the appropriation of water by
Bingham Revocable Living Trust, dated 4/8/1999 are full and (Name)	correct to the best of their knowledge and belief.
	authorized by the Claimants to act as their Agent
If proof is not made by the claimant, deponent shall state on this line by	virtue of what authority they represent the claimant.
Name Sam E. Monteleone Signature	your Mentileone
(Please type or print name)	(Please sign in the presence of a Notary Public)
Address 2426 Haida Court	State of Nevada ZIP Code 89506-9118
Telephone Number 775-843-4419 Email Address	oldnevadanwater@gmail.com 2
State of Nevada	
County of Carson City	
Subscribed and sworn to before me on June 1, 2018 (Date)	AN 11:0.
by Sam E. Monteleone	<i>-</i> - - -
Brunda Albertser Signature of Notary Public Required	BRENDA ALBERTSON NOTARY PUBLIC STATE OF NEVADA No. 18-2298-3 My Appt. Exp. April 30, 2022 Notary Stamp or Seal Required

THE FILING FEE IS \$120 FOR FILING EACH PROOF OF APPROPRIATION FORM, WITH THE EXCEPTION OF THE EXCLUSIVE FILING FOR A STOCK WATER CLAIM, WHICH HAS A \$60 FILING FEE.

Page 5

Filing Serial No. 02884

THE STATE OF NEVADA PROOF OF APPROPRIATION OF WATER FOR IRRIGATION

Source Hildebrand Canyon Creek Name of natural water source
The water is diverted from its source Hildebrand Canyon Ditch
Name of ditch, flume or pipe line at the following point(s) SE of NW Section 22, T.20N., R.54E or 130° SE and 2270 feet
List all points of diversion from this source, appending a sheet if necessary
from the NW corner of Section 22 Describe as being within a 40-acre subdivision of public survey, and by course and distance to a section corner. If on unsurveyed
land, it should be stated
(1) Name of claimant United Dressed Beef, Inc.
Address Eureka , County of Eureka
(2) The means of diversion employed. Earth Ditch Dam and ditch, pipe line, flume, etc.
(3) The date of the survey of ditch, canal, or pipe line was Before 1900
(4) The construction of the ditch or other works was begun. Before 1900
and completed. Before 1900
(5) The dimensions of the ditch or canal as originally constructed were: Width on bottom2
feet, width on top
(6) The conduit (has not) been enlarged.
NOTE—If enlargement or extension of ditch was made, supply information under (7) and (8)
(7) The work of enlargement of the ditch or canal was begun
and completed
(8) The dimensions of the ditch or canal as enlarged are: Width on bottomfeet, width or
topfeet, depthfeet, on a grade offeet per thousand feet.
(9) The claimant is (ixix an owner in the above-described conduit.
100% ownership
If claimant is an owner in the conduit, state interest held on this line (10) The nature of the title to the land for which the water right is claimed is
Fee Simple Fee simple, public domain, etc.
(11) Crops of Grasses, potatoes have been grown upon the land irrigated.
(12) The water has been used for irrigation from March 1 to Sept 1
of each year. Day of month Day of month
FILED Aug. 26,1976
Aug. 26 1976
STATE ENGINEER'S OFFIC



(13)	List the year of priority for acreages irrigated prior to sion previously described, with corresponding subdivision	March 1, 1905, from ions, appending extra	n all points of diver a sheets if necessary
	1890's, - 15 acres in the NW of NW 2	of Sec. 22,	Γ. 20 # N , R.54 E
	Year 1890's 10 acres in the SE½ of SE½	of Sec. 16,	Γ. ²⁰ 1 , R. ⁵⁴ E
	1890's , 15 acres in the NE'z of SE'z		
	1890's , 18 acres in the SW文 of SW文	of Sec. 15,	г. 20 Л , R.54 Е
	1890's , 2 acres in the NW2 of SW2	of Sec. 15,	г. 20 Л , R.54 Е
	1899's, 2 acres in the SEZ of NWZ	of Sec22.,	Γ. 20. λ /, R.54E
	acres in the	of Sec	ΓE
	acres in the	of Sec,	Γ, RΕ
	acres in the	of Sec,	Γ RE
	acres in the	of Sec, 7	ΓE
	acres in the	of Sec, 7	ΓE.
	acres in the	of Sec, 7	Γ RE.
	acres in the	of Sec, 7	Γ RΕ.
	acres in the	of Sec, 7	Γ, RΕ.
	acres in the	of Sec, 7	Γ, RΕ.
	acres in the	of Sec, 7	Γ RE.
	acres in the	of Sec, 7	ΓE.
	acres in the	of Sec, 7	ΓE.
	acres in the	of Sec, 7	Γ, RE.
	, acres in the	of Sec, 7	ΓE.
(14)	The maximum acreage irrigated in any year was 62.	Acres	acres.
(15)	The water claimed has (knaxmot) been used for irrigatives initiated. Strike out one not wanted	tion each and every	year since the right
(16)	The years during which no water was used for irriga	tion or during which	the full water right
	was not used were None If water was not used, or used in reduced quant	ity at any time, full informa	tion as to causes and dura-
(17)	tion of non-use should be given, appending a sheet if necessary The claimant's water right was (was not) recorded:		
	County, said record being		•
	, and being a clain	n for	
	of water for the irrig	ation of	
	acres of land in the following legal subdivisions:		
	•••••		
	NOTE—Failure to record in the county in no way invalidates a water in	right but if ditch or right w	as so recorded supply full

information under (17)

purpo	ses other than irrigation: Stock Water
	haracter of the soil is Loam 3 acre-feet per acre per annum h
	used to irrigate the crops. A continuous flow of17or
) Rema	
A cop	y of the deed between John J. Teicheira to Chris Hildebrant, Book 15 of
deeds	, page 633, 634, and 635 describe the patented land and the transfer of
farm	utensils and machinery where said land is irrigated. Also mentioned is
the J	ohn Peters Ranch which was a livestock operation using this land to
pastu	re and water livestock well before the 1900's.
The	water is removed at the point of diversion and then spread over the
land	by feeder ditches designed to give maximum coverage for the water.
Johr	Hancock filed an application for patent in 1894 on 560 acres of which
this	a land is part. Recorded in Nevada State Land office, Carson City, Nev.

	······································
unders	igned, being first duly sworn, deposes and says that the facts relative to the appropriate
vater by	United Dressed Beef are full and correct to the best of his knowle
belief.	Donald D. Eldridge, agent for United Dressed Beef, Inc. If proof is not made by claimant, deponent should state on this line by virtue of what authority he represent
nant	
f	MILDRED K. SANDERS Notary Public — State of Nevodo Washoe County My Commission Expires May 27, 1960 scribed and sworn to before me this A day of angust, 1966
Sub	scribed and sworn to before me this A day of august, 19/
	Notary Public in and for the County of Machae
	· · · · · · · · · · · · · · · · · · ·
	My commission expires may 27, 1980

\$10 FILING FEE MUST ACCOMPANY PROOF

4316



















