Chapter 1 References Introduction and Background

Bureau of Land Management (BLM). 2008a. BLM National Environmental Policy Act. Handbook H-1790-1. Bureau of Land Management National Environmental Policy Act Program. Office of the Assistant Director, Renewable Resources and Planning (WO-200). Washington D.C. January 2008. 2008b. Ely District Record of Decision and Approved Resource Management Plan. BLM Ely District. Ely, Nevada. August 2008. _. 1998. Record of Decision for the Approved Las Vegas Resource Management Plan and Final Environmental Impact Statement. BLM Las Vegas, Nevada Field Office. October 1998. Bureau of Reclamation. 2007. Record of Decision. Colorado River Interim Guidelines for Lower Basin Shortages and the Coordinated Operations for Lake Powell and Lake Mead. December 2007. Center for Business and Economic Research (CBER). 2008. Center for Business and Economic Research at the University of Nevada Las Vegas (CBER), 2008. Population Forecasts, Long-Term Projections for Clark County, Nevada. June 2008. Nevada Department of Water Resources (NDWR). 2010a. Informational Statement Regarding Southern Nevada Water Authority Water Right Applications in Spring, Cave, Dry Lake, and Delamar Valleys. Applications 53987-53992, 54003-54021. Department of Conservation and Natural Resources, Division of Water Resources. Carson City, Nevada. August 19, 2010. 2010b. Second Informational Statement Regarding Southern Nevada Water Authority Water Right Applications in Spring, Cave, Dry Lake, and Delamar Valleys. Applications 53987-53992, 54003-54021. Department of Conservation and Natural Resources, Division of Water Resources. Carson City, Nevada. October 18, 2010.

Nevada Supreme Court. 2010. Opinion Issued on the Matter of Great Basin Water Network, et al. v. State Engineer and Southern Nevada Water Authority. June 27, 2010.

Southern Nevada Water Authority (SNWA). 2009. Southern Nevada Water Authority. Water Resource Plan '09.

Chapter 2 References Description of the Proposed Action and Alternatives

- Avian Power Line Interaction Committee (APLIC). 2006. Suggested Practices for Avian Protection on Power Lines: The State of the Art in 2006. Revised from 1996. Edison Electric Institute. Washington, D.C. 227 pp.
- Avian Power Line Interaction Committee (APLIC) AND U.S. Fish and Wildlife Service (USFWS). 2005. Avian Protection Plan (APP) Guidelines. A Joint Document Prepared by The Edison Electric Institute's Avian Power Line Interaction Committee (APLIC) and U.S. Fish and Wildlife Service (USFWS). April 2005.
- _____. 1994. Mitigating Bird Collisions with Power Lines: The State of the Art in 1994. Edison Electric Institute. Washington, D.C. 78 pp.
- Bureau of Land Management (BLM). 2008a. BLM National Environmental Policy Act. Handbook H-1790-1. Bureau of Land Management National Environmental Policy Act Program. Office of the Assistant Director, Renewable Resources and Planning (WO-200) Washington D.C. January 2008.
- ______. 2008b. Ely District Record of Decision and Approved Resource Management Plan. BLM Ely District. Ely Nevada. August, 2008.
- _____. 1998. Record of Decision for the Approved Las Vegas Resource Management Plan and Final Environmental Impact Statement. BLM Las Vegas, Nevada Field Office. October 1998.
- Colorado River Water Consultants (CRWC). 2008. Study of Long-term Augmentation Options of the Colorado River System. The Seven Colorado River Basin States. March 2008
- Council on Environmental Quality (CEQ). 1981. Forty Most Asked Questions Concerning CEQ's National Environmental Policy Act Regulations. Federal Register, Volume 46, No. 55. March 23, 1981.
- Pipeline Safety and Hazardous Materials Safety Administration (PHMSA). 2010. Safe Pipeline FAQs. U.S. Department of Transportation. Internet website: http://www.phmsa.dot.gov/portal/site/PHMSA/menuitem.ebdc7a8a7e39f2 e55cf2031050248a0c/?vgnextoid=2c6924cc45ea4110VgnVCM1000009ed08998RCRD&vgnextchannel=80837 e2cd44d3110VgnVCM1000009ed07898RCRD&vgnextfmt=print. Accessed February 25, 2010.
- Southern Nevada Water Authority (SNWA). 2009. Southern Nevada Water Authority. Water Resource Plan 09.
- Southern Nevada Water Authority (SNWA). 2011. Southern Nevada Water Authority Clark, Lincoln, and White Pine Counties Groundwater Development Project. Conceptual Plan of Development. Prepared for the U.S. Bureau of Land Management, Nevada State Office. April 2011.
- U.S. Environmental Protection Agency (USEPA). 2002. USEPA Clean Water and Drinking Water Infrastructure Gap Analysis. September 2002.
- Wilson Creek Water Partners. 2010. Plan of Development for the Wilson Creek Wind Project. Lincoln County, Nevada. Applicant: Wilson Creek Power Partners, LLC. February 2010. 85 pp.

3.0 Introduction

- Bureau of Land Management (BLM). 2008. National Environmental Policy Act (NEPA) Handbook H-1790-1. Bureau of Land Management (BLM), National Environmental Policy Act Program, Office of the Assistant Director, Renewable Resources and Planning (WO-200). January 2008.
- Secretary of the Interior. 2009. Climate Change and the Department of the Interior. Secretarial Order 3226 (Amendment 1). January 16, 2009.
- Zahniser, A., J. Cossa, and S. Stewart. 2009. Incorporating Climate Change into BLM Planning and NEPA Processes. BLM National Land Use Planning Conference, Keeping Pace with Change, Portland Oregon. Internet website: http://www.blm.gov/pgdata/etc/medialib/blm/wo/Planning_and_Renewable_Resources/presentations.Par.2279. File.pdf/Incorporating_Climate_Change_into_Planning_and_NEPA_Documents.pdf. Accessed May 1, 2010.

References

Page 1

3.1 Air and Atmospheric Values

- Allan, R. P. and B. J. Soden. 2008. Atmospheric Warming and the Amplifications of Precipitation Extremes. Science 321:1481-1484. Internet website: www.sciencemag.org. Accessed April 4, 2011.
- Arnell, N., C. Liu, R. Compagnucci, L. da Cunha, K. Hanaki, C. Howe, G. Mailu, I. Shiklomanov, E. Stakhiv, and P. Döll. 2001. Hydrology and Water Resources. Pages 191-233 <u>In:</u> J. J. McCarthy, O. F. Canziani, N. A. Leary, D. J. Dokken, and K. S. White, Editors. Climate Change 2001: Impacts, Adaptation and Vulnerability. Cambridge, United Kingdom, Cambridge University Press.
- Bales, R. C., N. P. Molotch, T. H. Painter, M. D. Dettinger, R. Rice, and J. Dozier. 2006. Mountain Hydrology of the Western United States. Water Resources Research 42, W08432.doi:10.1029/2005WR004387.
- Barnett, T. P., D. W. Pierce, H. G. Hidalgo, C. Bonfils, B. D. Santer, T. Das, G. Bala, A. W. Wood, T. Nozawa, A. A. Mirin, D. R. Cayan, and M. D. Dettinger. 2008. Human-induced Changes in the Hydrology of the Western United States. Science 319:1080-1083. Internet website: www.sciencemag.org. Accessed April 4, 2011.
- _____. 2004. The Effects of Climate Change on Water Resources in the West: Introduction and Overview. Climatic Change 62:1-11.
- Bazzaz, F. A. 1990. The Response of Natural Ecosystems to the Rising Global CO₂ Levels. Annual Review of Ecology and Systematics 21:167-196. Internet website: www.annualreviews.org. Accessed April 11, 2011.
- Benson, L., M. Kashgarian, R. Rye, S. Lund, F. Paillet, J. Smoot, C. Kester, S. Mensing, D. Meko, and S. Lindström. 2002. Holocene Multidecadal and Multicentennial Droughts Affecting Northern California and Nevada. Quaternary Science Reviews 21:659-682.
- Blaustein, A., S. Walls, B. Bancroft, J. Lawler, C. Searle, and S. Gervasi. 2010. Direct and Indirect Effects of Climate Change on Amphibian Populations. Diversity 2:281-313.
- Bradley, N. L., A. C. Leopold, J. Ross, and W. Huffaker. 1999. Phenological Changes Reflect Climate Change in Wisconsin. Proceedings of the National Academy of Sciences 96:9701–9704.
- Breshears, D. D., N. S. Cobb, P. M. Rich, K. P. Price, C. D. Allen, R. G. Balice, W. H. Romme, J. H. Kastens, M. L. Floyd, J. Belnap, J. J. Anderson, O. B. Myers, and C. W. Meyer. 2005. Regional Vegetation Die-off in Response to Global-change-type Drought. Proceedings of the National Academy of Sciences 102(42):15144-15148.
- Bureau of Land Management (BLM). 2010. Central Basin and Range Rapid Ecoregional Assessment Final Memorandum I-1-C. Prepared for: Department of the Interior, Bureau of Land Management, Rapid Ecoregional Assessments. Submitted by NatureServe, Arlington, Virginia. August 27, 2010.
- . 2008. Ely District Record of Decision and Approved Resource Management Plan. August 2008.
- ______. 1998. Record of Decision for the Approved Las Vegas Resource Management Plan and Final Environmental Impact Statement. October 1998.
- Burns, C. E., K. M. Johnston, and O. J. Schmitz. 2003. Global Climate Change and Mammalian Species Diversity in U.S. National Parks. Proceedings of the National Academy of Sciences 100(20):11474-11477.

Chambers, J. C. 2008. Climate Change and the Great Basin. USDA Forest Service General Technical Report RMRS-GTR-204. Rocky Mountain Research Station. Reno. Nevada.

- Clean Air Status and Trends Network (CASTNET). 2010. Nitrogen and Sulfur Deposition Trends at Great Basin National Park (Site GRB411). Internet website: http://java.epa.gov/castnet/epa_jsp/sites.jsp. Accessed April 20, 2011.
- Cayan, D. R., K. T. Redmond, and L. G. Riddle. 1999. ENSO and Hydrologic Extremes in the Western United States. Journal of Climate 12:2881-2893.
- Christensen, J. H., B. Hewitson, A. Busuioc, A. Chen, X. Gao, I. Held, R. Jones, R. K. Kolli, W. T. Kwon, R. Laprise, V. Magaña Rueda, L. Mearns, C. G. Menéndez, J. Räisänen, A. Rinke, A. Sarr, and P. Whetton. 2007. Regional Climate Projections. <u>In:</u> Climate Change 2007: The Physical Science Basis. Contribution of Working Group I to the Fourth Assessment Report of the Intergovernmental Panel on Climate Change. S. Solomon, D. Qin, M. Manning, Z. Chen, M. Marquis, K. B. Averyt, M. Tignor, and H. L. Miller, Editors. Cambridge University Press, Cambridge, United Kingdom and New York, New York, USA.
- Cleland, E. E., I. Chuine, A. Menzel, H. A. Mooney, and M. D. Schwartz. 2007. Shifting Plant Phenology in Response to Global Change. Trends in Ecology and Evolution 22(7):357-365.
- Cole, K. L., K. Ironside, J. Eischeid, G. Garfin, P. B. Duffy, and C. Toney. 2011. Past and Ongoing Shifts in Joshua Tree Distribution Support Future Modeled Range Contraction. Ecological Applications 21(1):137-149.
- Dettinger, M. D., D. R. Cayan, M. K. Meyer, and A. E. Jeton. 2004. Simulated Hydrologic Responses to Climate Variations and Change in the Merced, Carson, and American River Basins, Sierra Nevada, California, 1900-2099. Climatic Change 62:283–317.
- Diffenbaugh, N. S., F. Giorgi, and J. S. Pal. 2008. Climate Change Hotspots in the United States. Geophysical Research Letters 35:L16709, doi:10.1029/2008GL035075.
- Esser, G. 1992. Implications of Climate Change for Production and Decomposition in Grasslands and Coniferous Forests. Ecological Applications 2(1):47-54. Internet website. http://www.jstor.org/stable/1941888. Accessed April 4, 2011.
- Field, C. B., L. D. Mortsch, M. Brklacich, D. L. Forbes, P. Kovacs, J. A. Patz, S. W. Running, and M. J. Scott. 2007. North America. Climate Change: 2007: Impacts, Adaptation and Vulnerability. Contribution of Working Group II to the Fourth Assessment Report of the Intergovernmental Panel on Climate Change, M. L. Parry, O. F. Canziani, J. P. Palutikof, P. J. van der Linden, and C. E. Hanson, Editors. Cambridge University Press, Cambridge, United Kingdom, 617-652.
- Fischer, E. M., S. I. Seneviratne, D. Lüthi, and C. Schär. 2007. Contribution of Land-atmosphere Coupling to Recent European Summer Heat Waves. Geophysical Research Letters 34:L06707, doi:10.1029/2006GL029068.
- Fitter, A. H. and R. S. R. Fitter. 2002. Rapid Changes in Flowering Time in British Plants. Science 296:1689-1691. Internet website: www.science.org. Accessed April 11, 2011.
- Foden, W., G. Mace, J.-C. Vié, A. Angulo, S. Butchart, L. DeVantier, H. Dublin, A. Gutsche, S. Stuart, and E. Turak. 2008. Species Susceptibility to Climate Change Impacts. <u>In:</u> J. C.-Vié, C. Hilton-Taylor, and S. N. Stuart, Editors. The 2008 Review of the IUCN Red List of Threatened Species. IUCN, Gland, Switzerland.

Fried, J. S., J. K. Gilless, W. J. Riley, T. J. Moody, C. S. de Blas, K. Hayhoe, M. Moritz, S. Stephens, and M. Torn. 2008. Predicting the Effect of Climate Change on Wildfire Behavior and Initial Attack Success. Climatic Change 87(Supplement 1):S251-S264.

- Giorgi, F., L. O. Mearns, C. Shields, and L. McDaniel. 1998. Regional Nested Model Simulations of Present Day and 2 X CO₂ Climate over the Central Great Plains of the U.S. Climatic Change 40:457-93.
- Goodrich, G. B. and A. W. Ellis. 2008. Climatic Controls and Hydrologic Impacts of a Recent Extreme Seasonal Precipitation Reversal in Arizona. Journal of Applied Meteorology and Climatology 47(2):498-508.
- Grimm, N., A. Chacon, C. Dahm, S. Hostetler, O. Lind, P. Starkweather, and W. Wurtsbaugh. 1997. Sensitivity of Aquatic Ecosystems to Climatic and Anthropogenic Changes: The Basin and Range, American Southwest and Mexico. Hydrological Process 11:1023-1041.
- Harrill, J. R. and D. E. Prudic. 1998. Aquifer Systems in the Great Basin Region of Nevada, Utah and Adjacent States Summary Report. USGS Professional Paper 1409-A, Denver Colorado, 66 pp.
- Hatfield, J. L., K. J. Boote, B. A. Kimball, D. W. Wolfe, D. R. Ort, R. C. Izaurralde, A. M. Thomson, J. A. Morgan, H. W. Polley, P. A. Fay, T. L. Mader, and G. L. Hahn. 2008. The Effects of Climate Change on Agriculture, Land Resources, Water Resources, and Biodiversity. Report by the U.S. Climate Change Science Program and the Subcommittee on Global Change Research. Washington, D.C., USA. 362 pp.
- Hayhoe, K., D. Cayan, C. B. Field, P. C. Frumhoff, E. P. Maurer, N. L. Miller, S. C. Moser, S. H. Schneider, K. N. Cahill,
 E. E. Cleland, L. Dale, R. Drapek, R. M. Hanemann, L. S. Kalkstein, J. Lenihan, C. K. Lunch, R. P. Neilson,
 S. C. Sheridan, and J. H. Verville. 2004. Emissions Pathways, Climate Change, and Impacts on California.
 Proceedings of the National Academy of Sciences 101(34):12422-12427.
- Herweijer, C., R. Seager, E. R. Cook, and J. Emile-Geay. 2007. North American Droughts of the Last Millennium from a Gridded Network of Tree-Ring Data. Journal of Climate 20:1353-1376.
- Hinds, W. 1999. C. Aerosol Technology: Properties, Behavior, and Measurements of Airborne Particles. 2nd Edition. John Wiley and Sons, Inc. New York, New York.
- IMPROVE. 2010. Speciated IMPROVE Data. Downloaded from Internet website: http://views.cira.colostate.edu/web/. Accessed May 6, 2010.
- Intergovernmental Panel on Climate Change (IPCC). 2007. Summary for Policymakers. In: Climate Change 2007: The Physical Science Basis. Contribution of Working Group I to the Fourth Assessment Report of the Intergovernmental Panel on Climate Change. S. Solomon, D. Qin, M. Manning, Z. Chen, M. Marquis, K. B. Averyt, M. Tignor, and H. L. Miller, Editors. Cambridge University Press, Cambridge, United Kingdom and New York, New York, USA. Internet website: http://www.ipcc.ch/pdf/assessment-report/ar4/syr/ar4_syr_spm.pdf. Accessed December 1, 2009.
- Jin, J., N. L. Miller, S. Sorooshian, and X. Gao. 2006. Relationship between Atmospheric Circulation and Snowpack in the Western USA. Hydrological Processes 20:753-767.
- Knowles, N., M. D. Dettinger, and D. R. Cayan. 2006. Trends in Snowfall Versus Rainfall in the Western United States. Journal of Climate 19(18):4545-4559.
- Krawchuk, M. A., M. A. Moritz, M.-A. Parisien, J. Van Dorn, and K. Hayhoe. 2009. Global Pyrogeography: The Current and Future Distribution of Wildfire. PLoS ONE 4(4)e5102. doi:10.371/journal.pone.0005102.

Lenihan, J. M., D. Bachelet, R. P. Neilson, and R. Drapek. 2008. Response of Vegetation Distribution, Ecosystem Productivity, and Fire to Climate Change Scenarios for California. Climatic Change 87(Supplement 1):S215-S230.

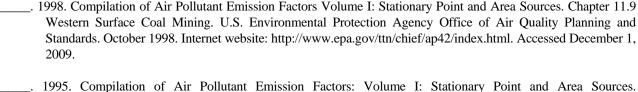
- Loarie, S. R., B. E. Carter, K. Hayhoe, S. McMahon, R. Moe, C. A. Knight, and D. D. Ackerley. 2008. Climate Change and the Future of California's Endemic Flora. PLoS ONE 3(6):e2502.
- Long, S. P. 1991. Modification of the Response of Photosynthetic Productivity to Rising Temperature by Atmospheric CO₂ Concentrations: Has its Importance been Underestimated? Plant, Cell and Environment 14:(8)729-739.
- Long, S. P. and P. R. Hutchin. 1991. Primary Production in Grasslands and Coniferous Forests with Climate Change: An Overview. Ecological Applications 1(2):139-156. Internet website: http://www.jstor.org/stable/1941807. Accessed April 11, 2011.
- Mahlman, J. D. 1997. Uncertainties in Projections of Human-Caused Climate Warming. Science 278(5342):1416-1417.
- Malm, W. C. 1999. Introduction to Visibility. Cooperative Institute for Research in the Atmosphere (CIRA) National Park Service Visibility Program. Internet website: http://www.epa.gov/visibility/pdfs/introvis.pdf. Accessed May 1999.
- Maurer, E. P. 2007. Uncertainty in Hydrologic Impacts of Climate Change in the Sierra Nevada, California, under Two Emissions Scenarios. Climatic Change 82:309-325.
- McCabe, G. J. and D. M. Wolock. 1999. General-Circulation-Model Simulations of Future Snowpack in the Western United States. Journal of the American Water Resources Association 35(6):1473-1484.
- McCarty, J. P. 2001. Ecological Consequences of Recent Climate Change. Conservation Biology 15(2):320-331. Internet website: http://www.jstor.org/stable/2641830. Accessed April 11, 2011.
- Mensing, S., J. Smith, K. B. Norman, and M. Allan. 2008 Extended Drought in the Great Basin of Western North America in the Last Two Millennia Reconstructed from Pollen Records. Quaternary International 188:79-89.
- Meyer, J., M. Sale, P. Mulholland, and N. Poff. 1999. Impacts of Climate Change on Aquatic Ecosystem Functioning and Health. Journal of the American Water Resources Association 35(6):1373-1386.
- Miller, W. P. and T. C. Piechota. 2008. Regional Analysis of Trend and Step Changes Observed in Hydroclimatic Variables around the Colorado River Basin. Journal of Hydrometeorology 9:1020-1034.
- Miller, N. L., K. E., Bashford, and E. Strem. 2003. Potential Impacts of Climate Change on California Hydrology. Journal of the American Water Resources Association 39(4):771-784.
- Morison, J. I. L. and D. W. Lawlor. 1999. Interactions between Increasing CO₂ Concentration and Temperature on Plant Growth. Plant, Cell and Environment 22:659-682.
- Nearing, M. A., F. F. Pruski, and M. R. O'Neal. 2004. Expected Climate Change Impacts on Soil Erosion Rates: A Review. Journal of Soil and Water Conservation 59(1):43-50.
- Neilson, R. P. 1993. Transient Ecotone Response to Climatic Change: Some Conceptual and Modelling Approaches. Ecological Applications 3(3):385-395. Internet website: http://www.jstor.org/stable/1947907. Accessed April 11, 2011.

Neilson, R. P. and D. Marks. 1994. A Global Perspective of Regional Vegetation and Hydrologic Sensitivities from Climatic Change. Journal of Vegetation Science 5(5):715-730. Internet website: http://www.jstro.org/stable/3235855. Accessed April 11, 2011.

- Nevada Natural Heritage Program. 2011. Climate Change Vulnerability Index (Release 2.01). Select Results for Wildlife Action Plan Conservation Priority Species. Request Prepared March 11, 2011.
- Ni, F., T. Cavazos, M. K. Hughes, A. C. Comrie, and G. Funkhouser. 2002. Cool-Season Precipitation in the Southwestern USA since AD 1000: Comparison of Linear and Nonlinear Techniques for Reconstruction. International Journal of Climatology 22:1645-1662.
- Papendick, R. I. 2004. Farming with the Wind II: Wind Erosion and Air Quality Control on the Columbia Plateau and Columbia Basin. College of Agricultural, Human, and Natural Resource Sciences Special Report XB1042 by the Columbia Plateau PM₁₀ Project. Washington State University. University Publishing, Washington State University, Pullman. February 2004.
- Parmesan, C. and G. Yohe. 2003. A Globally Coherent Fingerprint of Climate Change Impacts across Natural Systems. Nature 421:37-42.
- Patterson, D. T. and E. P. Flint. 1990. Implications of Increasing Carbon Dioxide and Climate Change for Plant Communities and Competition in Natural and Managed Ecosystems. Pages 83-110 <u>In:</u> B. A. Kimball, N. J. Rosenberg, L. H. Allen, Jr., G. H. Heichel, C. W. Stuber, D. E. Kissel, and S. Ernst, Editors. Impact of Carbon Dioxide, Trace Gases, and Climate Change on Global Agriculture. American Society of Agronomy Special Publication Number 53. American Society of Agronomy, Crop Science Society of America, and the Soil Science Society of America.
- Pierce, D. W., T. P. Barnett, H. G. Hidalgo, T. Das, C. Bonfils, B. D. Santer, G. Bala, M. D. Dettinger, D. R. Cayan, A. Mirin, A. W. Wood, and T. Nozawa. 2008. Attribution of Declining Western U.S. Snowpack to Human Effects. Journal of Climate 21:6425-6444.
- Redmond, K. 2009. Climate and Climate Change in Eastern Nevada: An Overview. Report prepared for Southern Nevada Water Authority. 2009.
- Regonda, S. K., B. Rajagopalan, M. Clark, and J. Pitlick. 2005. Seasonal Cycle Shifts in Hydroclimatology over the Western United States. Journal of Climate 18:372-384.
- Rehfeldt, G. E., N. L. Crookston, M. V. Warwell, and J. S. Evans. 2006. Empirical Analyses of Plant-climate Relationships for the Western United States. International Journal of Plant Sciences 167(6):1123-1150. Internet website: http://www.jstor.org/stable/10.1086/507711. Accessed April 11, 2011.
- Root T. L., J. T. Price, K. R. Hall, S. H. Schneider, C. Rosenzweig, and J. A. Pounds. 2003. Fingerprints of Global Warming on Wild Animals and Plants. Nature 421:57-60.
- Ryan, M. G., S. R. Archer, R. A. Birdsey, C. N. Dahm, L. S. Heath, J. A. Hicke, D. Y. Hollinger, T. E. Huxman, G. S. Okin, R. Oren, J. T. Randerson, and W. H. Schlesinger. 2008. Land Resources: Forests and Lands. <u>In:</u> The Effects of Climate Change on Agriculture, Land Resources, Water Resources, and Biodiversity in the United States. A Report by the U.S. Climate Change Science Program and the Sub-committee on Global Change Research. Washington, D.C., USA.

Sala, O. E., F. Stuart Chapin, III, J. J. Armesto, E. Berlow, J. Bloomfield, R. Dirzo, E. Huber-Sanwald, L. F. Huenneke, R. B. Jackson, A. Kinzig, R. Leemans, D. M. Lodge, H. A. Mooney, M. Oesterheld, N. L. Poff, M. T. Sykes, B. H. Walker, M. Walker, and D. H. Wall. 2000. Global Biodiversity Scenarios for the Year 2100. Science 287:1770–1774.

- Schwinning, S., J. Belnap, D. R. Bowling, and J. R. Ehleringer. 2008. Sensitivity of the Colorado Plateau to Change: Climate, Ecosystems, and Society. Internet website: http://www.ecologyandsociety.org/vol13/iss2/art28/. Accessed December 1, 2009.
- Seager, R., M. Ting, I. Held, Y. Kushnir, J. Lu, G. Vecchi, Huei-Ping Huang, N. Harnik, A. Leetmaa, Ngar-Cheung Lau, C. Li, J. Velez, and N. Naik. 2007. Model Projections of an Imminent Transition to a More Arid Climate in Southwestern North America. Science 316:1181-1184. Internet website: www.sciencemag.org. Accessed February 17, 2009.
- Sheppard, P. R., A. C. Comrie, G. D. Packin, K. Angersbach, and M. K. Hughes. 2002. The Climate of the U.S. Southwest. Climate Research 21:219-238.
- South Coast Air Quality Management District. 2010. Off-road and On-Road Mobile Source Emission Factors. Internet website: http://www.aqmd.gov/ceqa/hdbk.html. Accessed September 22, 2010.
- Southern Nevada Water Authority (SNWA). 2011. Southern Nevada Water Authority Clark, Lincoln, and White Pine Counties Groundwater Development Project. Conceptual Plan of Development. Prepared for the U.S. Bureau of Land Management, Nevada State Office. April 2011.
- Stewart, I. T., D. R. Cayan, and M. D. Dettinger. 2004. Changes in Snowmelt Runoff Timing in Western North America under a "Business as Usual" Climate Change Scenario. Climatic Change 62:217–232.
- Swetnam, T. W. and J. L. Betancourt. 1998. Mesoscale Disturbance and Ecological Response to Decadal Climatic Variability in the American Southwest. Journal of Climate 11:3128-3147.
- Sykes, M. T. 2009. Climate Change Impacts: Vegetation. <u>In:</u> Encyclopedia of Life Sciences (ELS). John Wiley & Sons, Ltd. Chichester. DOI: 10.1002/9780470015902.a0021227.
- U.S. Department of Energy (USDOE). 2000. Clean Air Act General Conformity Requirements and the National Environmental Policy Act Process. U.S. Department of Energy Office of NEPA Policy and Assistance. April 2000.
- U.S. Environmental Protection Agency (USEPA). 2008a. AirData Reports. Downloaded from Internet website: http://www.epa.gov/air/data/reports.html. Accessed May 6, 2010.
- _____. 2008b. Climate Change Science: State of Knowledge. Internet website: http://www.epa.gov/climatechange/science/stateofknowledge.html. Accessed December 1, 2009.
- _____. 2007. Treatment of Data Influenced by Exceptional Events. Final Rule Published in the Federal Register Volume 72, No. 55 p. 13560. March 2007.
- _____. 2006. Compilation of Air Pollutant Emission Factors. Volume I: Stationary Point and Area Sources. Chapter 13.2.5 Industrial Wind Erosion. U.S. Environmental Protection Agency Office of Air Quality Planning and Standards. November 2006. Internet website: http://www.epa.gov/ttn/chief/ap42/index.html. Accessed December 1, 2009.



- Chapter 13.2.3. Heavy Construction Operations. U.S. Environmental Protection Agency Office of Air Quality Planning and Standards. January 1995. Internet website: http://www.epa.gov/ttn/chief/ap42/index.html. Accessed December 1, 2009.
- U.S. Global Change Research Program (USGCRP). 2009. Global Climate Change Impacts in the United States. T. R. Karl, J. M. Melillo, and T. C. Peterson, Editors. Cambridge University Press, 2009.
- Utah Department of Environmental Quality (UDEQ). 2002. Utah State Implementation Plan Section IX, Part A: Fine Particulate Matter (PM₁₀). Adopted by the Air Quality Board. July 3, 2002.
- Walther, G. R, E. Post, P. Convey, A. Menzel, C. Parmesan, T. J. C. Beebee, J. M. Fromentin, O. Hoegh-Guldberg, and F. Bairlein. 2002. Ecological Responses to Recent Climate Change. Nature 416:389–395.
- Welch, A. H., D. J. Bright, and L. A. Knochenmus, Editors. 2007. Water Resources of the Basin and Range Carbonate-Rock Aquifer System, White Pine County, Nevada, and the Adjacent Areas in Nevada and Utah: U.S. Geological Survey Scientific Investigations Report 2007-5261. 96 pp.
- Weltzin, J. F. and G. R. McPherson. 1994. Potential Effects of Climate Change on Lower Treelines in the Southwestern United States. Pages 180-193 In: L. H. DeBano, P. H. Ffolliott, A. Ortega-Rubio, G. J. Gottfried, R. H. Hamre, and C. B. Edminster, Technical Coordinators. Biodiversity and Management of the Madrean Archipelago: The Sky Islands of Southwestern United States and Northwestern Mexico. September 19-23, 1994. Tucson, Arizona. General Technical Report RM-GTR-264. Fort Collins, Colorado. U.S. Department of Agriculture, Forest Service, Rocky Mountain Forest and Range Experiment Station.
- Westerling, A. L. and B. P. Bryant. 2008. Climate Change and Wildfire in California. Climatic Change 87(Supplement 1):S231-S249.
- Westerling, A. L., H. G. Hidalgo, D. R. Cayan, and T. W. Swetnam. 2006. Warming and Earlier Spring Increase Western U.S. Forest Wildfire Activity. Science 313:940-943.
- Wise, E. K. 2009. Climate-based Sensitivity of Air Quality to Climate Change Scenarios for the Southwestern United States. International Journal of Climatology 29:87-97.
- Western Regional Air Partnership (WRAP). 2006. Background Documentation for Revisions to Fine Fraction Ratios Used for AP-42 Fugitive Dust Emission Factors. Prepared by Midwest Research Institute for the Western Governors' Associate Western Regional Air Partnership. November 1, 2006. Obtained from South Coast Air Quality Management District. Internet website: http://www.aqmd.gov/ceqa/hdbk.html. Accessed September 22, 2010.
- Young, B., E. Byers, K. Gravuer, K. Hall, G. Hammerson, A. Redder, K. Szabo, and J. Newmark. 2009. Using the NatureServe Climate Change Vulnerability Index: A Nevada Case Study. NatureServe, Arlington, Virginia. 5 pp.

3.2 Geologic Resources

- Alles, D., Editor. 2006. Trilobites. Western Washington University. Updated May 25, 2009.
- Anderson, R. E., Compiler. 1999. Fault Number 1125, West Dry Lake Fault, in Quaternary Fault and Fold Database of the United States: U.S. Geological Survey website: Internet website: http://earthquakes.usgs.gov/regional/qfaults. Accessed August 26, 2009.
- Bell, J. W. 2003. Las Vegas Valley: Land Subsidence and Fissuring Due to Ground-water Withdrawal. Nevada Bureau of Mines and Geology, Bulletin 95. 84 pp. Internet website: http://geochange.er.usgs.gov/sw/impacts/hydrology/vegas_gw/. Accessed July 28, 2009.
- _____. 1981. Subsidence in the Las Vegas Valley. Nevada Bureau of Mines and Geology. Bulletin 95. Mackay School of Mines. University of Nevada. 84 pp.
- Bell, C. J. and J. I. Mead. 1998. Late Pleistocene Microtine Rodents from Snake Creek Burial Cave, White Pine County, Nevada. Great Basin Naturalist 58(1):82-86. January 1998.
- Bell, J. W., F. Amelung, A. R. Ramelli, and G. Blewitt. 2002. Land Subsidence in Las Vegas, Nevada, 1935-2000: New Geodetic Data Show Evolution, Revised Spatial Patterns, and Reduced Rates. Environmental & Engineering Geoscience VIII(3):155-174. August 2002.
- Black, B. D., M. D. Redsteer, M. Hisa, and S. Hecker, Compilers. 2005. Fault Number 2428. Snake Valley Faults, in Quaternary Fault and Fold Database of the United States: U.S. Geological Survey. Internet website: http://earthquakes.usgs.gov/regional/qfaults. Accessed February 23, 2010.
- Bureau of Land Management (BLM). 2008. Ely District Record of Decision and Approved Resource Management Plan. Internet website: http://www.blm.gov/nv/st/fo/ely_field_office/blm_programs/planning/approved_plan_and.html. Accessed September 28, 2010.
- _____. 2007. Instruction Memorandum 2008-009: Potential Fossil Yield Classification (PFYS) System for Paleontological Resources on Public Lands. Washington, D.C. October 15, 2007.
- _____. 1998. Record of Decision for the Approved Las Vegas Resource Management Plan and Final Environmental Impact Statement. October 1998.
- Davies, W. E., J. H. Simpson, G. C. Ohlmacher, W. S. Kirk, and E. G. Newton. 1984. Digital Engineering Aspects of Karst Map: A GIS Version. U.S. Geological Survey National Atlas of the United States of America, Scale 1:7,500,000, by B. D. Tobin and D. J. Weary. Internet website: http://pubs.usgs.gov/of/2004/1352/. Accessed April 5, 2011. Open-File Report 2004-1352.
- Eaton, G. P. 1979. Regional Geophysics, Cenozoic Tectonics, and Geologic Resources of the Basin and Range Province and Adjoining Regions. <u>In</u>: G. W. Newman and H. D. Goode, Editors: Basin and Range Symposium and Great Basin Field Conference, Rocky Mountain Association of Geologists, Denver, Colorado p. 11-40.
- Elliott, P. E., D. A. Beck, and D. E. Prudic. 2006. Characterization of Surface-Water Resources in the Great Basin National Park Area and their Susceptibility to Groundwater Withdrawals in Adjacent Valleys, White Pine County, Nevada. U.S. Geological Survey Scientific Investigations Report 2006-5099. 156 pp.
- Haynes, M. 2009. InSAR Basics. NPA Fugro, Ltd. Originally Published in the November 1999 Edition of Mapping Awareness. Internet website: http://www.npagroup.com/insar/whatisinsar/insar.htm#subsidence. Accessed October 28, 2009.

- Holzer, T. L. 1976. Ground Failure in Areas of Subsidence Due to Groundwater Decline in the United States. Publication No. 121 of the International Association of Hydrological Sciences. Proceedings of the Anaheim Symposium. Pages 423-433. December 1976.
- Holzer, T. L. and D. L. Galloway. 2005. Impacts of Land Subsidence Caused by Withdrawal of Underground Fluids in the United States. <u>In:</u> J. Ehlen, W. C. Haneberg, and R. A. Larson, Editors. Humans as Geologic Agents: Boulder, Colorado. Geological Society of America. Reviews in Engineering Geology 16:87-99.
- Hose, R. K., M. C. Blake, and R. M. Smith. 1976. Geology and Mineral Resources of White Pine County, Nevada. Prepared Cooperatively by the United States Geological Survey. Part I Geology. Part II Mineral Resources. Nevada Bureau of Mines and Geology Bulletin 85, 105 pp. Mackay School of Mines, Reno.
- Lofgren, B. E. and R. L. Klausing. 1969. Land Subsidence Due to Ground-Water Withdrawal Tulare-Wasco Area California. U.S. Geological Survey Professional Paper 437-B, 103 pp.
- Machette, M., K. Haller, R. Dart, and S. Rhea. 2004. Summary of the Late Quaternary Tectonics of the Basin and Range Province in Nevada, Eastern California, and Utah (Derived from U.S. Geological Survey Database on Quaternary Faults and Folds in the United States). Internet website: http://earthquake.usgs.gov/regional/imw/imw_bnr_faults/. Accessed July 17, 2009.
- Malmberg, G. T. 1964. Land Subsidence in Las Vegas Valley, Nevada, 1935-63: State of Nevada Department of Conservation and Natural Resources Ground-Water Resources Information Series Report No. 5. 22 pp.
- McDonough, P. W., Editor. 1995. Seismic Design Guide for Natural Gas Distributors. American Society of Civil Engineers Technical Council on Lifeline Earthquake Engineering. Monograph No. 9. August 1995. 98 pp.
- Mead, J. I. and C. J. Bell. 1994. Late Pleistocene and Holocene Herpetofaunas of the Great Basin and Colorado Plateau. Pages 225-275 In: K. Harper, L. St. Clair, K. Thorne, and W. Hess, Editors. Natural History of the Colorado Plateau and Great Basin. University Press of Colorado, Niwot, Colorado.
- Mindling, A. L. 1974. Potential Stability Problems Relating to Groundwater Conditions and Land Subsidence in the Vicinity of Thomas A. Campbell Reservoir and Pumping Station in Las Vegas, Nevada: University of Nevada Desert Research Institute Project Report 32, 31 pp.
- National Atlas. 2008. Geologic Map Layers. Internet website: http://nationalatlas.gov/maplayers.html. Accessed July 20, 2009.
- National Park Service (NPS). 2009. NR/GIS Medatadata. Natural Resource Inventory & Monitoring Program (NRIM): Official Inventory Record. Internet website: http://science.nature.nps.gov/nrdata/datastore.cfm?ID=44849.
- Nevada Bureau of Mines and Geology (NBMG). 2010. Subsidence. Internet website: http://www.nbmg.unr.edu/ Geohazards/Subsidence.html. Accessed September 29, 2010.
- Nevada Earthquake Safety Council. 1998. Guidelines for Evaluating Potential Surface Fault Rupture/Land Subsidence Hazards in Nevada. Internet website: http://www.nbmg.unr.edu/nesc/guidelines.htm. Accessed July 17, 2009.
- Nevada Seismological Laboratory. 2006. How Does Nevada Rank? Internet website: http://www.seismo.unr.edu/feature/2006/NVrank.html. Accessed July 17, 2009.

O'Rourke, M. J. and X. Liu. 1999. Response of Buried Pipelines Subject to Earthquake Effects. Monograph Series Number 3; Multi-disciplinary Center for Earthquake Engineering Research, University of Buffalo, New York, 247 pp.

- Palmer, A. R. 1998. Terminal Early Cambrian Extinction of the Olenellina: Documentation from the Pioche Formation, Nevada. Journal of Paleontology 72(4):650-672.
- Pelmulder, S. D. 1995. Seismic Hazards: in Seismic Design Guide for Natural Gas Distributors; P. McDonough, Editor. American Society of Civil Engineers Technical Council on Lifeline Earthquake Engineering, Monograph No. 9. August 1995.
- Poland, J. F. Editor, 1984. Guidebook to Studies of Land Subsidence due to Groundwater Withdrawal. Prepared for the International Hydrological Program Working Group 8.4, UNESCO. Pages 37-54.
- Price, J. G. 2004. Geology of Nevada. Preprint from S. B. Castor, K. G. Papke, and R. O. Meeuwig, Editors. 2004. Betting on Industrial Minerals, Proceedings of the 39th Forum on the Geology of Industrial Minerals, May 19–21, 2003, Sparks, Nevada: Nevada Bureau of Mines and Geology Special Publication 33. 10 pp.
- Prudic, D. E. and P. A. Glancy. 2009. Geochemical Investigation of Source Water to Cave Springs, Great Basin National Park, White Pine County, Nevada: U.S. Geological Survey Scientific Investigations Report 2009-5073. 28 pp.
- Radbruch-Hall, D. H., R. B. Colton, W. E. Davies, I. Luccitta, B. A. Skipp, and D. J. Barnes. 1982. Landslide Overview Map of the Conterminous United States. U.S. Geological Survey Professional Paper 1183. 25 pp.
- Reynolds, R. E. and E. H. Lindsay. 1999. Late Tertiary Basins and Vertebrate Faunas along the Nevada-Utah Border:

 <u>In:</u> D. D. Gillete, Editor. Vertebrate Paleontology in Utah. Utah Geological Survey Miscellaneous Publications 99-1:469-478.
- Sawyer, T. L. and M. H. Redsteer, Compilers. 2000. Fault Number 1265, Southern Spring Valley Fault Zone: <u>In:</u> Quaternary Fault and Fold Database of the United States: U.S. Geological Survey. http://earthquakes. Internet website: usgs.gov/regional/qfaults. Accessed August 26, 2009.
- Schmidt, D. L., W. R. Page, and J. B. Workman. 1996. Preliminary Geologic Map of the Moapa West Quadrangle, Clark County, Nevada. U.S. Geological Survey Open-File Report 96-521.
- Scott, E. 2008. Paleontology Literature and Records Review, Southern Nevada Water Authority Groundwater Development Project, Clark, Lincoln, and White Pine Counties, Nevada. 9 pp + maps.
- ______. 2003. Paleontology Literature and Records Review: Moapa Pipeline, Clark County, Nevada. Prepared for Southern Nevada Water Authority, Las Vegas, Nevada. Prepared by San Bernardino County Museum, Redlands, California.
- Sheppard, R. A. 1996. Occurrences of Erionite in Sedimentary Rocks of the Western United States. U.S. Geological Survey Open-File Report 96-018.
- Sneed, M. and D. L. Galloway. 2000. Aquifer-system Compaction and Land Subsidence: Measurements, Analyses, and Simulations – The Holly Site, Edwards Air Force Base, Antelope Valley, California. U.S. Geological Survey Water Resources Investigations Report 00-4015. 65 pp.
- Stewart, J. H. and J. E. Carlson. 1978. Geologic Map of Nevada. United States Geological Survey (USGS). Scale 1:500,000.

- Swadley, W. C. 1995. Maps Showing Modern Fissures and Quaternary Faults in the Dry Lake Valley Area, Lincoln County, Nevada. U.S. Geological Survey Miscellaneous Investigations Series Map I-2501, Scale 1:50,000.
- Sweetkind, D. S. 2009. Personal Communication with B. Berg, AECOM. Erionite Volcanic Tuffs. November 19, 2009.
- Tschanz, C. M. and E. H. Pampeyan. 1970. Geology and Mineral Deposits of Lincoln County, Nevada. Nevada Bureau of Mines and Geology Bulletin 73. Mackay School of Mines, University of Nevada, Reno. 188 pp.
- U.S. Geological Survey (USGS). 2010. Earthquake Hazards Program, Revision III, January 2010 Update, Western U.S. Peak Ground Acceleration, 2 Percent Probability of Exceedance in 50 Years. Internet website: http://earthquake.usgs.gov/hazards/products/conterminous/2008/update_201001/maps/. Accessed October 1, 2010.
- _____. 2004. Landslide Types and Processes. USGS Fact Sheet 2004-3072. Internet website: http://pubs.usgs.gov/fs/2004/3072/pdf/fs2004-3072.pdf. Site Reviewed on August 26, 2009.
- U.S. Geological Survey (USGS) and Nevada Bureau of Mines and Geology (NBMG). 2006. Quaternary Fault and Fold Database of the United States. http://earthquake.usgs.gov/regional/qfaults/. Accessed August 26, 2009.
- Wald, D. J., V. Quitoriano, T. H. Heaton, and H. Kanamori. 1999. Relationships between Peak Ground Acceleration, Peak Ground Velocity, and Modified Mercalli Intensity in California. Earthquake Spectra 15(3). August 1999.
- Whitebread, D. H. 1969. Geologic Map of the Wheeler Peak and Garrison Quadrangles, Nevada and Utah. U.S. Geological Survey Miscellaneous Investigations Series Map I-578, Scale 1: 48,000.
- Wills, C. 2001. Liquefaction in the California Desert–An Unexpected Geologic Hazard. <u>In:</u> M. N. Machette, M. L. Johnson, and J. L. Slate, Editors. Quaternary and Late Pleistocene Geology of the Death Valley Region: Recent Observations on Tectonics, Stratigraphy, and Lake Cycles; Guidebook for the 2001 Pacific Cell Friends of the Pleistocene Field Trip, February 17, 2001, U.S. Geological Survey Open-File Report 01-51, pp. 225-232.

3.3 Water Resources

- Baker, G. 2009. Additional Information for Cave Species in Great Basin National Park for ADEIS. Memorandum from Gretchen Baker, 12-2009. Great Basin National Park, Nevada.
- Belcher, W. R., P. W. Elliott, and A. L. Geldon. 2001. Hydraulic-Property Estimates for Use with a Transient Ground-water Flow Model of the Death Valley Regional Ground-water Flow System, Nevada and California. U.S. Geological Survey Water-Resources Investigations Report 01-4210.
- BIO-WEST. 2008. Ecological Evaluation of Selected Springs within Spring Valley and Southern Snake Valley, Nevada and Utah. 2008 Report, PR 1195-1. Submitted to Southern Nevada Water Authority by: B. Albrecht, E. de la Hoz, E. Oborny, J. Webster, M. Romigh, R. Rogers, and R. Kegerries. June 2009.
- 2007. Ecological Evaluation of Selected Aquatic Ecosystems in the Biological Resources Study Area for the Southern Nevada Water Authority's Proposed Clark, Lincoln, and White Pine Counties Groundwater Development Project. Final Report: Volumes 1 and 2. PR 987-1. Submitted to Southern Nevada Water Authority by M. Golden, E. Oborny, B. Albrecht, N. Norman, J. Webster, S. Ripple, M. Robertson, and S. Herstein. March 2007.
- Bolke, E. L. and C. T. Sumison. 1978. Hydrologic Reconnaissance of the Fish Springs Flat Area, Tooele, Juab, and Millard Counties, Utah. Prepared by the United States Geological Survey in Cooperation with the Utah Department of Natural Resources. Utah Department of Natural Resources Technical Publication 64.
- Bridgemon, R. R, 1967. Baker Creek Cave System, White Pine County., Nevada. Final Report of Grotto Project. The Arizona Caver 4(1):2-10.
- Bunch, T. I. and J. R. Harrill. 1984. Compilation of Selected Hydrologic Data from the MX Missile-Siting Investigation, East-central Nevada and Western Utah. U.S. Geological Survey Open-File Report 84-702.
- Burbey, T. J. 1997. Hydrology and Potential for Ground-water Development, Carbonate-rock Aquifers in Southern Nevada and Southeastern California. U.S. Geological Survey, Water-Resources Investigations Report 95-4168. 65 pp.
- Bureau of Land Management (BLM). 2010. Preliminary Environmental Assessment, Shoshone Well No. 2. Bureau of Land Management, Ely District Office, Schell Field Office, February 10, 2010.
- __. 2007. Ely Proposed Resource Management Plan/Final Environmental Impact Statement. Bureau of Land Management, Ely Field Office. November 2007.
- Durbin, T. and K. Loy. 2010. Development of a Groundwater Model, Snake Valley Region, Eastern Nevada and Western Utah Regional Groundwater Flow Model Provisional Version 1.0.West Yost Associates. July 2, 2010
- Caine, J. S., J. P. Evans, and C. B. Forster. 1996. Fault Zone Architecture and Permeability Structure. Geology 24(11):1025-1028.
- Crookshanks, C. 2011. Unpublished Perennial Stream Reach and Game Fish Mapping Information for Spring and Snake Valleys, Provided by C. Crookshanks, Fishery Biologist, Nevada Department of Wildlife, Ely, Nevada to AECOM. Submitted March 2011.
- Eakin, T. E. 1966. A Regional Interbasin Ground-water System in the White River Area, Southeastern Nevada Publication Authorized by the Director, U.S. Geological Survey. Water Resources Research 2(2):251-271.

- _____. 1963. Ground-water Appraisal of Dry Lake and Delamar Valleys, Lincoln County, Nevada: Nevada Department of Conservation and Natural Resources, Groundwater Resources Reconnaissance Series Report 16. 25 pp.
- ______. 1962. Groundwater Appraisal of Cave Valley in Lincoln and White Pine Counties, Nevada. Ground-water Resources-Reconnaissance Series Report 13. Nevada Department of Conservation and Natural Resources.
- Ekren, E. B., R. C. Bucknam, W. J. Carr, G. L. Dixon, and W. D. Quinlivan. 1976. East-trending Structural Lineaments in Central Nevada. U.S. Geological Survey Professional Paper 986. 16 pp.
- Elliott, P. E., D. A. Beck, and D. E. Prudic. 2006. Characterization of Surface-water Resources in the Great Basin National Park Area and their Susceptibility to Ground-water Withdrawals in Adjacent Valleys, White Pine County, Nevada: U.S. Geological Survey Scientific Investigations Report 2006-5099. 156 pp. Internet website: http://pubs. water.usgs.gov/sir2006-5099.
- Federal Emergency Management Agency (FEMA). 2009. Federal Emergency Management Agency (FEMA) Flood Insurance Rate Maps, White Pine, Clark, and Lincoln Counties, Nevada.
- Flint, A. L. and L. E. Flint. 2007. Application of the Basin Characterization Model to Estimate In-place Recharge and Runoff Potential in the Basin and Range Carbonate-rock Aquifer System, White Pine County, Nevada, and Adjacent Areas in Nevada and Utah. U.S. Geological Survey Scientific Investigations Report 2007-5099. 20 pp.
- Halford, K.J. and R.W. Plume. 2011. Potential Effects of Groundwater Pumping on Water Levels, Phreatophytes, and Spring Discharges in Spring and Snake Valleys, White Pine County, Nevada, and adjacent areas in Nevada and Utah. U.S. Geological Survey SIR 2011-5032, 50 pp.
- Halford, K. J. 2010. Letter to P. Woods (BLM) from K. Halford (USGS) regarding preliminary review of the reports: "Development of a Groundwater Model, Snake Valley Region, Eastern Nevada–Western Utah, Provisional Version 1.0" and "Simulation Results Report, Eastern Nevada–Western Utah Regional Groundwater Flow Model, Provisional Version 1.0," by K. Loy and T. Durbin, dated August 21, 2010.
- Harbaugh, A. W., E. R. Banta, M. C. Hill, and M. G. McDonald. 2000. MODFLOW-2000, the U.S. Geological Survey Modular Ground-water Model User Guide to Modularization Concepts and the Ground-water Flow Process. U.S. Geological Survey Open-File Report 2000-92. 121 pp.
- Harrill, J. R. and D. E. Prudic. 1998. Aquifer Systems in the Great Basin Region of Nevada, Utah, and Adjacent States; Summary Report. U.S. Geological Survey Professional Paper 1409-A, pp. A1-A66.
- Harrill, J. R., J. S. Gates, and J. M. Thomas. 1988. Major Ground-water Flow Systems in the Great Basin Region of Nevada, Utah, and Adjacent States. U.S. Geological Survey Hydrologic Investigations Atlas 694-C.
- Healy, R. W., T. C. Winter, J. W. LaBaugh, and O. L. Franke. 2007. Water Budgets: Foundations for Effective Water-Resources and Environmental Management. U.S. Geological Survey Circular 1308. 90 pp.
- Hood, J. W. and E. F. Rush. 1965. Water-Resources Appraisal of the Snake Valley Area, Utah and Nevada. Ground-water Resources-Reconnaissance Series Report 34. Nevada Department of Conservation and Natural Resources.
- Hose, R. K., M. C. Blake, and R. M. Smith. 1976. Geology and Mineral Resources of White Pine County, Nevada. Prepared Cooperatively by the United States Geological Survey. Part I Geology. Part II Mineral Resources. Nevada Bureau of Mines and Geology Bulletin 85, 105 pp. Mackay School of Mines, Reno.

Konikow, L. F. and J. D. Bredehoeft. 1992. Ground-water Models Cannot be Validated. Advances in Water Resources 15:75-83.

- Lange, A. L. 1954. Phreatic Floor Slot in Model Cave, Nevada. Science 120(3131):1099-1100. December 31, 1954.
- Las Vegas Valley Water District (LVVWD). 2001. Water Resources and Ground-water Modeling in the White River and Meadow Valley Flow Systems, Clark, Lincoln, Nye, and White Pine Counties, Nevada.
- Loy, K. and T. Durbin. 2010. Simulation Results Report Eastern Nevada Western Utah Regional Groundwater Flow Provisional Version 1.0. West Yost Associates July 2, 2010.
- Maxey, G. B. and T. E. Eakin. 1949. Ground Water in White River Valley, White Pine, Nye, and Lincoln Counties, Nevada. State of Nevada, Office of the State Engineer, Water Resources Bulletin No. 8.
- Mayer, T. D. and R. D. Congdon. 2007. Evaluating Climate Variability and Pumping Effects in Statistical Analyses. Ground Water 46(2):212-227.
- McDonald, M. G. and A. W. Harbaugh 1988. A Modular Three-Dimensional Finite-Difference Ground-Water Flow Model U.S. Geological Survey, Techniques of Water-Resources Investigations, Book 6, Chapter A1.
- McLean, J. 1965. UAAG Revisits Nevada. Arizona Caver 2(2):18-20.
- National Park Service (NPS). 2007. Bio-Physical Resources within the USGS Designated Groundwater Withdrawal Susceptibility Areas. Great Basin National Park, Nevada.
- Nevada Division of Water Resources (NDWR). 2011. Hydrographic Basin Summaries by Manner of Use from the Water Rights Database. http://water.nv.gov/water%Rights/permitdb/permitdb_disclaimer.cfm. Accessed April 21, 2011.
- 2009. Designated Groundwater Basins of Nevada, Division of Water Resources, Map Scale 1:750,000. September 2009.
- __. 2007. State Engineer Ruling 5726, dated April 16, 2007.
- Nolin, J. O. 1986. A Ground-water-quality Monitoring Program for Nevada. U.S. Geological Survey Open-File Report 78-768. 170 pp.
- Plume, R. W. 1996. Hydrogeologic Framework of the Great Basin Region of Nevada, Utah, and Adjacent States. U.S. Geological Survey Professional Paper 1409-B, pp. B1-B64.
- Plume, R. W. and S. M. Carlton. 1988. Hydrogeology of the Great Basin Region of Nevada, Utah, and Adjacent States. U.S. Geological Survey Hydrologic Atlas 694-A.
- Poeter, E. E. 2010. Memorandum to D. Netcher, BLM from Eileen Poeter, Poeter Engineering, Draft of Initial Comparison of Utah and SNWA models for SNWA Groundwater Development Project DEIS, dated September 3, 2010.
- Poeter, E. E., M. C. Hill, E. R. Banta, S. Mehl, and S. Christensen. 2006. UCODE_2005 and Six Other Computer Coders for Universal Sensitivity Analysis, Calibration, and Uncertainty Evaluation. U.S. Geological Survey Techniques and Methods 6-A11. 299 pp.
- Pohlmann, K. F., D. J. Campana, J. B. Chapman, and S. Earman. 1988. Investigation of the Origin of Springs in the Lake Mead National Recreation Area. Desert Research Institute, Water Resources Center. Publication No. 41161. 94 pp.

Prudic, D. E. 2006. Response to memorandum by Rowley and Dixon regarding U.S. Geological Survey report titled "Characterization of Surface-water Resources in the Great Basin National Park Area and Their Susceptibility to Ground-water Withdrawals in Adjacent Valleys, White Pine County, Nevada". U.S. Geological Survey Open-File Report 2006-1342. 15 pp.

- Prudic, D. E. and P. A. Glancy. 2009. Geochemical Investigation of Source Water to Cave Springs, Great Basin National Park, White Pine County, Nevada: U.S. Geological Survey Scientific Investigations Report 2009–5073. 28 pp.
- Prudic, D. E., J. R. Harrill, and T. J. Burbey. 1995. Conceptual Evaluation of Regional Ground-water Flow in the Carbonate-Rock Province of the Great Basin, Nevada, Utah, and Adjacent States, Regional Aquifer-System Analysis Great Basin, Nevada-Utah: U.S. Geological Survey Professional Paper 1409-A.
- Redmond, K. 2009. Climate and Climate Change in Eastern Nevada: An Overview: Desert Research Institute, Las Vegas, Nevada, 24p.
- Rush, F. E. and S. A. T. Kazmi. 1965. Water Resources Appraisal of Spring Valley, White Pine, and Lincoln Counties, Nevada. Water Resources-Reconnaissance Series Report 33. Nevada Department of Conservation and Natural Resources.
- Schaefer, D. H. and J. R. Harrill. 1995. Simulated Effects of Proposed Ground-water Pumping in 17 Basins of East-central and Southern Nevada: U.S. Geological Survey Water-Resources Investigations Report 95-4173, 71 p.
- Southern Nevada Water Authority (SNWA). 2010a. Addendum to the Groundwater Flow Model for the Central Carbonate-Rock Province: Clark, Lincoln, and White Pine Counties Groundwater Development Project, Draft, August 2010. 48 pp.
- ______. 2010b. Simulation of Groundwater Development Scenarios Using the Transient Numerical Model of Groundwater Flow for the Central Carbonate-Rock Province-Clark, Lincoln, and White Pine Counties Groundwater Development Project. Prepared in Cooperation with the Bureau of Land Management: Southern Nevada Water Authority, Las Vegas, Nevada, Draft, September 2010. 82 pp.
- ______. 2009a. Conceptual Model of Groundwater Flow for the Central Carbonate-Rock Province-Clark, Lincoln, and White Pine Counties Groundwater Development Project. Southern Nevada Water Authority, Las Vegas, Nevada, 416 pp.
- ______. 2009b. Transient Numerical Model of Groundwater Flow for the Central Carbonate-Rock Province-Clark, Lincoln, and White Pine Counties Groundwater Development Project: Prepared in Cooperation with the Bureau of Land Management. Southern Nevada Water Authority, Las Vegas, Nevada. 394 pp.
- _____. 2009c. Spring Valley Hydrologic Monitoring and Mitigation Plan (Hydrographic Area 184).
- _____. 2009d. Hydrologic Monitoring and Mitigation Plan for Delamar, Dry Lake and Cave Valleys December 2009.
- _____. 2008. Baseline Characterization Report for Clark, Lincoln, and White Pine Counties Groundwater Development Project. January 2008.
- _____. 2007. Water Resources Assessment and Hydrogeologic Report for Cave, Dry Lake, and Delamar Valleys, November 2007. Presentation to the Office of the State Engineer.
- . 2006. Water Resources Assessment for Spring Valley, June 2006. Presentation to the Office of the State Engineer.

Stephens, J. C. 1976. Hydrologic Reconnaissance of the Pine Valley Drainage Basin, Millard, Beaver, and Iron Counties, Utah. State of Utah Department of Natural Resources Technical Publication No. 51.

- Summers, P. 2008. Hydrogeologic Analysis of Needle Point Spring, Fillmore Field Office (Revised Final). BLM, National Science & Technology Center. Denver, Colorado.
- Thomas, J. M. and M. D. Dettinger. 1996. Geochemistry and Isotope Hydrology of Representative Aquifers in the Great Basin Region of Nevada, Utah, and Adjacent States: U.S. Geological Survey Professional Paper 1409-C. Pages C1-C100.
- Utah Geological Survey (UGS). 2010. West Desert Ground-water Monitoring Network. Internet website: http://geology.utah.gov/esp/snake valley_project/overview.htm. Accessed November 2010.
- U.S. Department of the Interior (DOI). 2007. Hydraulic Considerations for Pipelines Crossing Stream Channels. Technical Note 423. BLM/ST/ST-07/007+2880. Bureau of Land Management, National Science and Technology Center, Denver, Colorado. 20 pp. Internet website: http://www.blm.gov/nstc/library/techno2.
- U.S. Fish and Wildlife Service (USFWS). 2004. Comprehensive Conservation Plan, Fish Springs National Wildlife Refuge. September 2004.
- U.S. Geological Survey (USGS). 2011. National Hydrograph Dataset (NHD) Geodatabase. Internet website: http://viewer.nationalmap.gov/viewer/nhd.html?p=nhd. Accessed March-April 2011.
- _. 2010. USGS Groundwater Watch. Internet website: http://groundwaterwatch.usgs.gov/. Accessed October 1, 2010.
- _. 2009a. National Water Information System. Internet website: http://waterdata.usgs.gov/nwis. Accessed August 1, 2008.
- _. 2009b. National Hydrograph Dataset (NHD) Geodatabase. Internet website: http://nhdgeo.usgs.gov/viewer.htm. Accessed August 1, 2009.
- . 2007. National Water Information System. Internet website: http://waterdata.usgs.gov/nwis. Accessed December 1, 2007.
- Walker, R. 1972. Investigation of Big Springs, Letter Report from Big Springs Irrigation Company to the Office of Sevier River Commissioner. 9 pp.
- Welch, A. H., D. J. Bright, and L. A. Knochenmus, Editors. 2007. Water Resources of the Basin and Range Carbonate-rock Aquifer System, White Pine County, Nevada, and Adjacent Areas in Nevada and Utah. U.S. Geological Survey Scientific Investigations Report 2007-5261. 96 pp.
- Wilson, J. W. 2007. Water-level Surface Maps of the Carbonate-rock and Basin-fill Aquifers in the Basin and Range Carbonate-rock Aquifer System, White Pine County, Nevada, and Adjacent Areas in Nevada and Utah. U.S. Geological Survey Scientific Investigations Report 2007-5089. 10 pp.
- Winograd, I. J. and W. Thordarson. 1975. Hydrogeologic and Hydrogeochemical Framework, South-central Great Basin, Nevada-California, with Special Reference to the Nevada Test Site. U.S. Geological Survey Professional Paper 712-C. 125 pp.

Page 5 References

3.4 Soils

- Belnap, J., S. Phillips, D. M. Miller, D. Bedford, and A. Flint. 2003. Resistance and Resilience of Biological Soil Crusts to Soil Surface Disturbance in the Mojave Desert (Presentation). In: Arid Southwest Lands Habitat Restoration Conference, March 3-7, 2003, Palm Springs, California.
- Bryant, L. 2010. Personal Communication on Relict Hydric Soils in Snake Valley. Bureau of Land Management. Utah State Office. Salt Lake City, Utah.
- Converse Consultants. 2007. Preliminary Geotechnical Data Report. Southern Nevada Water Authority In-state Water Resources Development - Groundwater Project White Pine, Lincoln, and Clark Counties, Nevada. Prepared for Parsons Water Infrastructure, Las Vegas, Nevada. Converse Project No. 05-33217-01. March 13, 2007.
- Hayes, W. A., Jr. and M. J. Vepraskas. 2000. Morphological Changes in Soils Produced when Hydrology is Altered by Ditching. Soil Science Society of America Journal 64:1893-1904. September-October.
- Sweetkind, D. S. 2009. Personal Communication with B. Berg, AECOM. November 19, 2009.
- U.S. Department of Agriculture, Natural Resources Conservation Service (USDA/NRCS). 2009a. Soil Survey Geographic (SSURGO) Database for Great Basin National Park, Nevada. Internet website: http://soildatamart.nrcs.usda.gov/ Download.aspx?Survey=NV708&UseState=NV. Fort Worth, Texas. Accessed August 11, 2009. 2009b. Soil Survey Geographic (SSURGO) Database for Virgin River Area Nevada and Arizona; Parts of Clark and Lincoln Counties, Nevada, and Mohave County, Arizona. Internet website: http://soildatamart.nrcs.usda.gov/ Download. aspx?Survey=NV608&UseState=NV. Fort Worth, Texas. Accessed September 25, 2009. 2008. Partial Soil Survey Geographic (SSURGO) Database for Beaver County, Utah-Western Part. Internet website:http://soildatamart.nrcs.usda.gov/Download.aspx?Survey=UT626&UseState=UT. Fort Worth, Texas. Accessed April 11, 2008. 2007a National Soil Survey Handbook, Title 430-VI. Internet website: http://www.soils.usda.gov/ technical/handbook. 2007b. Soil Survey Geographic (SSURGO) Database for White Pine County, Nevada, East Part. Internet website: http://soildatamar t.nrcs.usda.gov/Download.aspx?Survey=NV779&UseState=NV. Fort Worth, Texas. Accessed April 24, 2007. 2007c. Soil Survey Geographic (SSURGO) Database for Elko County, Nevada, Southeast Part. Internet website: http://soildatamart.nrcs.usda.gov/Download.aspx?Survey=NV766&UseState=NV. Fort Worth, Texas. Accessed May 1, 2007. 2007d. Soil Survey Geographic (SSURGO) Database for Clark County Area, Nevada. Internet website: http://soildatamart.nrcs.usda.gov/Download.aspx?Survey=NV755&UseState=NV. Fort Worth, Texas. Accessed May 1, 2007. 2007e. Soil Survey Geographic (SSURGO) Database for Lincoln County, Nevada, South Part. Internet website: http://soildatamart.nrcs.usda.gov/Download.aspx?Survey=NV754&UseState=NV. Fort Worth, Texas. Accessed July 11, 2007.

References Page 1

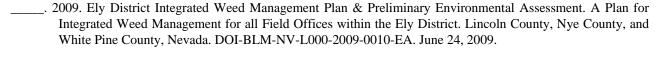
2007f. Soil Survey Geographic (SSURGO) Database for Pahranagat-Penoyer Area, Nevada, Parts of Lincoln and Nye counties. . Internet website: http://soildatamart.nrcs.usda.gov/Download.aspx?Survey=NV611&UseState=

NV. Fort Worth, Texas. Accessed July 11, 2007.

2007g. Soil Survey Geographic (SSURGO) Database for Nye County, Nevada, Northeast Part. Internet website http://soildatamart.nrcs.usda.gov/Download.aspx?Survey=NV783&UseState=NV. Fort Worth, Texas. Accessed July 11, 2007.
. 2007h. (SSURGO) Database for Lincoln County, Nevada, North Part. Internet website: http://soildatamart.usda gov/Download.aspx?Survey=NV784&UseState=NV. Fort Worth, Texas. Accessed August 27, 2007.
. 2007i. Soil Survey Geographic (SSURGO) Database for Western White Pine County Area, Nevada, Parts of White Pine and Eureka Counties. Internet website: http://soildatamart.nrcs.usda.gov/Metadata.aspx/Survey=NV780&UseState=NV. Fort Worth, Texas. Accessed April 24 2007.
2006a. Land Resource Regions and Major Land Resource Areas of the United States, the Caribbean, and the Pacific Basin. United States Department of Agriculture Handbook 296.
2006b. Field Indicators of Hydric Soils in the United States, Version 6.0. G. W. Hurt and L. M. Vasilas Editors. USDA-NRCS, in Cooperation with the National Technical Committee for Hydric Soils.
. 2006c. Digital General Soil Map of U.S., State Soil Geographic Data Set (STATSGO). Internet website http://soildatamart.nrcs.usda.gov/USDGSM.aspx. Fort Worth, Texas. Accessed July 5, 2006.
2006d. Soil Survey Geographic (SSURGO) Database for Meadow Valley Area, Nevada and Utah. Internet website: http://soildatamart.nrcs.usda.gov/Download.aspx?Survey=NV613&UseState=NV. Fort Worth, Texas Accessed December 11, 2006.

3.5 Vegetation Resources

- Abella, S. R. and A. C. Newton. 2009. A Systematic Review of Species Performance and Treatment Effectiveness for Revegetation in the Mojave Desert, USA. Chapter 2 <u>In:</u> Arid Environments and Wind Erosion. A. Fernandez-Bernal and M. A. De La Rosa, Editors. Nova Science Publishers, Inc.
- Agee, J. K. 1993. Fire Ecology of Pacific Northwest Forests. Island Press. Washington, D.C. 493 pp.
- Archuleta, F. and E. Dhruv. 1995. Salvage Techniques for Saguaro Cacti, Barrel Cacti and Ocotillo. Technical Notes. U.S. Department of Agriculture-Natural Resources Conservation Service. Tucson Plant Materials Center, Tucson, Arizona.
- Baldwin, B. G., S. Boyd, B. F. Ertter, R. W. Patterson, T. J. Rosatti, D. H. Wilken, and M. Wetherwax. Editors. 2002. The Jepson Desert Manual: Vascular Plants of Southeastern California. University of California Press. Berkeley and Los Angeles, California.
- Barbour, M. G., J. H. Burk, and W. D. Pitts. 1987. Terrestrial Plant Ecology. The Benjamin/Cummings Publishing Company, Inc. Menlo Park, California. 604 pp.
- Barrett, S.; D. Havlina, J. Jones, W. Hann, C. Frame, D. Hamilton, K. Schon, T. Demeo, L. Hutter, and J. Menakis. 2010. Interagency Fire Regime Condition Class Guidebook. Version 3.0 [Homepage of the Interagency Fire Regime Condition Class website, USDA Forest Service, U.S. Department of the Interior and The Nature Conservancy]. Internet website: www.frcc.gov.
- Biological Work Group. 2009. Biological Monitoring Plan for the Spring Valley Stipulation. February 2009.
- BIO-WEST, Inc. 2007a. Ecological Evaluation of Selected Aquatic Ecosystems in the Biological Resources Study Area for the Southern Nevada Water Authority's Proposed Clark, Lincoln, and White Pine Counties Groundwater Development Project. Prepared for Southern Nevada Water Development Authority (SNWA), Las Vegas. Final Report Volume 1. March 2007
- _____. 2007b. Selected Springs in Spring Valley and Lower Snake Valley: Ute Ladies'-tresses Evaluation. Prepared for Southern Nevada Water Development Authority (SNWA), Las Vegas. November 2007.
- Bowers, E. 1993. Shrubs and Trees of the Southwest Deserts. Southwest Parks and Monuments Association, Tucson, Arizona.
- Branson, F. A., R. F. Miller, and I. S. McQueen. 1976. Moisture Relationships in Twelve Northern Desert Shrub Communities near Grand Junction, Colorado. Ecology 57(6):1104-1124.
- Brown, J. K. 1995. Fire Regimes and their Relevance to Ecosystem Management. Pages 171-178 <u>In:</u> Proceedings of the Society of American Foresters/Canadian Institute of Forestry Convention. September 18-22, 1994. Anchorage, Alaska.
- Brooks, M. L. and J. R. Matchett. 2006. Spatial and Temporal Patterns of Wildfires in the Mojave Desert, 1980-2004. Journal of Arid Environments 67:148-164. Internet website: www.elsevier,com/locate/jaridenv.
- Bureau of Land Management (BLM). 2010. Risk Assessment for Noxious and Invasive Weeds. Clark, Lincoln, and White Pine Counties Groundwater Development Project Right of Way for Main Pipeline.



- _____. 2008. Ely District Record of Decision and Approved Resource Management Plan. August 2008.
- _____. 1998. Record of Decision for the Approved Las Vegas Resource Management Plan and Final Environmental Impact Statement. Bureau of Land Management, Las Vegas Field Office, Las Vegas, Nevada. October 1998.
- Busch, D. E., N. L. Ingraham, S. D. Smith. 1992. Water Uptake in Woody Riparian Phreatophytes of the Southwestern United States: A Stable Isotope Study. Ecological Applications 2(4):450-459. Internet website: http://www.jstor.org/stable/1941880. Accessed January 21, 2009.
- Castelli, R. M., J. C. Chambers, and R. J. Tausch. 2000. Soil-plant Relations along a Soil-Water Gradient in Great Basin Riparian Meadows. Wetlands 20:251-266.
- Charlet, D. 2006. Effects of Interbasin Water Transport on Ecosystems of Spring Valley, White Pine County, Nevada. Internet website: http://water.nv.gov/hearings/spring%20valley%20hearings/WELC/Exhibit%203030.pdf. Accessed November 21, 2007.
- Cooper, D. J., J. S. Sanderson, D. I. Stannard, and D. P. Groeneveld. 2006. Effects of Long-term Water Table Drawdown on Evapotranspiration and Vegetation in an Arid Region Phreatophyte Community. Internet website: www.sciencedirect.com. Journal of Hydrology 325:21-34.
- _____. Physiological and Morphological Response Patterns of *Populus deltoides* to Alluvial Groundwater Pumping. Environmental Management 31:215-226.
- DeMeo, G. A., J. L. Smith, N. A. Dammar, and J. Darnell. 2008. Quantifying Ground-water and Surface-water Discharge from Evapotranspiration Processes in 12 Hydrographic Areas of the Colorado Regional Ground-water Flow System., Nevada, Utah, and Arizona. U.S. Geological Survey Scientific Investigations Report 2008-5116, 22 pp.
- Devitt, D. A., L. F. Fenstermaker, M. H. Young, B. Conrad, M. Baghzouz, and B. M. Bird. 2011. Evapotranspiration of Mixed Shrub Communities in Phreatophytic Zones of the Great Basin Region of Nevada (USA). Ecohydrology, 4: n/a. doi: 10.1002/eco.169.
- Dileanis, P. D. and D. P. Groeneveld. 1989. Osmotic Potential and Projected Drought Tolerance of Four Phreatophytic Shrub Species in Owens Valley, California. U.S. Geological Survey Water-Supply Paper 2370-D. 29 pp.
- Elmore, A. J., S. J. Manning, J. F. Mustard, and J. M. Craine. 2006. Decline in Alkali Meadow Vegetation Cover in California: The Effects of Groundwater Extraction and Drought. Journal of Applied Ecology 43:770-779.
- ______. 2003. Regional Patterns of Plant Community Response to Changes in Water: Owens Valley, California. Ecological Applications 13(2):443-460.
- ENSR/AECOM. 2008. Natural Resources Baseline Summary Report: Clark, Lincoln, and White Pine Counties Groundwater Development EIS. Prepared for the BLM, Nevada and Utah Offices.
- Great Basin National Park (GBNP). 2007. Bio-physical Resources within the USGS Designated Groundwater Withdrawal Susceptibility Areas. Great Basin National Park, Baker, Nevada. 218 pp.

Groeneeld, D. P. 1992. Owens Valley, California, Plant Ecology: Effects from Export Groundwater Pumping and Measures to Conserve the Local Environment. C. A. Hall, Jr., V. Doyle-Jones, and B. Widawski, Editors. Reprinted from: The History of Water: White Mountain Research Station Symposium. Volume 4.

- Hacke, U. G., J. S. Sperry, and J. Pitterman. 2000. Drought Experience and Cavitation Resistance in Six Shrubs from the Great Basin, Utah. Basic and Applied Ecology 1:31-41.
- Hann, W. J. and D. L. Bunnell. 2001. Fire and Land Management Planning and Implementation across Multiple Scales. International Journal of Wildland Fire 10:389-403.
- Hardy, C. C., K. M. Schmidt, J. M. Menakis, and N. R. Sampson. 2001. Spatial Data for National Fire Planning and Fuel Management. International Journal of Wildland Fire 10:353-372.
- Harrill, J. R., J. S. Gates, and J. M. Thomas. 1988. Data Files. Major Ground-water Flow Systems in the Great Basin Region of Nevada, Utah, and Adjacent States: U.S. Geological Survey Hydrologic Investigations Atlas HA-694-C, scale 1:1,000,000, 2 sheets.
- Harris, L. K., E. A. Pierson, C. Funicelli, W. W. Shaw, S. Morales, K. Hutton, and J. Ashbeck. 2004. Long-term Study of Preserved and Transplanted Saguaros in an Urban Housing and Golf Course Development. Desert Plants 20(1):33-42.
- Holsinger, L., Keane, R. E., Steele, B., Reeves, M. C., and S. Pratt. 2006. Using Historical Simulations of Vegetation to Assess Departure of Current Vegetation Conditions across Large Landscapes. <u>In:</u> M. G. Rollins and C. K. Frame, Technical Coordinators. The LANDFIRE Prototype Project: Nationally Consistent and Locally Relevant Geospatial Data for Wildland Fire Management. General Technical Report RMRS-GTR-175. Fort Collins, Colorado. U.S. Department of Agriculture, Forest Service, Rocky Mountain Research Station.
- Institute of Public Law. 1994. Federal Noxious Weed Act of 1974. University of New Mexico School of Law. Internet website: http://ipl.unm.edu/CWI/fedbook/fedweed.html. Accessed October 15, 2010.
- Jones & Stokes. 2005. Mojave Desert Biological Surveys for the Southern Nevada Water Authority's Groundwater Development Project. October. (J&S 05293.05) Sacramento, California. Prepared for Southern Nevada Water Authority, Las Vegas, Nevada.
- Le Maitre, D. C., D. F. Scott, and C. Colvin. 1999. A Review of Information on Interactions between Vegetation and Groundwater. Internet website: http://www.wrc.org.za Water SA: 25(2):137-152.
- Manning, S. J. 1999. The Effects of Water Table Decline on Groundwater-Dependent Great Basin Plant Communities in the Owens Valley, California. <u>In</u>: E. D. McArthur, W. K. Ostler, and C. L. Wambolt, Compilers. Proceedings: Shrubland Ecotones; August 12-14, 1998. Ephraim, Utah. Proceedings RMRS-P-11. Ogden, Utah. U.S. Department of Agriculture, Forest Service, Rocky Mountain Research Station.
- Moreo, M. T., R. J. Laczniak, and D. I. Stannard. 2007. Evapotranspiration Rate Measurements of Vegetation Typical of Ground-water Discharge Areas in the Basin and Range Carbonate-rock Aquifer System, Nevada and Utah, September 2005-August 2006: U.S. Geological Survey Scientific Investigations Report 2007-5078. 36 pp.
- National Invasive Species Council. 2001. Meeting the Invasive Species Challenge: National Invasive Species Management Plan. 80 pp.
- NatureServe. 2009. NatureServe Explorer: An online encyclopedia of life [web application]. Version 7.1. Arlington, Virginia. Internet website: http://www.natureserve.org/explorer. Accessed September 1, 2009.

Naumberg, E., R. Mata-Gonzalez, R. G. Hunter, T. McLendon, and D. W. Martin. 2005. Phreatophytic Vegetation and Groundwater Fluctuations: A Review of Current Research and Application of Ecosystem Response Modeling with an Emphasis on Great Basin Vegetation. Environmental Management 35(6):726-740.

- Nevada Natural Heritage Program (NNHP) 2010. At-risk Species Element Occurrence Records. Shapefiles Current as of January 27, 2010.
- Newton, A. C. 2001. DRiWATER: An Alternative to Hand-watering Transplants in a Desert Environment (Nevada). Ecological Restoration 19:259-260.
- Nichols, W. D. 2000. Regional Ground-water Evapotranspiration and Ground-water Budgets, Great Basin, Nevada. Prepared in Cooperation with the Las Vegas Valley Water District and the Nevada Division of Water Resources. U.S. Geological Survey Professional Paper 1628.
- _____. 1993. Estimating Discharge of Shallow Groundwater by Transpiration from Greasewood in the Northern Great Basin. American Geophysical Union in Water Resources Research 29(8):2771-2778.
- Pataki, D. E. 2008. Plant Water Use in Owens Valley, CA: Understanding the Influence of Climate and Depth to Groundwater. UC Berkeley: University of California Water Resources Center. Internet website: http://www.escholarship.org/uc/item/90t9s97v.
- Patten, D. T., Rouse, L., and J. C. Stromberg. 2008. Isolated Spring Wetlands in the Great Basin and Mojave Deserts, USA: Potential Response of Vegetation to Groundwater Withdrawal. Environmental Management 41:398-413.
- Pritchett, D. W. and S. J. Manning. 2009. Effects of Fire and Groundwater Extraction on Alkali Meadow Habitat in Owens Valley, California. Madroño 56(2)89-98.
- Robinson, T. W. 1958. Phreatophytes. U.S. Geological Survey Water-Supply Paper 1423. 83 pp.
- Rogstad, A., T. M. Bean, A. Olsson, and G. M. Casady. 2009. Fire and Invasive Species Management in Hot Deserts: Resources, Strategies, Tactics, and Response. Society for Range Management 31(3):6-13.
- Sivinski, R. C., and C. McDonald. 2007. Knowlton's Cactus (*Pediocactus knowltonii*): Eighteen Years of Monitoring and Recovery Actions. <u>In:</u> P. Barlow-Irick, J. Anderson, and C. McDonald, Technical Editors. Southwestern rare and Endangered Plants: Proceedings of the Fourth Conference; March 22-26, 2004. Las Cruces, New Mexico. Proceedings. RMRS-P-48CD. Fort Collins, Colorado. U.S. Department of Agriculture, Forest Service, Rocky Mountain Research Station. pp. 98-107.
- Smith, J. L., R. J. Laczniak, M. T. Moreo, and T. L. Welborn. 2007. Mapping Evapotranspiration Units in the Basin and Range Carbonate-rock Aquifer System, White Pine County, Nevada, and Adjacent Areas in Nevada and Utah. U.S. Geological Survey Scientific Investigations Report 2007-5087, 20 pp.
- Sorenson, S. K., P. D. Dileanis, and F. A. Branson. 1991. Soil Water and Vegetation Responses to Precipitation and Changes in Depth to Ground Water in Owens Valley, California. U.S. Geological Survey, Water Supply Paper 2370-G. Supersedes Open-file Report 89-260.
- Southern Nevada Water Authority (SNWA). 2009. Conceptual Model of Groundwater Flow for the Central Carbonate-Rock Province Clark, Lincoln, and White Pine Counties Groundwater Development Project. Southern Nevada Water Authority 416 pp.

______. 2008. Waters of the United States Preliminary Jurisdictional Determination Report for the Southern Nevada Water Authority: Clark, Lincoln, and White Pine Counties Groundwater Development Project. November 2008.

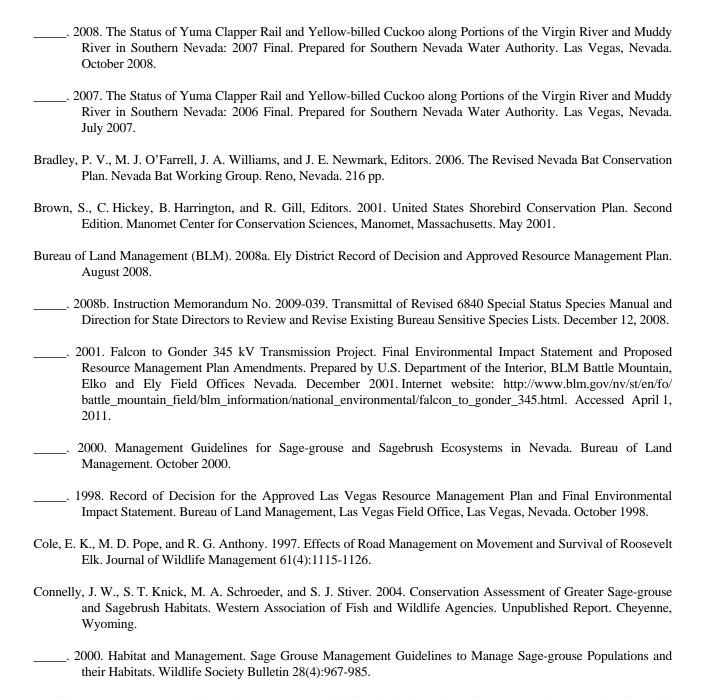
- Sperry, J. S. and U. G. Hacke. 2002. Desert Shrub Water Relations with Respect to Soil Characteristics and Plant Functional Type. Functional Ecology 16:367-378.
- Steele, R. 2010. Confederated Tribes of the Goshute Reservation's List of Culturally Significant Plants and Animals to be Included in the Clark, Lincoln, and White Pine Groundwater Development Project EIS. Letter to BLM April 27, 2010.
- Steinwand, A. L., R. F. Harrington, and D. Or. 2006. Water Balance for Great Basin Phreatophytes Derived from Eddy Covariance, Soil Water, and Water Table Measurements. Journal of Hydrology 329:595-605.
- Stromberg, J. C., R. Tiller, and B. Richter. 1996. Effects of Groundwater Decline on Riparian Vegetation on Semiarid Regions: The San Pedro, Arizona. Internet website: http://www.jstor.org/stable/2269558. Ecological Applications 6(1):113-131.
- Toft, C. A. 1995. A 10-year Demographic Study of Rabbitbrush (*Chrysothamnus nauseosus*): Growth, Survival and Water Limitation. Oecologia 101(1):1-12.
- Toft, C. A. and T. Fraizer. 2003. Spatial Dispersion and Density Dependence I: A Perennial Desert Shrub (*Chrysothamnus nauseosus*: Asteraceae). Ecological Monographs 73(4):605-624.
- Trent, J. D., R. R. Blank, and J. A. Young. 1997. Ecophysiology of the Temperate Desert Halophytes: *Allenrolfea occidentalis* and *Sarcobatus vermiculatus*. Great Basin Naturalist 57(1):57-65.
- Tri-County Weed Control Project (TCWCP). 2007. Southern Nevada Water Authority Noxious and Invasive Weed Surveys. Unpublished Material including Shapefiles Generated from 2005, 2006, and 2007 Surveys.
- U.S. Army Corps of Engineers (USACE). 2009. Letter of Concurrence for Wetland Jurisdictional Determination with the SNWA Report Waters of the United States Preliminary Jurisdictional Determination Report for the Southern Nevada Water Authority Clark, Lincoln, and White Pine Counties Groundwater Development Project. November 2008. August 18, 2009 to K. Albright (SNWA).
- U.S. Department of Agriculture–Natural Resource Conservation Service (NRCS). 2009. The Plants Database, National Plant Data Center, Baton Rouge, Louisiana. Internet website: http://plants.usda.gov. Accessed September 1, 2009.
- U.S. Fish and Wildlife Service (USFWS). 1995. Ute Ladies'-tresses (*Spiranthes diluvialis*) Recovery Plan. U.S. Fish and Wildlife Service. Denver, Colorado. 46 pp.
- _____. 1992. Federal Register, 50 FR 2048. Endangered and Threatened Wildlife and Plants; Final Rule to List the Plant *Spiranthes Diluvialis* (Ute Ladies'-Tresses) as a Threatened Species.
- _____. 1988. National List of Plant Species that Occur in Wetlands. Biological Report 88(24).
- U.S. Geological Survey (USGS). 2010. The Water Cycle: Evapotranspiration. USGS Water Science for Schools. Internet website: http://ga.water.usgs.gov/edu/watercycleevapotranspiration.html.

2005. National Gap Analysis Program. Southwest Regional GAP Analysis Project - Land Cover Descriptions. RS/GIS Laboratory, College of Natural Resources, Utah State University. Internet website: http://earth.gis.usu.edu/swgap/data/atool/files/swgap_legend_desc.pdf. Accessed November 7, 2007.
 Utah State Legislature. 2008. Utah Noxious Weed Act. Utah Code Title 04, Chapter 17 (4-17-1 to 4-17-11).
 Westbrooks, R. 1998. Invasive Plants, Changing the Landscape of America: Fact Book. Federal Interagency Committee for the Management of Noxious and Exotic Weeds (FICMNEW). Washington, D.C.
 Wildland International. 2009. Clark, Lincoln, and White Pine Counties Groundwater Development Project 2009. Addendum to the November 30, 2007 Terrestrial Biological Findings Report. Prepared for Southern Nevada Water Authority, Las Vegas, Nevada. July 2009
 2007. Southern Nevada Water Authority Groundwater Development Project Terrestrial Biological Findings Report for Sensitive Plants and Wildlife in the Great Basin and 13.6 Mile Segment in the Mojave Desert.

Prepared for Southern Nevada Water Authority, Las Vegas, Nevada. November 2007.

3.6 Terrestrial Wildlife

- Arjo, W. M., E. M. Gese, T. J. Bennett, and A. J. Kozlowski. 2007. Changes in Kit Fox-Coyote-Prey Relationships in the Great Basin Desert, Utah. Western North American Naturalist 67(3):389-401.
- Atamian, M., C. Frey, and J. Sedinger. 2007. Dynamics of Greater Sage-grouse (*Centrocercus urophasianus*) Populations in Response to Transmission Lines in Central Nevada: Progress Report: Year 4. Department of Natural Resources and Environmental Sciences University of Nevada Reno. Internet website: http://www.ag.unr.edu/sedinger/ Progress_Report_2006.doc.
- Audubon. 2010a. Nevada's Important Bird Areas Program. Internet website: http://iba.audubon.org/iba/viewState.do?state=US-NV. Accessed May 2, 2010.
- _____. 2010b. Utah's Important Bird Areas Program. Internet website: http://iba.audubon.org/iba/viewState.do? state=US-UT. Accessed May 2, 2010.
- Austin, G. T. 1998. New Subspecies of Lycaenidae (Lepidoptera) from Nevada and Arizona. Pages 539-572 In:
 T. C. Emmel, Editor. Systematics of Western North American Butterflies. Mariposa Press. Gainesville, Florida.
- Avian Power Line Interaction Committee (APLIC). 1994. Mitigating Bird Collisions with Power Lines: The State of the Art in 1994. Edison Electric Institute. Washington, D.C. 78 pp.
- Baker, G. 2009. Additional Information for Cave Species in Great Basin National Park. December 2009.
- _____. 2007. Field Guide to Cave Life. A Guide to Cave Live in Great Basin National Park, Baker, Nevada.
- Baker, W. L. and G. K. Dillon. 2000. Plant and Vegetation Responses to Edges in the Southern Rocky Mountains. <u>In:</u>
 Forest Fragmentation in the Southern Rocky Mountains. R. L. Knight, F. W. Smith, S. W. Buskirk,
 W. H. Romme, and W. L. Baker, Editors. University Press of Colorado. Boulder, Colorado. Pages 221-245.
- Benítez-López, A., R. Alkemade, and P. A. Verweij. 2010. The Impacts of Roads and Other Infrastructure on Mammal and Bird Populations: A Meta-analysis. Biological Conservation 143(2010):1307-1316.
- Biota Information System of New Mexico (BISON-M). 2002. Biological Database for New Mexico. The New Mexico Department of Game and Fish in Cooperation with the Bureau of Land Management, U.S. Fish and Wildlife Service, U.S. Army Corps of Engineers, Bureau of Reclamation, U.S. Forest Service, and the University of New Mexico.
- BIO-WEST. 2005. Meadow Valley Wash Final Baseline Ecological Assessment. Submitted to Lincoln County, Nevada. Pioche, Nevada. March 2005.
- Boeker, E. L. and T. D. Ray. 1971. Golden Eagle Population Studies in the Southwest. The Condor 73:463-467.
- Bogan, M. A. 2000. Western Bats and Mining. Alton and Carbondale, Illinois. U.S. Department of the Interior, Office of Surface Mining and Coal Research Center, Southern Illinois University. 41-50 pp.
- Braden, G. T., M. Rathbun. T. Hoggan, A. Davenport, and K. Carter. 2009. The Status of Yuma Clapper Rail and Yellow-billed Cuckoo along Portions of the Virgin River and Muddy River in Southern Nevada, with Incidental Observations of the Southwestern Willow Flycatcher: 2008 Final. Prepared for Southern Nevada Water Authority. Las Vegas, Nevada. February 2009.



- Daniels, A. 2011. Bureau of Land Management Wildlife Biologist, Ely Office. Personal communication with J. Schlangen, AECOM. March 8, 2011.
- Durst, S. L., M. K. Sogge, H. C. English, S. O. Williams, III, B. E. Kus, and S. J. Sferra. 2006. Southwestern Willow Flycatcher Breeding Site and Territory Summary 2005. U.S. Geological Survey Southwest Biological Science Center Report to the U.S. Bureau of Reclamation.

Ecological Sciences, Incorporated (ESI). 2007. 2006 General Terrestrial Invertebrate Surveys. Final Report. Southern Nevada Water Authority (SNWA), Ground Water Development Project (GWDP). Prepared for Parsons, Las Vegas, Nevada. January 2007.

- Elliott, P. E., D. A. Beck, and D. E. Prudic. 2006. Characterization of Surface-water Resources in the Great Basin National Park Area and their Susceptibility to Ground-water Withdrawals in Adjacent Valleys, White Pine County, Nevada: U.S. Geological Survey Scientific Investigations Report 2006-5099. 156 pp. Internet website: http://pubs. water.usgs.gov/sir2006-5099.
- ENSR/AECOM. 2008. Natural Resources Baseline Summary Report; Clark, Lincoln, and White Pine Counties Groundwater Development EIS. August 2008.
- Fahrig, L. and T. Rytwinski. 2009. Effects of Roads on Animal Abundance: An Empirical Review and Synthesis. Ecology and Society 14(1): 21.
- Floyd, T., C. S. Elphick, G. Chisholm, K. Mack, R. G. Elston, E. M. Ammon, and J. D. Boone. 2007. Atlas of the Breeding Birds of Nevada. University of Nevada Press. 608 pp.
- Forest Service. 1991. Forest Service Manual (FSM) 2672.1. Planning for Management and Recovery for Sensitive Species and Delegation of Sensitive Species Designations.
- Frair, J. L., E. H. Merrill, H. L. Beyer, and J. M. Morales. 2008. Thresholds in Landscape Connectivity and Mortality Risks in Response to Growing Road Networks. Journal of Applied Ecology 45:1504-1513.
- Gelbard, J. L. and J. Belnap. 2003. Roads as Conduits for Exotic Plant Invasions in a Semiarid Landscape. Conservation Biology 17(2): 420-432.
- Great Basin Bird Observatory (GBBO). 2010. Nevada Comprehensive Bird Conservation Plan, Version 1.0. Great Basin Bird Observatory, Reno, Nevada. Internet website: www.gbbo.org/bird_conservation_plan.html. Accessed March 4, 2011.
- ______. 2007a. Baseline Bird Inventory in Eastern Nevada Valley Bottoms. Final Report 2007. (SNWA Contract No. WBB: 090G24E5, JOAN X0046.) Prepared for Southern Nevada Water Authority, Las Vegas, Nevada. 43 pp. October 18, 2007.
- _____. 2007b. Baseline Winter Raptor Inventory in Eastern Nevada Valley Bottoms. Final Report 2007. (SNWA Contract No. WBS: 090G 24E5, JOAN x 0046.) Prepared for Southern Nevada Water Authority. Las Vegas, Nevada. 21 pp. October 25, 2007.
- ______. 2005. Landbirds of Nevada and the Habitats they need: A Resource Manager's Guide to Conservation Priority Species. Great Basin Bird Observatory Technical Report No. 05-01. Great Basin Bird Observatory, Reno, Nevada. Internet website: www.gbbo.org.
- Harlow, D. L. and P. H. Bloom. 1987. Buteos and the Golden Eagle. <u>In:</u> Proceedings of the Western Raptor Management Symposium and Workshop. National Wildlife Federation Science and Technical Series No. 12. Boise, Idaho. October 26-28, 1987.
- Holbrook, H. T. and M. R. Vaughan. 1985. Influence of Roads on Turkey Mortality. Journal of Wildlife Management 49(3):611-614.
- Holmes, T. L., R. L. Knight, L. Stegall, and G. R. Craig. 1993. Responses of Wintering Grassland Raptors to Human Disturbance. Wildlife Society Bulletin 21:461-468.
- Irwin, L. L. and J. M. Peek. 1983. Elk Habitat Use Relative to Forest Succession in Idaho. Journal of Wildlife Management 47(3):664-672.

Johnson, M. J., J. A. Holmes, C. Calvo, I. Samuels, S. Krantz, and M. K. Sogge. 2007. Yellow-billed Cuckoo Distribution, Abundance, and Habitat Use along the Lower Colorado and Tributaries, 2006 Annual Report. Open-File Report 2007-1097.

- Klinger, C. and J. Williams. 2005. Report to Southern Nevada Water Authority on Aerial Ferruginous Hawk Surveys Conducted in Eastern Nevada. Submitted to Southern Nevada Water Authority. Las Vegas, Nevada. November 2005.
- Klute, D. S., L. W. Ayers, M. T. Green, W. H. Howe, S. L. Jones, J. A. Shaffer, S. R. Sheffield, and T. S. Zimmerman. 2003. Status Assessment and Conservation Plan for the Western Burrowing Owl in the United States. U.S. Department of Interior, Fish and Wildlife Service, Biological Technical Publication FWS/BTP-R6001-2003, Washington, D.C.
- Koronkiewicz, T. J., M. A. McLeod, B. T. Brown, and S. W. Carothers. 2006. Southwestern Willow Flycatcher Surveys, Demography, and Ecology along the lower Colorado River and Tributaries, 2005. Annual Report Submitted to U.S. Bureau of Reclamation, Boulder City, Nevada by SWCA Environmental Consultants, Flagstaff, Arizona. 176 pp.
- Krausman, P. R. and R. C. Etchberger. 1995. Response of Desert Ungulates to a Water Project in Arizona. The Journal of Wildlife Management 59(2):292-300. April 1995. Internet website: http://www.jstor.org/stable/3808942. Accessed February 3, 2011.
- Krejca, J. K. and S. J. Taylor. 2003. A Biological Inventory of Eight Caves in Great Basin National Park, Final Report. Prepared for the National Park Service, Great Basin National Park, Baker, Nevada. 72 pp. Internet website: http://www.nps.gov/grba/naturescience/upload/2003%20Cave%20invert%20final%20report%20Krejca%20and%20Taylor.pdf. Accessed September 30, 2003.
- LaGory, K. E., Y. S. Chang, K. C. Chun, T. Reeves, R. Liebich, and K. Smith. 2001. A Study of the Effects of Gas Well Compressor Noise on Breeding Bird Populations of the Rattlesnake Canyon Habitat Management Area, San Juan County, New Mexico. Final Report, May 2001. National Energy Technology Laboratory, National Petroleum Technology Office, U.S. Department of Energy, Tulsa, Oklahoma. 90 pp.
- Lincoln County Technical Review Team. 2004. Lincoln County Sage-grouse Conservation Plan. May 20, 2004.
- Lower Colorado River Multiple Species Conservation Program (LCRMSCP). 2004. Lower Colorado River Multi-Species Conservation Program: Final Programmatic Environmental Impact Statement/Environmental Impact Report. Volume I. December 17, 2004.
- Lyon, L. J. 1983. Road Density Models Describing Habitat Effectiveness for Elk. Journal of Forestry:(September 1983):592-595.
- _____. 1979. Habitat Effectiveness for Elk as Influenced by Roads and Cover. Journal of Forestry:658-660. October 1979.
- McLeod, M. A. and T. J. Koronkiewicz. 2009. Southwestern Willow Flycatcher Surveys, Demography, and Ecology along the Lower Colorado River and Tributaries, 2008. Annual Report Submitted to U.S. Bureau of Reclamation, Boulder City, Nevada by SWCA Environmental Consultants, Flagstaff, Arizona. 153 pp.
- McLeod, M. A. T. J. Koronkiewicz, B. T. Brown, and S. W. Carothers. 2007. Southwestern Willow Flycatcher Surveys, Demography, and Ecology along the lower Colorado River and Tributaries, 2006. Annual Report Submitted to U.S. Bureau of Reclamation, Boulder City, Nevada, by SWCA Environmental Consultants, Flagstaff, Arizona. 194 pp.
- National Park Service (NPS). 2007. Bio-Physical Resources within the USGS Designated Groundwater Withdrawal Susceptibility Areas. Great Basin National Park, Nevada.
- _____. 2006. Great Basin National Park Listing Sensitive and Extirpated Species. Update as of June 2006.

2005. Great Basin National Park. Cave Resource Condition Report. Produced by Physical Sciences, Division of Resource Management. Great Basin National Park, National Park Service. Baker, Nevada. NatureServe. 2010. NatureServe Explorer: An online encyclopedia of life [web application]. Version 7.1. NatureServe, Arlington, Virginia. Internet website: http://www.natureserve.org/explorer. Accessed April 26, 2011. Nevada Board of Wildlife Commissioners. 2003. Policy for the Management of Pronghorn Antelope. Las Vegas, Nevada. Nevada Department of Wildlife (NDOW). 2011. Nevada Department of Wildlife Raptor Nest Database - Excel spreadsheet of nests within proposed project ROWs, and 0.5 and 10 mile buffers. Received March 2, 2011. . 2010a. Nevada Department of Wildlife Scientific Collectors Permit Database - GIS shapefile for Dark Kangaroo Mouse within Region of Study. Received March 4, 2010. ___. 2010b. Nevada Department of Wildlife Bighorn Sheep 2006 GIS shapefile. Received March 29, 2010. _____. 2008. Nevada Department of Wildlife Greater Sage-grouse Database – Excel Spreadsheet of leks within Region of Study. Received July 8, 2008. _____. 2007a. White Pine County Elk Management Plan - 2007 Revision. Prepared by the Elk Management Technical Review Team for Nevada Board of Wildlife Commissioners and Nevada Department of Wildlife. _____. 2007b. Southwestern Willow Flycatchers and Yellow-billed Cuckoo Survey and Monitoring at Select Sites in Southern Nevada, 2007 Annual Report. Nevada Department of Wildlife, Wildlife Diversity Program, Job Progress Report. January 1, 2007 through December 31, 2007. 37 pp. _. 2006a. Lincoln County Elk Management Plan, Revised. Prepared by Nevada Department of Wildlife. Las Vegas, Nevada. _. 2006b. Management Plan for Mule Deer. Nevada Board of Wildlife Commissioners and Nevada Department of Wildlife. _. 2006c. Breeding Status and Surveys for the Southwestern Willow Flycatcher and Yellow-billed Cuckoo at Sites in Southern Nevada. Nevada Department of Wildlife. Southern Region, Wildlife Diversity Program. Program Activities Report, January 1, 2005 through December 31, 2005. March 2006. __. 2004. Nevada Department of Wildlife Big Game Distribution. GIS shapefile. Nevada Department of Wildlife, Reno, Nevada. February 17, 2004. __. 2001. Nevada Division of Wildlife's Bighorn Sheep Management Plan. October 2001. ____. 1978. The Desert Bighorn Sheep of Nevada. Biological Bulletin No. 6. Nevada Department of Wildlife – Reno, Nevada. February 1978. _. 1997. Nevada Elk Species Management Plan. Prepared by Nevada Department of Wildlife. Las Vegas, Nevada. Nevada Department of Wildlife (NDOW) and California Department of Fish and Game (CDFG). 2004. Greater Sage-grouse Conservation Plan for Nevada and Eastern California, First Edition. June 30, 2004. 108 pp. Nevada Natural Heritage Program (NNHP). 2011. Species Element Occurrence Records for Western Burrowing Owl. Current as of March 16, 2011. ___. 2010. At-risk Species Element Occurrence Records. Current as of January 27, 2010. _____. 2006. Biotics Metadata (Updated January 20, 2006.) Spatial Survey and Observation Records for At-risk Species of Conservation Concern in and near Nevada. 4 pp. Nevada Partners in Flight. 1999. Nevada Partners in Flight Bird Conservation Plan. L. A. Neel, Editor.

References Page 5

November 29, 1999. 260 pp.

Nussear, K. E., T. C. Esque, R. D. Inman, L. Gass, K. A. Thomas, C. S. A. Wallace, J. B. Blainey, D. M. Miller, and R. H. Webb. 2009. Modeling Habitat of the Desert Tortoise (*Gopherus agassizii*) in the Mojave and Parts of the Sonoran Deserts of California, Nevada, Utah, and Arizona. U.S. Geological Survey Open-File Report 2009-1102. 18 pp.

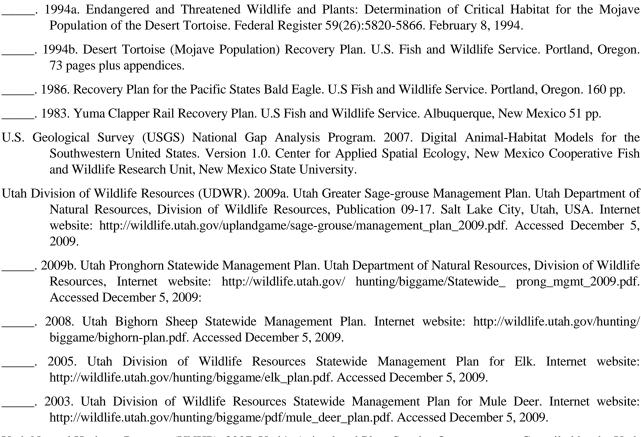
- O'Farrell Biological Consulting. 2006. Final Report: Baseline Acoustic Monitoring of Bat Populations within the Southern Nevada Water Authority Groundwater Project, East Central Nevada and West Central Utah. Prepared for Southern Nevada Water Authority. October 2006.
- O'Farrell, M. J. 1974. Seasonal Activity Patterns of Rodents in a Sagebrush Community. Journal of Mammalogy 55(4):809-823.
- Oliver, G. V. 2000. The Bats of Utah: A Literature Review. Prepared for Utah Reclamation Mitigation and Conservation Commission and the U.S. Department of the Interior. State of Utah, Department of Natural Resources, Division of Wildlife Resources–Utah Natural Heritage Program. Cooperative Agreement Number 7FC-UT-00270. Publication Number 00-14.
- Oring, L. W., L. Neel, and K. E. Oring. 2000. U.S. Shorebird Conservation Plan. Intermountain West Regional Shorebird Plan, Version 1.0.
- Parrish, J. R., F. P. Howe, and R. E. Norvell. 2002. Utah Partners in Flight Avian Conservation Strategy Version 2.0. Utah Partners in Flight Program, Utah Division of Wildlife Resources, 1594 West North Temple, Salt Lake City, Utah 84116. UDWR Publication Number 02-27. i–xiv + 302 pp.
- Postovit, H. R. and B. C. Postovit. 1987. Impacts and Mitigation Techniques. <u>In:</u> Raptor Management Techniques Manual. National Wildlife Federation, Washington D.C. Pages 183-212.
- RECON. 2000. Final Clark County Multiple Species Habitat Conservation Plan and Environmental Impact Statement for Issuance of a Permit to Allow Incidental Take of 79 Species in Clark County, Nevada. September 2000. Prepared for the Clark County Department of Comprehensive Planning. Las Vegas, Nevada.
- Reijnen, R., R. Foppen, and G. Veenbass. 1997. Disturbance by Traffic of Breeding Birds: Evaluation of the Effect and Considerations in Planning and Managing Road Corridors. Biodiversity and Conservation 6:567-581.
- Reijnen, R., R. Foppen, and H. Meeuwsen. 1996. The Effects of Traffic on the Density of Breeding Birds in Dutch Agricultural Grasslands. Biological Conservation 75:255-260.
- _____. 1995. The Effects of Car Traffic on Breeding Bird Populations in Woodland. III. Reduction of Density in Relation to the Proximity of Main Roads. Journal of Applied Ecology 32:187-202.
- Rich, T. D., C. J. Beardmore, H. Berlanga, P. J. Blancher, M. S. W. Bradstreet, G. S. Butcher, D. W. Demarest, E. H. Dunn, W. C. Hunter, E. E. Iñigo-Elias, J. A. Kennedy, A. M. Martell, A. O. Panjabi, D. N. Pashley, K. V. Rosenberg, C. M. Rustay, J. S. Wendt, and T. C. Will. 2004. Partners in Flight North American Landbird Conservation Plan. Cornell Lab of Ornithology. Ithaca, New York.
- Roberts, H. B. 2001. Survey of Pygmy Rabbit Distribution, Numbers and Habitat Use in Lemhi and Custer Counties, Idaho. February 2001. 23 pp.
- Romin, L. A. and J. A. Muck. 2002 Utah Field Office Guidelines for Raptor Protection from Human and Land Disturbances. U.S. Fish and Wildlife Service, Utah Field Office, Salt Lake City, Utah. January 2002 update. 42 pp.
- Rost, G. R. and J. A. Bailey. 1979. Distribution of Mule Deer and Elk in Relation to Roads. Journal of Wildlife Management 43(3):634-641.
- Sawyer H., R. M. Nielson, F. Lindzey, and L. L. McDonald. 2006. Winter Habitat Selection of Mule Deer Before and During Development of a Natural Gas Field. Journal of Wildlife Management 70(2):396-403.

Schmutz, J. K. 1984. Ferruginous and Swainson's Hawk Abundance and Distribution in Relation to Land Use in Southeastern Alberta. Journal of Wildlife Management 48(4):1180-1187.

- Shear, W. A. 2007. Cave Millipeds of the United States. V. The Genus *Idagona* Buckett & Gardner (Chordeumatida, Conotylidae, Idagoninae). Zootaxa 1463:1-12.
- Shear, W. A. and R. M. Shelley. 2007. The Milliped Genus *Tidesmus* Chamberlain, 1943 (Polydesmida: Macrosternodesmidae). Zootaxa 1656:51-68.
- Shear, W. A., S. J. Taylor, J. Judson Wynne, and J. K. Krejca. 2009. Cave Millipeds of the United States. VIII. New Genera and Species of Polydesmidan Millipeds from Caves in the Southwestern United States (Diplopoda, Polydesmida, Macrostern-odesmidae). Zootaxa 2151:47-65.
- Southern Nevada Water Authority. 2009. Clark, Lincoln, and White Pine Counties Groundwater Development Project: 2008 Wildlife Surveys. Final Report August 2009.
- _____. 2008. Clark, Lincoln, and White Pine Counties. Groundwater Development Project: Herpetofauna 2007 Survey Report. Final Report July 17, 2008.
- _____. 2007a. Clark, Lincoln, and White Pine Counties Groundwater Development Project. Small-Mammal Survey Report 2005-2006. Southern Nevada Water Authority Environmental Resources Division Staff. April 18, 2007.
- ______. 2007b. Clark, Lincoln, and White Pine Counties Groundwater Development Project Pygmy Rabbit Survey Report 2005-2006. Southern Nevada Water Authority Environmental Resources Staff. February 15, 2007.
- _____. 2007c. Clark, Lincoln, and White Pine Counties Groundwater Development Project. Sage-grouse Lek Survey Report 2007. December 11, 2007.
- ______. 2005-2008. Winter Raptor Road Surveys 2005, 2006, 2007 and 2008. GIS Survey Data Collected from GPS Devices in Assist of Clark, Lincoln and White Pine Groundwater Development Project by SNWA Survey Teams.
- Stalmaster, M. V. and J. R. Newman. 1978. Behavioral Responses of Wintering Bald Eagles to Human Activity. Journal of Wildlife Management 42(3):506-513.
- Steele, R. 2010. Confederated Tribes of the Goshute Reservation's List of Culturally Significant Plants and Animals to be Included in the Clark, Lincoln, and White Pine Groundwater Development Project EIS. Letter to Bureau of Land Management. April 27, 2010.
- Sutter, J. V., M. E. Anderson, K. D. Bunnell, M. C. Canning, A. G. Clark, D. E. Dolsen, and F. P. Howe. 2005. Utah Comprehensive Wildlife Conservation Strategy (CWCS). Publication Number 05-19. Utah Division of Wildlife Resources, Salt Lake City, Utah.
- Taylor, S. J., J. K. Krejca, and M. E. Slay. 2008. Cave Biota of Great Basin National Park, White Pine County, Nevada. Illinois Natural History Survey Technical Report 2008(25). Internet website: http://www.nps.gov/grba/naturescience/upload/2008%20Cave%20invert%20final%20report%20Taylor%20 et%20al.pdf. Accessed October 26, 2009.
- Tepedino V. J. 2000. III.5: The Reproductive Biology of Rare Rangeland Plants and their Vulnerability to Insecticides. <u>In:</u>
 Grasshopper Integrated Pest Management User Handbook. G. L. Cunningham and M. W. Sampson, Technical Coordinators. U.S. Department of Agriculture, APHIS Technical Bulletin No. 1809. Issued Spring 1996 Summer 2000. Washington, D.C.
- Thompson, S. P., R. S. Johnstone, and C. D. Littlefield. 1982. Nesting History of Golden Eagles in Malheur-Harney Lakes Basin, Southeastern Oregon. Journal of Raptor Research 16(4):116-122.
- Tomlinson, C. 2011. NDOW Wildlife Diversity Supervisor. Personal communication with J. Schlangen, AECOM. January 31, 2011.

Trombulak, S. and C. A. Frissell. 2000. Review of the Ecological Effects of Roads on Terrestrial and Aquatic Communities. Conservation Biology 14(1):18.30.

- Tsukamoto, G. K. 1983. Nevada's Pronghorn Antelope: Ecology, Management, and Conservation. First Revision Edited and Written by G. Tanner, K. Beckstrand, L. Gilbertson, C. Mortimore, and J. Himes. Biological Bulletin No. 13. May 2003.
- Ulmschneider H., D. Hays, H. Roberts, J. Rachlow, T. Forbes, J. Himes, E. Sequin, M. Haworth, T. Katzner, A. Kozlowski, R. Rauscher, and P. Lauridson. 2004. Surveying for Pygmy Rabbits (*Brachylagus idahoensis*) Fourth Draft June 3, 2004. 25 pp.
- U.S. Fish and Wildlife Service (USFWS). 2009. Preparing for any Action that May Occur within the Range of the Mojave Desert Tortoise (*Gopherus agassizii*). U.S. Fish and Wildlife Survey Guidance.
- ______. 2008. Draft Revised Recovery Plan for the Mojave Population of the Desert Tortoise (*Gopherus agassizii*). U.S. Fish and Wildlife Service, California and Nevada Region, Sacramento, California. 209 pp.
- _____. 2006. Range-wide Monitoring of the Mojave Population of the Desert Tortoise: 2001-2005 Summary Report. Report by the Desert Tortoise Recovery Office, U.S. Fish and Wildlife Service, Reno, Nevada.
- ______. 2005. Endangered and Threatened Wildlife and Plants: Designation of Critical Habitat for the Southwestern Willow Flycatcher (*Empidonax trailii extimus*). Final Rule, Federal Register 70(201):60886-61009. October 19, 2005.
- _____. 2002. Southwestern Willow Flycatcher Recovery Plan. Albuquerque, New Mexico. i-ix + 210 pp, Appendices A-O. August 30, 2002.
- ______. 2001. Endangered and Threatened Wildlife and Plants; 12-Month Finding for a Petition To List the Yellow-billed Cuckoo (*Coccyzus americanus*) in the Western Continental United States. Federal Register 66(143):38611-38626. July 25, 2001.
- _____. 1997. Endangered and Threatened Wildlife and Plants; Final Determination of Critical Habitat for the Southwestern Willow Flycatcher. Federal Register 62(140):39129-39146. July 22, 1997.



- Utah Natural Heritage Program (UNHP). 2007. Utah's Animal and Plant Species Occurrences as Compiled by the Utah Natural Heritage Program (UNHP) of the Utah Division of Wildlife Resources. Internet website: 3025_unhp_exact_pts. December 1, 2007.
- Vaillancourt, D. A. 1995. Structural and Microclimatic Edge Effects Associated with Clearcutting in a Rocky Mountain Forest. M.A. Thesis, University of Wyoming, 57 pp.
- Wambolt, C. L., A. J. Harp, B. L. Welch, N. Shaw, J. W. Connelly, K. P. Reese, C. E. Braun, D. A. Klebenow, E. D. McArthur, J. G. Thompson, L. A. Torell, and J. A. Tanaka. 2002. Conservation of Greater Sage-grouse on Public Lands in the Western U.S. Implications of Recovery and Management Policies. PACWPL Policy Paper SG-02-02. Caldwell, Idaho. Policy Analysis Center for Western Public Lands. 41 pp.
- Ward, A. L. 1976. Elk Behavior in Relation to Timber Harvest Operations and Traffic on the Medicine Bow Range in South-central Wyoming. In: Elk-logging-roads Symposium Proceedings. S. R. Hieb, Editor. Pages 32-43. Moscow, University of Idaho.
- Weiss, N. T. and B. J. Verts. 1984. Habitat and Distribution of Pygmy Rabbits (Sylvilagus idahoensis) in Oregon. Great Basin Naturalist 44(4):563-571.
- White, C. M. and T. L. Thurow. 1985. Reproduction of Ferruginous Hawks Exposed to Controlled Disturbance. The Condor 87:14-22.
- Wildland International. 2009. Clark, Lincoln, and White Pine Counties Groundwater Development Project 2009. Addendum to the November 30, 2007 Terrestrial Biological Findings Report. Prepared for Southern Nevada Water Authority, Las Vegas, Nevada. July 2009
- 2007. Southern Nevada Water Authority Ground Water Development Project Terrestrial Biological Findings Report for Sensitive Plants and Wildlife in the Great Basin and 13.6 Mile Segment in the Mojave Desert. Prepared for Southern Nevada Water Authority, Las Vegas, Nevada. November 2007.

Wildlife Action Plan Team. 2006. Nevada Wildlife Action Plan. Nevada Department of Wildlife, Reno.

Woffinden, N. D. and J. R. Murphy. 1989. Decline of a Ferruginous Hawk Population: A 20-year Summary. Journal of Wildlife Management 53(4):1127-1132.

Zeppelini, D., S. J. Taylor, and M. E. Slay. 2009. Cave *Pygmarrhopalites* Vargovitsh, 2009 (Collembola, Symphypleona, Arrhopalitidae) in United States. Zootaxa 2204:1-18.

3.7 Aquatic Biological Resources

- Andrews, K. M., J. W. Gibbons, and D. M. Jochimsen. 2008. Ecological Effects of Roads on Amphibians and Reptiles: A Literature Review. Herpetological Conservation 3:121-143.
- Bailey, C. L., K. W. Wilson, and M. E. Andersen. 2007. Conservation Agreement and Strategy for Least Chub (*lotichthys phlegethontis*) in the State of Utah. Utah Department of Natural Resources, Division of Wildlife Resources Native Aquatic Species. Publication No. 05-24. 37 pp.
- ______. 2005. Conservation Agreement and Strategy for Columbia Spotted Frog (*Rana lutieventris*) in the State of Utah. Utah Department of Natural Resources, Division of Wildlife Resources Native Aquatic Species, Publication Number 06-01.
- Baker, G. 2009. Great Basin National Park. Additional Information for Cave Species in Great Basin National Park for ADEIS.
- _____. 2008. Great Basin National Park. Personal Communication with R. Daggett, AECOM. Comments on Springsnail Occurrence in Snake Creek Watershed. April 28, 2008.
- _____. 2007. Field Guide to Cave Life. A Guide to Cave Live in Great Basin National Park, Baker, Nevada.
- Barbour, M. T., J. Gerritsen, B. D. Snyder, and J. B. Stribling. 1999. Rapid Bioassessment Protocols for Use in Wadeable Streams and Rivers: Periphyton, Benthic Macroinvertebrates, and Fish. Second Edition. EPA 841-B-99-002. U.S. Environmental Protection Agency, Office of Water, Washington, D.C. Internet website: http://www.epa.gov/OWOW/monitoring/techmon.html.
- Biological Work Group. 2009. Biological Monitoring Plan for the Spring Valley Stipulation. February 2009.
- BIO-WEST. 2009. Ecological Evaluation of Selected Springs within Spring Valley and Southern Snake Valley, Nevada and Utah. 2008 Report. PR 1195-1. Submitted to Southern Nevada Water Authority, Las Vegas, Nevada. 55 pp + Appendices. June 2009.
- ______. 2007. Ecological Evaluation of Selected Aquatic Ecosystems in the Biological Resources Study Area for the Southern Nevada Water Authority's Proposed Clark, Lincoln, and White Pine Counties Groundwater Development Project. Final Report Volumes 1 and 2. March 2007.
- ______. 2005. Meadow Valley Wash Final Baseline Ecological Assessment. Submitted by BIO-WEST, Inc., Logan, Utah, to Lincoln County, Nevada. March 2005.
- Boulton, A. J. 2003. Parallels and Contrasts in the Effects of Drought on Stream Macroinvertebrate Assemblages. Freshwater Biology 48:1173-1185.
- Bradford, M. J. and J. S. Heinonen. 2008. Low Flows, Instream Flow Needs and Fish Ecology in Small Streams. Canadian Water Resources Journal 33(2):165-180.
- Bunn, S. E. and A. H. Arthington. 2002. Basic Principles and Ecological Consequences of Altered Flow Regimes for Aquatic Biodiversity. Environmental Management 30(4):492-507.
- Bureau of Land Management (BLM). 2008. Ely District Record of Decision and Approved Resource Management Plan. August 2008.

Center for Biological Diversity. 2009. Before the Secretary of the Interior: Mr. Ken Salazar. Petition to List 42 Species of Great Basin Springsnails from Nevada, Utah, and California as Threatened or Endangered Under the Endangered Species Act.

- Crookshanks, C. 2010. Fishery Biologist, Nevada Department of Wildlife, Ely, Nevada. Personal Communication to R. Daggett, AECOM, Fort Collins, Colorado. Regarding Big Wash and Snake Creek Pipeline Crossings. February 11, 2010.
- Dewson, Z. S., A. B. W. James, and R. G. Death. 2007. A Review of the Consequences of Decreased Flow for Instream Habitat and Macroinvertebrates. Journal of the North American Benthological Society 26(3):401-415.
- Dickinson, W. 2010. Comments on the Preliminary Draft Environmental Impact Statement. Southern Nevada Water Authority's Clark, Lincoln, White Pine Counties Groundwater Development Project. January 2010.
- Elliott, P. E., D. A. Beck, and D. E. Prudic. 2006. Characterization of Surface-water Resources in the Great Basin National Park Area and their Susceptibility to Ground-water Withdrawals in Adjacent Valleys, White Pine County, Nevada: U.S. Geological Survey Scientific Investigations Report 2006-5099. 156 pp. Internet website: http://pubs.water.usgs.gov/sir2006-5099.
- ENSR/AECOM. 2008. Natural Resources Baseline Summary Report: Clark, Lincoln, and White Pine Counties Groundwater Development EIS. Prepared for the BLM, Nevada and Utah Offices.
- Erman, N. A. 2002. Lessons from a Long-term Study of Springs and Spring Invertebrates (Sierra Nevada, California, U.S.A.) and Implications for Conservation and Management. Conference Proceedings. Spring-fed Wetlands: Important Scientific and Cultural Resources of the Intermountain Region, 2002. Internet website: http://www.wetlands.dri.edu.
- Great Basin National Park (GBNP). 2007. Bio-physical Resources within the USGS Designated Groundwater Withdrawal Susceptibility Areas. Great Basin National Park, Baker, Nevada. 218 pp.
- Guerrero, E., K. Teel, and G. Marfil. 1989. Condor Canyon Habitat Management Plan. Bureau of Land Management Caliente Resource Area, Las Vegas District and Nevada Department of Wildlife, Region III Office.
- Hershler, R. 1998. A Systematic Review of the Hydrobiid Snails (Gastropoda: Rissooidea) of the Great Basin, Western United States. Part I. Genus *Pyrgulopsis*. The Veliger 41(1):1-132.
- Hershler, R. and D. W. Sada. 2002. Biogeography of Great Basin Aquatic Snails of the Genus *Pyrgulopsis*. Pages 255-276 In: R. Hershler, D. B. Madsen, and D. Curry, Editors. Great Basin Aquatic Systems History. Smithsonian Contributions to the Earth Sciences, No. 33, Smithsonian Institution Press.
- Hitchcock, C. J. 2001. The Status and Distribution of the Northern Leopard Frog (*Rana pipiens*) in Nevada. M.S. Thesis, University of Nevada, Reno.
- Hobbs, B. 2009. Unpublished Population Numbers for Pahrump Poolfish, 1989-2009. Nevada Department of Wildlife (NDOW). Las Vegas, Nevada.
- Lake, P. S. 2003. Ecological Effects of Perturbation by Drought in Flowing Waters. Freshwater Biology 48:1161-1172.

Lentsch, L. D., C. A. Toline, J. Kershner, J. M. Hudson, and J. Mizzi. 2000. Range-wide Conservation Agreement and Strategy for Bonneville Cutthroat Trout (*Oncorhynchus clarki utah*). Utah Division of Wildlife Resources, Publication No. 00-19. Salt Lake City, Utah. December 2000.

- McKay, S. F. and A. J. King. 2006. Potential Ecological Effects of Water Extraction in Small, Unregulated Streams. River Research and Applications 22:1023-1037.
- NatureServe. 2007. NatureServe Explorer: An Online Encyclopedia of Life [web application]. Version 6.2. NatureServe, Arlington, Virginia. Internet website: http://www.natureserve.org/explorer. Accessed November 30, 2007.

revada Department of	Wilding (11DOW). 2007.	List of I ish Species by	Dasin and Dramage. 11DO 11	Database.

Nevada Department of Wildlife (NDOW) 2007. List of Fish Species by Basin and Drainage. NDOW Database

- ______. 2006. Conservation Agreement and Conservation Strategy for Bonneville Cutthroat Trout (*Oncorhynchus clarki utah*) in the State of Nevada. November 2006.
- ______. 2000. White River Valley Native Fishes Management Plan. Review Draft Version 3.0. Prepared by J. Stein and J. Sjoberg. State of Nevada, Department of Conservation and Natural Resources, Division of Wildlife. Review Draft June 2000.
- _____. 1999a. Big Springs Spinedace (*Lepidomeda mollispinis pratensis*). Monitoring and Nonnative Aquatic Species Control Protocols. State of Nevada, Department of Conservation and Natural Resources, Division of Wildlife. Prepared by J. Stein. April 1999.
- _____. 1999b. Big Springs Spinedace (*Lepidomeda mollispinis pratensis*) Recovery Implementation Plan. Review Draft 1.0. State of Nevada, Department of Conservation and Natural Resources and United States Department of the Interior, Fish and Wildlife Service, Bureau of Land Management.
- ______. 1999c. Pahranagat Valley Native Fishes Management Plan. Review Draft Version 2.0. State of Nevada, Department of Conservation and Natural Resources, Division of Wildlife. Prepared by J. Stein and J. Sjoberg. March 1999.
- Nevada Natural Heritage Program (NNHP). 2006. Biotics Metadata: Spatial Survey and Observation Records for Atrisk Species of Conservation Concern in and near Nevada. Nevada Department of Conservation and Natural Resources. Internet website: http://heritage.nv.gov. Accessed January 20, 2006.
- Nevada Natural Resources Department. 2008. Nevada Natural Resources Status Report. Internet website: http://denr.nv.gov/nrp01/bio08.htm. Accessed June 10, 2008.
- Nevada State Parks. 2007. Moapa Valley National Wildlife Refuge. Internet website: http://www.stateparks.com/moapa_valley.html. Accessed December 27, 2007.
- Poff, N. L. and J. K. H. Zimmerman. 2010. Ecological Responses to Altered Flow Regimes: A Literature Review to Inform the Science and Management of Environmental Flows. Freshwater Biology 55:194-205.
- Poff, N. L., B. D. Richter, A. H. Arthington, S. E. Bunn, R. J. Naiman, E. Kendy, M. Acreman, C. Apse, B. P. Bledsoe, M. C. Freeman, J. Henriksen, R. B. Jacobson, J. G. Kennen, D. M. Merritt, J. H. O'Keeffe, J. D. Olden, K. Rogers, R. E. Tharme, and A. Warner. 2010. The Ecological Limits of Hydrologic Alteration (ELOHA): A New Framework for Developing Regional Environmental Flow Standards. Freshwater Biology 55:147-170.

Reid, S. M. and P. G. Anderson. 1999. Effects of Sediment Released During Open-cut Pipeline Water Crossings. Prepared for the Natural Gas Association of America (Washington, D.C.) and Gas Research Institute (Chicago, Illinois).

- Relict Leopard Frog Conservation Team. 2005. Conservation Agreement and Rangewide Conservation Assessment and Strategy for the Relict Leopard Frog (Rana onca). Final, July 2005.
- Sada, D. W. 2007a. Springs Database (Vector Digital GIS Data). Current as of November 10, 2003. Published November 15, 2007.
- ____. 2007b. Rare Aquatic Macroinvertebrates Occupying Springs, Lakes, and Streams in the Great Basin. Unpublished Spreadsheet.
- Sada, D. W. and J. E. Deacon. 1994. The Probable Effects of Ground Water Use Proposed by the Las Vegas Valley Water District on Spring-dwelling Animals in Southern Nevada and Southeastern California. Environmental Studies Program, University of Nevada, Las Vegas.
- Sada, D. W. and G. L. Vinyard. 2002. Anthropogenic Changes in Biogeography of Great Basin Aquatic Biota. Smithsonian Contributions to the Earth Sciences No. 33:277-294.
- Sigler, W. F. and J. W. Sigler. 1983. Fishes of the Great Basin, A Natural History. University of Nevada Press.
- Smith, B. E. and D. A. Keinath. 2007. Northern Leopard Frog (Rana pipiens): A Technical Conservation Assessment (on-line). USDA Forest Service, Rocky Mountain Region. Internet website: http://www.fs.fed.us/ r2/projects/ sep/assessments/ northernleopardfrog.pdf. Accessed January 16, 2007.
- Southern Nevada Water Authority (SNWA). 2009. Clark, Lincoln, and White Pine Counties Groundwater Development Project: 2008 Wildlife Surveys. Final Report. August 2009.
- . 2008. Clark, Lincoln, and White Pine Counties Groundwater Development Project: Herpetofauna 2007 Survey Report. Final Report July 17, 2008.
- _____. 2007a. Geodatabase for Northern Leopard Frog Records in Spring Valley. Developed from Hitchcock (2001).
- ___. 2007b. Coyote Spring Well and Moapa Transmission System Project N-76493: Final Environmental Assessment, Prepared for Bureau of Land Management, Las Vegas District. June 22, 2007.
- Steele, R. 2010. Letter Submitted to the BLM Regarding the Confederated Tribes of the Goshute Reservation's List of Culturally Significant Plants and Animals to be Included in the Clark, Lincoln, and White Pine Groundwater Development Project EIS. April 27, 2010.
- Stein, J., J. Heinrich, M. Burrell, T. Slatauski, C. Serway, and J. C. Sjöberg. 2001. Nevada Division of Wildlife Southern Region Native Fish and Amphibian Program Activities Report, January 1, 2000 through December 31, 2000. March 2001.
- Sutter, J. V., M. E. Anderson, K. D. Bunnell, M. C. Canning, A. G. Clark, D. E. Dolsen, and F. P. Howe. 2005. Utah Comprehensive Wildlife Conservation Strategy (CWCS). Publication Number 05-19. Utah Division of Wildlife Resources, Salt Lake City, Utah.
- Tallerico, H. M. and C. A. Crookshanks. 2005. Big Springs Fish Population Inventory Population Survey: Field Trip Report. Nevada Division of Wildlife, Ely, Nevada. 11 pp.

Page 4

Tuttle, P., G. Scoppetone, and D. Withers. 1990. Status and Life History of Pahranagat River Fishes, Completion Report (1990). National Fisheries Research Center, Seattle, Washington, and Nevada Department of Wildlife, Reno, Nevada.

U.S. Fish and Wildlife Service (USFWS). 2010. Endangered and Threatened Wildlife and Plants; 12-month Finding on a Petition to List the Least Chub as Threatened or Endangered. Federal Register 75(119):35398-35424. June 22, 2010.
. 2009. Endangered and Threatened Wildlife and Plants: 90-Day Finding on a Petition to List the Northern Leopard Frog (Lithobates [= <i>Rana</i>] <i>pipiens</i>) in the Western United States as Threatened. Federal Register 74(125):31389-31401. July 1, 2009.
. 2006. Intra-Service Programmatic Biological Opinion for the Proposed Muddy River Memorandum of Agreement Regarding the Groundwater Withdrawal of 16,100 Acre-feet per Year from the Regional Carbonate Aquifer in Coyote Spring Valley and California Wash Basins, and Establish Conservation Measures for the Moapa Dace, Clark County, Nevada. File No. 1-5-05-FW-536.
1999. Endangered and Threatened Wildlife and Plants; Review of Plant and Animal Taxa that are Candidates or Proposed for Listing as Endangered or Threatened; Annual Notice of Findings on Recycled Petitions; Annual Description of Progress on Listing Actions; Proposed Rules. Federal Register 64(205):57534-57547.
. 1998. Recovery Plan for the Aquatic and Riparian Species of Pahranagat Valley. Portland, Oregon. 82 pp.
1995. Recovery Plan for the Rare Aquatic Species of the Muddy River Ecosystem. Portland, Oregon. 60 pp.
1994a. White River Spinedace, <i>Lepidomeda albivallis</i> , Recovery Plan. Portland, Oregon. 45 pp.
1994b. Virgin River Fishes Recovery Plan. Denver, Colorado. 45 pp.
1993a. Big Spring Spinedace, <i>Lepidomeda mollispinis pratensis</i> , Recovery Plan. Portland, Oregon. 42 pp.
. 1993b. Endangered and Threatened Wildlife and Plants; Finding on Petition to List the Spotted Frog. Federal Register 58(87):27260-27263. May 7, 1993.
. 1985a. Endangered and Threatened Wildlife and Plants. Determination of Threatened and Endangered Status and Critical Habitat for the Big Spring Spinedace. Federal Register 50(60):12298-12302. March 28, 1985.
. 1985b. Endangered and Threatened Wildlife and Plants; Final Rule to Determine Endangered Status and Critical Habitat for the White River Springfish and the Hiko White River Springfish. Federal Register 50(188):39123-39128. September 27, 1985.
. 1985c. Endangered and Threatened Wildlife and Plants; Determination of Endangered Status and Designation of Critical Habitat for the White River Spinedace. Federal Register 50(177):37194-37198. September 12, 1985.
1980. Pahrump Killifish Recovery Plan, Dated March 17, 1980. Prepared by the U.S. Fish and Wildlife Service in Cooperation with the Recovery Team Composed of the Following Individuals: J. E. Deacon, University of Nevada, Las Vegas; O. Casey, Bureau of Land Management; H. Gunther, Water and Power Resources Service; J. Radtke, National Park Service; D. Soltz, California State University; and D. Lockard, Nevada Department of Wildlife

U.S. Geological Survey (USGS). 2008. National Hydrography Dataset. Internet website: http://nhd. usgs.gov/. Accessed March 11, 2010.

- Utah Natural Heritage Program (UNHP). 2005. At-Risk Species Element Occurrence Records. Current as of April 12, 2005.
- van der Kamp, G. 1995. The Hydrogeology of Springs in Relation to the Biodiversity of Spring Fauna: A Review. Journal of the Kansas Entomological Society 68(2) Supplement:4-17. Internet website: http://www.jstor.org/stable/25085630. Accessed January 3, 2010.
- Waters, T. F. 1995. Sediment in Streams: Sources, Biological Effects and Control. American Fisheries Society Monograph 7.
- Wildlife Action Plan Team. 2006. Nevada Wildlife Acton Plan. Nevada Department of Wildlife, Reno.
- Winter, T. C. 2007. The Role of Ground Water in Generating Streamflow in Headwater Areas and in Maintaining Base Flow. Journal of the American Water Resources Association 43(1):15-25.

3.8 Land Use

- Bureau of Land Management (BLM). 2008. Ely District Record of Decision and Approved Resource Management Plan. August 2008.
- _____. 1998. Record of Decision for the Approved Las Vegas Resource Management Plan and Final Environmental Impact Statement. Bureau of Land Management (BLM) Las Vegas Field Office. October 1998.
- Bureau of Land Management and Southern Nevada Water Authority (SNWA). 2008. LCCRDA Corridor. Lincoln County Conservation, Recreation, and Development Act Corridor as Provided by BLM Ely and Las Vegas Field Offices, merged with Corridors from the Ely Resource Management Plan/Record of Decision.
- Clark County, Nevada. 2009. Zoning Data. Southern Nevada GIS. Downloadable GIS Data Sets. Internet website: http://gisgate.co.clark.nv.us/gismo/Freedata.htm.
- Lincoln County, Nevada. 2007. Zoning Districts, Lincoln County, adopted on January 22, 1992.
- Southern Nevada Water Authority (SNWA). 2007. Characterization of Current Evapotranspiration. Current Conditions. File Geodatabase Feature Class.
- U.S. Geological Survey (USGS). 2007. Basin and Range Carbonate-rock Aquifer System (BARCAS).

Utah State University. 2004. Provisional Digital Landcover Dataset for the Southwestern United States.

References Section 3.8, Land Use

3.9 Recreation

- Bureau of Land Management (BLM). 2007. Ely Proposed Resource Management Plan/Final Environmental Impact Statement. Ely Field Office, Nevada. November 2007.
- Dickinson, W. 2010. Comments on the Preliminary Draft Environmental Impact Statement. Southern Nevada Water Authority's Clark, Lincoln, White Pine Counties Groundwater Development Project. January 2010.
- Elliott, P. E., D. A. Beck, and D. E. Prudic. 2006. Characterization of Surface-water Resources in the Great Basin National Park Area and their Susceptibility to Ground-water Withdrawals in Adjacent Valleys, White Pine County, Nevada: U.S. Geological Survey Scientific Investigations Report 2006-5099. 156 pp. Internet website: http://pubs.water.usgs.gov/sir2006-5099.
- Nevada Department of Wildlife (NDOW). 2009a. Fish Nevada. Where to Fish Angler Information Guides. Nevada Department of Wildlife. Internet website: http://www.ndow.org/fish/where/waters/index.shtm. Accessed November 20, 2009.
- _____. 2009b. Licenses and Laws License Sale Data. Nevada Department of Wildlife. Internet website: http://www.ndow.org/law/sales/index.shtm. Accessed November 20, 2009.
- _____. 2008. Nevada Department of Wildlife 2008-2009 Big Game Status. Compiled and Edited by: M. Cox, M. Dobel, L. Gilbertson, S. Kimble, K. Lansford, and D. Carter.
- National Park Service (NPS). 2008. Great Basin National Park Cave/Karst System. Internet website: http://www.nps.gov/grba/naturescience/cave.htm. Accessed November 20, 2009.

3.10 Transportation Resources

Nevada Department of Transportation (NDOT). 2008. Annual Traffic Report. Internet website: http://www.nevadadot.com/reports_pubs/traffic_report/2008/. Accessed August 19, 2009.

Southern Nevada Water Authority (SNWA). 2011. Southern Nevada Water Authority – Clark, Lincoln, and White Pine Counties Groundwater Development Project. Conceptual Plan of Development. Prepared for the U.S. Bureau of Land Management, Nevada State Office. April 2011.

3.11 Mineral Resources

- American Geological Institute (AGI). 1997. Dictionary of Mining, Mineral, and Related Terms, Second Edition. Ventura Publishing 3.0. 646 pp.
- Blackett, R. E. and S. I. Wakefield, Compilers. 2002. Geothermal Resources of Utah: A Digital Atlas of Utah's Geothermal Resources, Utah Geological Survey, Open-File Report 311. Internet website: http://ugs.utah.gov/emp/geothermal/geothermal_resources_in_utah.htm. Accessed July 21, 2009.
- Bureau of Land Management (BLM). 2009. Split Estate. Internet website: http://www.blm.gov/wo/st/en/prog/energy/oil_and_gas/best_management_practices/split_estate.html. Updated March 12, 2009. Accessed August 30, 2009.
- Code of Federal Regulations (CFR). 2009. PART 2800–Rights-of-Way under the Federal Land Policy Management Act Subpart 2805–Terms and Conditions of Grants, § 2805.14. Electronic Code of Federal Regulations. Current as of August 27, 2009. Internet website: http://ecfr.gpoaccess.gov/cgi/t/text/text-idx?c=ecfr&sid=521a893649cb661780bbd796396ae778&rgn=div8&view=text&node=43:2.1.1.2.36.5.27.6&idno=4. Accessed August 30, 2009.
- Coolbaugh, M., R. Zehner, C. Kreemer, D. Blackwell, G. Oppliger, D. Sawatzky, G. Blewitt, A. Pancha, M. Richards, C. Helm-Clark, L. Shevenell, G. Raines, G. Johnson, T. Minor, and T. Boyd. 2005. Geothermal Potential Map of the Great Basin Region, Western United States: Nevada Bureau of Mines and Geology Map 151, Scale 1:100,000. Internet website: http://www.nbmg.unr.edu/dox/dox.htm. Accessed July 20, 2009.
- ENSR. 2004a. Mineral Potential Report for the Ely BLM District Resource Management Plan, White Pine, Lincoln, and Northeastern Nye Counties, Nevada. Prepared by ENSR Corporation for the Ely BLM District, Ely, Nevada. April 2004.
- _____. 2004b. Fluid Minerals Potential Report for the Ely District Resource Management Plan. Prepared by ENSR Corporation for the Ely BLM District, Ely, Nevada. March 2004.
- Garside, L. J. and R. H. Hess. 2007. Petroleum Data Map of Nevada. Nevada Bureau of Mines and Geology Map 162, Scale 1:1,000,000.
- Hess, R. H. 2008. Geothermal Energy. <u>In:</u> Nevada Bureau of Mines and Geology. The Nevada Mineral Industry 2007. Nevada Bureau of Mines and Geology Special Publication MI-2007, pp. 142-154. Internet website: http://www.nbmg.unr.edu/dox/dox.htm. Accessed July 20, 2009.
- Nevada Bureau of Mines and Geology (NBMG) and U.S. Geological Survey (USGS). 2009. 2006 Minerals Yearbook-Nevada. The Mineral Industry of Nevada, 2006. Internet website: http://minerals.usgs.gov/minerals/pubs/state/nv.html. Accessed July 20, 2009.
- Nevada Division of Minerals. 2009. Oil, Gas, and Geothermal. Internet website: http://minerals.state.nv.us/prog_ogg.htm. Accessed July 21, 2009.
- Nevada Division of Water Resources. 2011. Water Rights Database Advanced Search (Special Hydrographic Abstract). Internet website: http://water.nv.gov/data/hydrographic/. Accessed April 19, 2011.

Shevenell, L. and L. J. Garside. 2005. Nevada Geothermal Resources. Second Edition. Nevada Bureau of Mines and Geology Map 141, Scale 1:1,000,000. Internet website: http://www.nbmg.unr.edu/dox/dox.htm. Accessed July 20, 2009.

- Smith, M. R. and M. R. Milligan. 1999. Metalliferous Resources of Utah. Utah Geological Survey. Public Information Series #57. Internet website: http://ugs.utah.gov/utahgeo/rockmineral/index.htm. Accessed July 20, 2009.
- U.S. Geological Survey (USGS). 2005. Assessment of Undiscovered Oil and Gas Resources of the Eastern Great Basin Province, 2005. United States Geological Survey Fact Sheet FS-2005-3053.
- Utah Geological Survey and U.S. Geological Survey (UGS-USGS). 2009. 2006 Minerals Yearbook-Utah. The Mineral Industry of Utah, 2006. Internet website: http://minerals.usgs.gov/minerals/pubs/state/ut.html. Accessed July 21, 2009.

3.12 Rangelands and Grazing

BIO-WEST, Inc. 2007. Ecological Evaluation of Selected Aquatic Ecosystems in the Biological Resources Study Area for the Southern Nevada Water Authority's Proposed Clark, Lincoln, and White Pine Counties Groundwater Development Project. Las Vegas. Final Report Volumes 1 and 2.

Bureau of Land Management (BLM). 2007. Ely Proposed Resource Management Plan/Final Environmental Impact Statement. Ely Field Office, Nevada. November 2007.

Hoover, C. 2009. Personal Communication with C. Dunne, AECOM. August 20, 2009.

3.13 Wild Horse and Burro Herd Management Areas

Bureau of Land Management (BLM). 2009. Bureau of Land Management, Utah Fillmore Field Office. Internet website Fillmore's Wild Horses Internet website: http://www.blm.gov/ut/st/en/fo/fillmore/wild_horses_and_burros.html Accessed December 12, 2009.
2008. Ely District Record of Decision and Approved Resource Management Plan. August 2008.
2007. Ely Proposed Resource Management Plan/Final Environmental Impact Statement. Ely Field Office, Nevada November 2007.
Hansen, K. 2009. Personal Communication with C. Dunne, AECOM. Wild Horses. September 3, 2009.

Hoover, C. 2009. Personal Communication with C. Dunne, AECOM. Rangeland and Livestock Grazing. August 20, 2009.

Southern Nevada Water Authority (SNWA). 2011. Southern Nevada Water Authority – Clark, Lincoln, and White Pine Counties Groundwater Development Project. Conceptual Plan of Development. Prepared for the U.S. Bureau of Land Management, Nevada State Office. April 2011.

3.14 Special Designations and Lands with Wilderness Characteristics

Bureau of Land Management (BLM). 2008. Ely District Record of Decision and Approved Resource Management Plan. August 2008.

_____. 1998. Record of Decision for the Approved Las Vegas Resource Management Plan and Final Environmental Impact Statement. October 1998.

U.S. Fish and Wildlife Service (USFWS). 2009. Desert National Wildlife Refuge Complex, Pacific Southwest Region. Internet website: http://www.fws.gov/desertcomplex/desertrange/index.htm. Accessed November 10, 2009.

3.15 Visual Resources

Bureau of Land Management (BLM). 2011a. Las Vegas Field Office Visual Resource Inventory.
2011b. Ely Field Office Visual Resource Inventory.
2010. Final Environmental Impact Statement for the ON-Line Project. Internet website: http://www.blm.go nv/st/en/fo/ely_field_office/blm_programs/energy/on_line_transmission.html. Accessed March 25, 2011.
2008. Ely District Record of Decision and Approved Resource Management Plan. BLM Ely Field Offic Nevada.
1998. Proposed Las Vegas Resource Management Plan and Final Environmental Impact Statement. Volumes and II. May 1998.
1986a. Visual Resource Inventory. BLM Manual Handbook 8410-1.
1986b. Visual Resource Contrast Rating. BLM Manual Handbook 8431-1.
Fenneman, N. M. 1931. Physiography of Western United States. McGraw-Hill.
Great Basin Heritage Area Partnership. 2011. Welcome to Great Basin National Heritage Area. Internet websit www.greatbasinheritage.org/index.html. Accessed March 16, 2011.
National Parks Conservation Association (NPCA). 2009. Great Basin National Park: A Resource Assessment. International Parks: http://www.npca.org/stateoftheparks/great_basin/GRBA-Web.pdf. Accessed October 1, 2009.
U.S. Forest Service. 1974. National Forest Landscape Management, Volume 2, Chapter 1. The Visual Management System.
National Park Service (NPS). 2007. Value and Beauty in Great Basin National Park's Night Sky. The Midden: To Resource Management Newsletter of Great Basin National Park. Fall/Winter 2007. By T. Gallawa R. N. Olsen, and D. M. Mitchell, Economics Department of Missouri State University. National Park Service Washington, D.C.
2006. Management Policies 2006: The Guide to Managing the National Park System. Internet websit http://www.nps.gov/policy/mp/policities.html#_Toc157232746. Washington, D.C. Accessed August 24, 200
1992. Great Basin National Park Final General Management Plan. Great Basin National Park, Nevada. U. Department of the Interior; NPS.
1986. Great Basin National Park Act of 1986. http://www.nps.gov/grba/parkmgmt/great-basin-national-paract-of-1986.htm. Accessed October 1, 2009.
Nevada Department of Transportation (NDOT). 2009. Nevada's Scenic Byways. Nevada Department Transportation. Internet website: http://www.nevadadot.com. Accessed October 1, 2009.

Southern Nevada Water Authority (SNWA). 2011. Southern Nevada Water Authority – Clark, Lincoln, and White Pine Counties Groundwater Development Project. Conceptual Plan of Development. Prepared for the U.S. Bureau of Land Management, Nevada State Office. April 2011.

3.16 Cultural Resources

- Aikens, C. M. and D. B. Madsen. 1986. Prehistory of the Eastern Area. Pages 149-160 <u>In</u>: Great Basin. W. L. d'Azevedo, Editor. Handbook of North American Indians, Volume 11. W. G. Sturtevant, General Editor. Smithsonian Institution, Washington, D.C.
- Allison, J. A. 2000. Craft Specialization and Exchange in Small-scale Societies A Virgin Anasazi Case Study. Unpublished Ph.D. Dissertation, Arizona State University.
- Baldrica, A. M. 2003. Nevada Comprehensive Preservation Plan 2003. State Historic Preservation Office. Carson City, Nevada.
- Beck, C. and G. T. Jones. 1988. Western Pluvial Lakes Tradition Occupation in Butte Valley, Eastern Nevada. <u>In</u>: Ely Proposed Resource Management Plan/Final Environmental Impact Statement. Ely Field Office, Nevada. November 2007.
- d'Azevedo, W. L. 1986. Handbook of North American Indians: Volume 11, Great Basin. W. C. Sturtevant, General Editor. Smithsonian Institution, Washington, D.C.
- Franzwa, G. M. and J. G. Petersen. 2004. The Lincoln Highway: Nevada, Volume 5. <u>In</u>: Class I Cultural Resources Inventory for the Southern Nevada Water Authority Clark, Lincoln, and White Pine Counties Groundwater Development Project, Nevada. ICF Jones & Stokes. The Patrice Press. Tucson, Arizona. November 2008.
- Grayson, D. K. 1993. The Desert's Past: A Natural Prehistory of the Great Basin. Smithsonian Institution Press, Washington, D.C. and London.
- Hulse, J. W. 1971. Lincoln County, Nevada, 1846-1909: History of a Mining Region. Reno, Nevada, University of Nevada Press.
- Jones & Stokes. 2008. Draft Class I Cultural Resources Inventory for the Southern Nevada Water Authority Clark, Lincoln, and White Pine Counties Groundwater Development Project, Nevada. (J&S 06996.06). Sacramento, California. Prepared for Southern Nevada Water Authority, Las Vegas, Nevada. February 2008.
- Lyneis, M. M. 1996. <u>In</u>: Class I Cultural Resources Inventory for the Southern Nevada Water Authority Clark, Lincoln, and White Pine Counties Groundwater Development Project, Nevada. ICF Jones & Stokes. November 2008.
- _____. 1995. The Virgin Anasazi: Far Western Puebloans. Journal of World Prehistory.
- ______. 1982. Prehistoric Southern Nevada Study Units. <u>In:</u> An Archaeological Element for the Nevada Historic Preservation Plan. Prepared for Nevada Division of Historic Preservation and Archaeology Project Number 230-0580.
- Lyneis, M. M., and K. Hays-Gilpin. 2008. Prehistoric Pueblo Pottery North and West of the Colorado River: Museum of Northern Arizona Ceramic Conference. Pottery Southwest.
- Marwitt, J. P. 1986. Fremont Cultures. Handbook of North American Indians, Great Basin. Volume 11:161-172. W. L. d'Azevedo, Editor. Smithsonian Institution, Washington, D.C.
- McBride, T. 2002. Exploration and Early Settlement in Nevada: Historic Context. Nevada State Historic Preservation Office. Available through the Nevada State Office of Historic Preservation. Internet website: http://dmla.clan.lib.nv.us/docs/shpo/contexts.htm. Accessed October 19, 2007.

National Park Service (NPS). 1991. National Register Bulletin 15. How to Apply the National Register Criteria for Evaluation. Date of Publication 1990; Revised 1991.

Paher, S. W. 1970. Nevada Ghost Towns & Mining Camps. Howell-North Books. Berkeley, California.

3.17 Native American Traditional Values

- Allen, W. R. 2008. The National Congress of American Indians Resolution REN-08-017 Titled: Opposing the Southern Nevada Water Authority Water Pumping Proposal. W. R. Allen, Recording Secretary. 2008 Mid-year Session of the National Congress of American Indians. June 1-4, 2008.
- Bureau of Land Management (BLM). 2010. Clark, Lincoln, and White Pine Counties Groundwater Development Project, Final Ethnographic Assessment. Bureau of Land Management's Nevada State Office, Reno, Nevada. December 2010.
- Crum, B., R. Hart, N. Nagle, W. Holmes, L. Piffero, M. L. Moyle, L. Pete, D. Conklin, R. J. Eben, and M. R. Kane. 1976. Newe: Western Shoshone History Inter-Tribal Council of Nevada, Reno. <u>In</u>: Clark, Lincoln, and White Pine Counties Groundwater Development Project, Final Ethnographic Assessment. Bureau of Land Management's Nevada State Office, Reno, Nevada. December 2010.
- Defa, D. 2000. The Goshute Indians of Utah. In A History of Utah's American Indians. Edited by F. S. Cuch. Utah State Division of Indian Affairs/Utah State Division of History, Salt Lake City.
- Driver, H. E. 1937. Culture Element Distributions, VI: Southern Sierra Nevada. University of California Anthropological Records 1(2):53-154. Berkeley.
- Egan. F. 1917. Pioneering the West, 1846 to 1878. W. M. Egan, Editor. Howard R. Egan Estate, Richmond, Utah. <u>In:</u> Clark, Lincoln, and White Pine Counties Groundwater Development Project. Final Ethnographic Assessment. Bureau of Land Management's Nevada State Office, Reno, Nevada. December 2010.
- Fremont, J. C. 1845. Report on the Exploring Expedition to the Rocky Mountains in the Year 1842 and to Oregon and Northern California in the Years 1843-1844. Gales and Seaton, Washington, D.C.
- Haarklau, L. 1999. Primary Ethnographic Literature Research on Native American Uses on the Nellis Air Force Base and Range. U.S. Air Force Command, Nellis Air Force Base, Nevada. <u>In</u>: Clark, Lincoln, and White Pine Counties Groundwater Development Project, Final Ethnographic Assessment. Bureau of Land Management's Nevada State Office, Reno, Nevada. December 2010.
- Inter-Tribal Council of Nevada (ITCN). 1976. Nuwuvi: A Southern Paiute History. Inter-Tribal Council of Nevada, Reno.
- Jensen, A. 1926. History of Las Vegas Mission. <u>In:</u> Nevada State Historical Society Papers, 1925-1926, pp. 119-284. Nevada State Historical Society, Reno
- Kelly, I. T. 1976. Southern Paiute Ethnography. <u>In:</u> Paiute Indians II, Compiled and Edited by D. A. Horr. Garland Publishing Inc., New York. Pages 11-223. Reprinted from 1964.
- _____. 1964. Southern Paiute Ethnography. <u>In:</u> Paiute Indians II, Compiled and Edited by D. A. Horr, pp. 11-223. Garland Publishing Inc., New York.
- Kelly, I. T., and C. S. Fowler. 1986. Southern Paiute. <u>In:</u> Great Basin, edited by Warren L. d'Azevedo, pp. 368-397. Handbook of North American Indians, Volume 11, W. C. Sturtevant, General Editor. Smithsonian Institution, Washington, D.C.

Laird, C. 1976. The Chemehuevis. Malki Museum Press, Banning, California. <u>In</u>: Clark, Lincoln, and White Pine Counties Groundwater Development Project, Final Ethnographic Assessment. Bureau of Land Management's Nevada State Office, Reno, Nevada. December 2010.

- Lockwood, D. W. 1872. Appendix A. Report of Daniel W. Lockwood, First Lieutenant of Engineers. In Preliminary Report Concerning Explorations and Surveys Principally in Nevada and Arizona, Edited by G. M. Wheeler, pp. 62-76. Government Printing Office, Washington.
- Lyle, D. A. 1872. Appendix B. Report of Second Lieutenant D. A. Lyle, Second United States Artillery. <u>In:</u> Preliminary Report Concerning Explorations and Surveys Principally in Nevada and Arizona, edited by George M. Wheeler, pp. 76-90. Government Printing Office, Washington, D.C.
- Madsen, D. B., and D. Rhode. 1994. Across the West: Human Population Movement and the Expansion of the Numa. University of Utah Press, Salt Lake City.
- Martineau, L. 1992. Southern Paiutes: Legends, Lore, Language and Lineage. KC Publications, Las Vegas, Nevada. <u>In:</u> Clark, Lincoln, and White Pine Counties Groundwater Development Project, Final Ethnographic Assessment. Bureau of Land Management's Nevada State Office, Reno, Nevada. December 2010.
- National Park Service (NPS). 1995. National Register Bulletin 15: How to Apply the National Register Criteria for Evaluation. Revised, First Published in 1990. National Park Service Interagency Resources Division, National Register Branch, Washington D.C.
- Nickens, P. R. 1984. The Human Skeletal Remains. A Brief Ethno-Historical Overview of the Uintah Ute and an Overview of Ethnographic and Archaeological Data for Ute Burial Practices. In A Nineteenth Century Ute Burial from Northeast Utah, Edited by R. E. Fike and H. B. Phillips, pp, 93-120. Utah Bureau of Land Management Cultural Resource Series No. 16. Salt Lake City.
- Parker, P. L., and T. F. King. 1998. Guidelines for Evaluating and Documenting Traditional Cultural Properties. National Register Bulletin 38. National Park Service, Interagency Resources Division.
- Powell, J. W. and G. W. Ingalls. 1873. Report of J. W. Powell and G. W. Ingalls, Special Commissioners to Enumerate Indians in Nevada and Adjacent Places. <u>In:</u> Annual Report of the Commissioner of Indian Affairs (ARCIA) to the Secretary of the Interior for the Year 1873, pp. 41-49. Government Printing Office, Washington D.C.
- Powers, S. 1877. Centennial Mission to the Indians of Western Nevada and California. <u>In</u>: Annual Report of the Smithsonian Institution for 1876, pp. 449-460.
- Sanchez, V. M. 2010. Resolution No. 2010-D-6 Submitted to the BLM by the Duckwater Shoshone Tribe. Signed by the Chairman of the Tribal Council of the Duckwater Shoshone Tribe on January 2010 and Received by the BLM on February 8, 2010.
- Simpson, J. H. 1983. Report of Explorations across the Great Basin of the Territory of Utah for a Direct Wagon-route from Camp Floyd to Genoa, in Carson Valley, in 1859. Reprint, Originally Published in 1876. University of Nevada Press, Reno.
- Steele, R. 2010a. Resolution No. 10-G-24 Submitted to the BLM by the Confederated Tribes of the Goshute Reservation. Signed by the Chairman of the Goshute Business Council for the Confederated Tribes of the Goshute Reservation on April 2, 2010.

- _____. 2010a. Resolution of the Governing Body of the Confederated Tribes of the Goshute Reservation (Resolution No. 10-G-05). January 21, 2010.
- Steele, R. 2006. Resolution of the Governing Body of the Confederated Tribes of the Goshute Reservation. Resolution No. 06-G-39 Sent to D. Crawford, Executive Director of the Inter-Tribal Council of Nevada, in Opposition of the Proposed Southern Nevada Water Authority Groundwater Development Project. July 26, 2006.
- Steward, J. H. 1941. Culture Element Distributions, XIII: Nevada Shoshone. University of California Anthropological Records 8(3):263-392.
- _____. 1940. Native Cultures of the Intermontane (Great Basin) Area. <u>In:</u> Essays in Historical Anthropology of North America. Published in Honor of John R. Swanton, pp. 445-502. Smithsonian Miscellaneous Collections 100. Washington, D.C.
- ______. 1938. Basin-Plateau Aboriginal Sociopolitical Groups. Reprint in 1997, University of Utah Press, Salt Lake City. Smithsonian Institution Bureau of American Ethnology Bulletin 120. U.S. Government Printing Office, Washington, D.C.
- Stewart, O. C. 1980. Temoke Band of Shoshone and the Oasis Concept. Nevada Historical Society Quarterly 25(3):246-261.
- Thomas, D. H., L. S. A. Pendleton, and S. C. Cappanari. 1986. Western Shoshone. In Handbook of North American Indians, Volume 11, Great Basin. W. d'Azevedo, Editor. Smithsonian Institution. Washington, D.C.
- Woods Cultural Research, LLC (Woods). 2003. Ely RMP/EIS Ethnographic Studies Technical Report. Prepared for the Bureau of Land Management. November 2003.

3.18 Socioeconomics and Environmental Justice

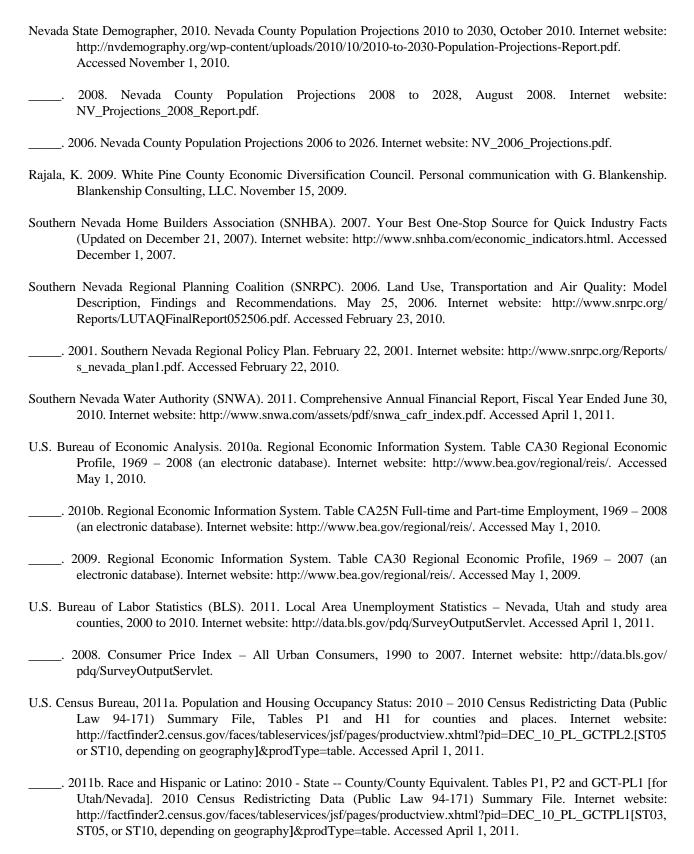
- American MedFlight. 2011. American MedFlight Inc. 24 Hour Critical Care Air Transport, Company Description. Internet website: http://www.americanmedflight.com. Accessed April 5, 2011.
- Anderson, G. 2007. Member of the EskDale community. Personal communication with R. Dutton and G. Blankenship.
- Benchmark Maps. 2006. Utah Road and Recreation Atlas. Medford, Oregon.
- BrightSource Energy. 2009. Brightsource Energy and Coyote Springs Land Company Expand Land Agreement. September 22, 2009. Internet website: http://www.brightsourceenergy.com/images/uploads/press_releases/brightsource_energy_reaches_private.pdf. Accessed April 1, 2011.
- Clark County. 2008a. Department of Comprehensive Planning. Clark County, Nevada 2008 Population Estimates, By Place, July 1, 2008. November 2008. Internet website: http://www.clarkcountynv.gov/Depts/comprehensive_planning/demographics/Documents/2008_PlacePopulation_clarkcounty.pdf. Accessed April 1, 2009.
- ______. 2008b. Clark County Comprehensive Plan. Internet website: http://www.clarkcountynv.gov/depts/comprehensive_planning/advanced_planning/pages/comprehensiveplan.aspx. Accessed February 1, 2010.
- _____. 2007. Clark County Population Element Full Report, Accepted by the Clark County Planning Commission April 3, 2007. Internet website: http://www.accessclarkcounty.com/depts/comprehensive_planning/compplanelements/documents/finalPopElement0507.pdf. Accessed February 23, 2010.
- _____. 2006. Conservation Element Accepted by the Clark County Planning Commission, November 7, 2006. Internet website: http://www.accessclarkcounty.com/depts/comprehensive_planning/compplanelements/pages/conservation_element_introduction.aspx. Accessed February 24, 2010.
- Clark County Fire Department. 2007. Our Department, Fire Stations, Rural Stations Map and ISO Insurance Ratings. Internet website: http://fire.co.clark.nv.us/S(4202owajfk45iz55sq504v45))/Rural.aspx. Accessed November 1, 2007.
- Confederated Tribes of the Goshute. 2010. Confederated Tribes of the Goshute Indian Reservation at Ibapah, Utah. Internet website. http://www.goshutetribe.com/. Accessed March 1, 2010.
- Council on Environmental Quality (CEQ). 1997. Environmental Justice Guidance under the National Environmental Policy Act. December 10, 1997.
- Coyote Springs Land Company. 2009. Coyote Springs Renewable Ventures TM Solar Opportunities in Southern Nevada, USA. Internet website: http://www.coyotesprings.com/solar/index.html. Accessed April 1, 2010.
- Economicrot. 2007. Las Vegas Housing Bubble Update December 1, 2007. Internet website: http://economicrot. blogspot.com/2007/12/las-vegas-housing-bubble-update.html. Accessed December 1, 2007.
- EskDale Dairy. 2007. About EskDale Dairy. Internet website: http://eskdaledairy.com. Accessed October 1, 2007.
- Fire Departments Net. 2007. Fire Departments by State Mesquite, Snake Valley, Ely, Panaca, Pioche, Spring Creek, Garrison. Internet website: http://www.firedepartments.net/[State]/[Dept.]/[Dept.]FireDept.html.

General Services Administration (GSA). 2005. Federal Real Property Profile as of September 30, 2004 and May 12, 2005. Internet website: http://www.gsa.gov/graphics/ogp/Annual_Report__FY2004_Final_R2M-n11_0Z5RDZ-i34K-

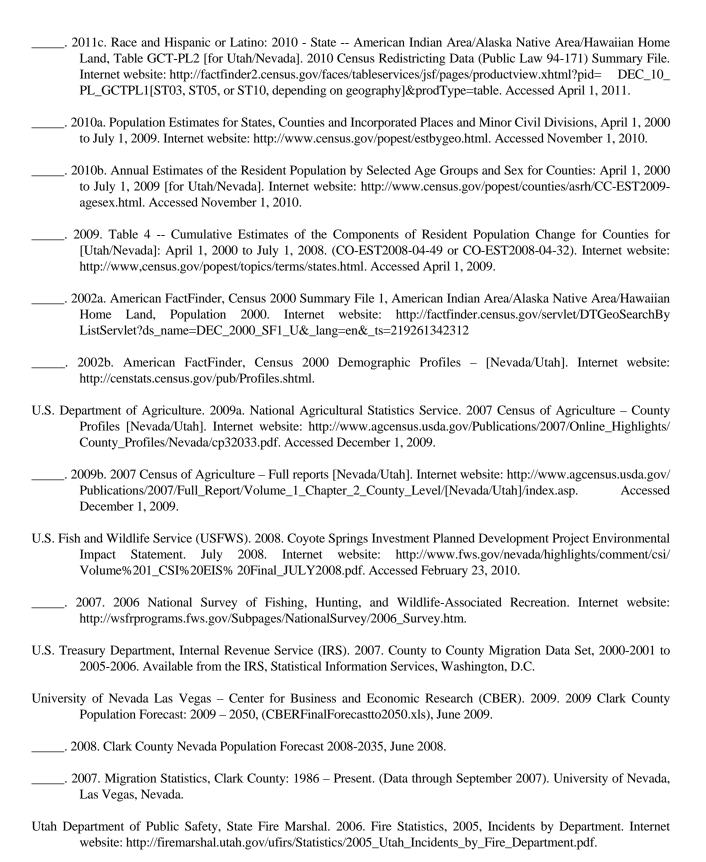
- Hobbs, Ong & Associates. 2004. The Impact of a Growth Interruption in Southern Nevada. February 2004.
- In Business Las Vegas. 2007. Real Estate and Development Data point to Workplace Housing Shortage in 2006, by website: http://www.inbusinesslasvegas.com/2007/12/14/realdev.html. B. Wargo. Internet December 1, 2007.
- Las Vegas Convention and Visitors Authority (LVCVA). 2011a. Visitor Statistics Year-end Summaries for 2007 through 2010. Internet website: http://www.lvcva.com/getfile/624/ES-YTD[year].pdf. Accessed Multiple Dates 2009 through 2011.
- 2011b. Historical Visitation Statistics, 1970–2010. Internet website: http://www.lvcva.com/getfile/80/ Historical%201970%20to%202010.pdf. Accessed April 1, 2011.
- 2007a. Visitor Statistics, 2006 Las Vegas Year-to-Date Executive Summary. Internet website: http://www.lvcva.com/getfile/ES-YTD2006.pdf?fileID=246.
- 2007b. Historical Visitation Statistics, 1970–2006. Internet website: http://www.lvcva.com/getfile/80/ Historical%201970%20to%202006.pdf?fileID=80. Accessed November 1, 2007.
- Construction Bulletin, June 2009. ConstructionBulletinJune2009.pdf. Internet website: http://www.lvcva.com/. Accessed August 1, 2009.
- Las Vegas Metropolitan Police Department. 2006. Annual Report, Fiscal Year 2005/2006. Internet website: http://www.lvmpd.com/. Accessed October 1, 2007.
- Las Vegas Review Journal. 2007. Help Wanted in Las Vegas Gaming Companies Face Dearth of Workers when New Resorts Open, by A. Knightly. Internet website: http://www.lvrj.com/business/10849411.html. Accessed January 1, 2008.
- Lincoln County. 2007a. Master Plan for Lincoln County Nevada. Adopted September 24, 2007. Internet website: http://www.lincolncountynv.org/planning/Master_Plan_09-07.pdf. Accessed February 22, 2010.
- 2007b. Toquop Township Planned Unit Development Ordinance. Internet website: http://www.lincolncountynv.org/planning/Toquop_PUD_Code.pdf. Accessed June 1, 2010.
- 2006. Coyote Springs Planning Unit Development Code. Internet website: http://www.lincolncountynv. org/planning/Coyote Springs PUD Code.pdf. Accessed June 10, 2010.
- 2005. Lincoln County Development Code. Internet website: http://www.lincolncountynv.org/planning/ Lincoln Development Code.pdf. Accessed June 10, 2010.
- _____. 1996. Lincoln County Public Land Management and Use Plan, LC_Public_Land_Plan-1996.pdf.
- Lincoln County Chamber of Commerce. 2007. A History and Description of the County and Local Communities pages on the Chamber's internet site. Internet website: http://www.lincolncountynevada.com/.

LightPlanet.com. 2007. LightPlanet – Mormonism, Bishop's Storehouse. Internet website: http://www.lightplanet.com/Mormons/daily/welfare/index.htm.

- Metropolitan Research Association. 2007. 2007 Las Vegas Perspective. Las Vegas, Nevada.
- Moapa Band of Paiutes. 2010. The Moapa Band of Paiute. Internet website. http://www.moapapaiutes.com/about_us.htm.
- National Park Service (NPS). 2011. Public Use Statistics Office. Recreational Visitors to Great Basin National Park., 1934 to 2010. Internet website: http://www.nature.nps.gov/stats/park.cfm. Accessed March 1, 2011.
- _____. 2007. Public Use Statistics Office. Visitation Statistics, NPS Visitation Database Reports, Park by Month, 1976–2006, Great Basin National Park. Internet website: http://www2.nature.nps.gov/stats/. Accessed December 1, 2007.
- _____. 1997. National NAGPRA Indian Reservations in the Continental United States Map and Map Index. Internet websites: http://www.nps.gov/history/nagpra/DOCUMENTS/ResMapIndex.htm and http://www.nps.gov/history/nagpra/DOCUMENTS/RESERV.PDF. Accessed January 1, 2008.
- Nevada Department of Administration, Division of Budget and Planning, 2007. Local Government Reports (on-line repository of reports). Internet website: http://budget.state.nv.us/nv_taxpayer_rpt/local_reports_by_county_2010.htm. Accessed November 1, 2007.
- Nevada Department of Public Safety, Nevada Highway Patrol. No Date. Overview of Commands, Substations and Staffing. Internet website: http://nhp.nv.gov/index.shtml. Accessed October 1, 2007.
- Nevada Commission on Tourism. 2007. Place to Stay in Nevada. (on-line searchable database). Internet website: http://travelnevada.com/content.aspx?ID=85. Accessed November 1, 2011.
- Nevada Department of Education. 2007. Fall Enrollment Counts Nevada Public Schools 2007-2008 School Year. FAX Report from W. Skibinski to R. Dutton. December 2007.
- _____. 2006. Nevada Department of Education, Administrative and Fiscal Services, Research Bulletins. Internet website: http://www.doe.nv.gov/resources/researchbulletins.html. Accessed December 1, 2007.
- Nevada Department of Taxation. 2010. 2009-2010 Statistical Analysis of the Roll REVISED. Internet website: http://tax.state.nv.us/DOAS_FORMS/LA%20SAR%2009-10%20Revised.pdf. April 1, 2011.
- Nevada Department of Transportation. 2007a. 2007-2008 Official Highway Map.
- _____. 2007b. 2007 Annual Traffic Report. Internet website: http://www.nevadadot.com/uploadedFiles/2007[County].pdf.
- Nevada Division of State Parks. 2011. Annual Visitation Summary, by Park, 2009 and 2010. Unpublished electronic reports provided to R. Dutton by M. Hudson and J. Elwood. Carson City, Nevada. April 2011.
- _____. 2008. Visitation at Nevada State Parks, Annual 1996 to 2006 and Monthly 1999 to 2007. Unpublished electronic reports provided to R. Dutton by M. Hudson and J. Elwood. Carson City, Nevada.
- Nevada Governor's Task Force on Tax Policy in Nevada. 2002. Analysis of Fiscal Policy in Nevada. Internet website: http://leg.state.nv.us/71st/Interim/Studies/TaxPolicy/FinalReport/TaxTaskForcehomepage.cfm.



Page 4 References



Utah Governor's Office of Planning and Budget (UGOPB). 2008. 2008 Baseline Projections. ProjectionSummary.xls. Internet website: http://www.governor.utah.gov/dea/projections.html.

- Utah Office of the State Auditor, Local Government Division. 2007. Utah's Local Governments' Report Local District & Other (on line repository of reports). Internet website: http://www.sao.state.ut.us/lgReports.html. Accessed in 2007.
- Utah Office of Tourism, Governor's Office of Economic Development, 2007. Utah Lodging (on-line searchable database). Internet website: http://utah.com/lodging/result0.htm. Accessed November 1, 2007.
- Utah State Office of Education. 2007a. Utah State Educational Directory, 2007 to 2008. 2007EducationalDirectory.pdf. Internet website: http://www.schools.utah.gov/default/Directory.pdf.
- ______. 2007b. School Finance and Statistics. Fall Enrollment Counts, Utah Public Schools 2007-2008. Electronic data file from S. Ford to R. Dutton, December 2007.
- Utah State Tax Commission. 2010. Property Tax Division. Annual Statistical Reports. Internet website: http://propertytax.utah.gov/finalannualstats/[Year]annual.pdf. Accessed April 1, 2011.
- White Pine County Chamber of Commerce and White Pine County Tourism and Recreation Board. 2007. Listing of Area Accommodations (on-line directory). Internet website: http://elynevada.net/Level2/hotels _&_motels.htm. Accessed November 1, 2007.
- Zillow.com. 2011. Las Vegas Home Prices and Home Values Median Sales Prices and Percentage rate of home foreclosures by month graphs covering the period 1/2002 to 1/2011. Internet website: http://www.zillow.com/local-info/NV-Las-Vegas-home-value/r_18959/. Accessed March 1, 2011.

3.19 Public Safety and Health

- Agency for Toxic Substances and Disease Registry (ATSDR). 2002. ToxFAQs for Calcium Hypochlorite/Sodium Hypochlorite. Internet website: http://www.atsdr.cdc.gov/tfacts184.html. Accessed August 28, 2009.
- American Society of Civil Engineers (ASCE). 2009. Report Card for American Infrastructure. Internet website: http://www.infrastructurereportcard.org/fact-sheet/drinking-water. Accessed December 7, 2009.
- California Department of Transportation (CALTRANS) and United States Department of Agriculture Forest Service.

 1987. Draft Environmental Impact Report/Environmental Impact Statement for the Angeles Pipeline Project.

 Prepared for California Department of Transportation and USDA Forest Service. Prepared by ERT, Newbury Park, California.
- CSBP. 2008. Material Safety Data Sheet. Fluorosilicic Acid. Internet website: http://www.google.com/search? hl=en&q=Hydrofluosilicic+acid+fate+in+environment&btnG=Search&aq=f&oq=&aqi. Accessed August 28, 2009.
- Federal Transit Administration (FTA). 2006. Transit Noise and Vibration Impact Assessment. Prepared for Federal Transit Administration, Office of Planning and Environment, Washington, D.C. Prepared by: Harris Miller Miller & Hanson, Inc. Burlington, Massachusetts. May 2006.
- Minnesota Pollution Control Agency (MPCA). 1999. A Guide to Noise Control in Minnesota. Acoustical Properties, Measurement, Analysis, Regulation.
- Nevada Division of Environmental Protection, (NDEP). 2009a. Leaking Underground Storage Tanks (LUST), Bureau of Corrective Actions, Active Cases, April 6, 2009. Internet website: http://ndep.nv.gov/bca/data.htm. Accessed July 29, 2009.
- _____. 2009b. Leaking Underground Storage Tanks (LUST), Bureau of Corrective Actions, Confirmed Release Cases Closed between January 1, 1990 to April 6, 2009. Internet website: http://ndep.nv.gov/bca/data.htm. Accessed July 29, 2009.
- Schaefer, D. H., S. A. Thiros, and M. R. Rosen. 2005. Ground-water Quality in the Carbonate-rock Aquifer of the Great Basin, Nevada and Utah, 2003. U.S. Geological Survey Scientific Investigations Report 2005-5232. 41 pp.
- Southern Nevada Water Authority (SNWA). 2011. Southern Nevada Water Authority Clark, Lincoln, and White Pine Counties Groundwater Development Project. Conceptual Plan of Development. Prepared for the U.S. Bureau of Land Management, Nevada State Office. April 2011.
- The Cadmus Group, Inc. 2004. Investigation of Potential Environmental Impacts due to the use of Phosphate-based Corrosion Inhibitors in the District of Columbia, July 22, 2004 rev. Prepared for: George Rizzo, Work Assignment Manager U.S. Environmental Protection Agency Region III 1650 Arch Street Philadelphia, Pennsylvania, Contract Number EPA 68-C-02-069 Work Assignment Number 1-47.
- U.S. Environmental Protection Agency (USEPA). 2009a. Superfund (CERCLIS). Internet website: http://www.epa.gov/enviro/ html/cerclis/cerclis_query.html. Accessed July 30, 2009.
- _____. 2009b. Enforcement and Compliance History (ECHO). Internet website: http://www.epa-echo.gov.echo/compliance_report.html. Updated July 7, 2009. Accessed July 29, 2009.

2009c. Envirofacts Data War July 30, 2009. Accessed Jul	ehouse. Internet website: http://oaspub.epa.gov/enviro/ef_home2.facility. Updated y 30, 2009.
	of Environmental noise Requisite to Protect Public Health and Welfare with a y. Prepared by the U.S. Environmental Protection Agency, Office of Noise rch 1974.
	lidated List of Chemicals Subject to the Emergency Planning and Community and Section 112(r) of the Clean Air Act. www.epa.gov/ceppo.
2006b. Resource Conservation	n and Recovery Act (RCRA) Orientation Manual 2006.

3.20 Monitoring and Mitigation Summary

Haynes, M. 2009. InSAR Basics. NPA Fugro, Ltd. Originally published in the November 1999 Edition of Mapping Awareness. Internet website: http://www.npagroup.com/insar/whatisinsar/insar.htm#subsidence. Accessed October 28, 2009.

- Southern Nevada Water Authority (SNWA). 2009. Spring Valley Hydrologic Monitoring and Mitigation Plan (Hydrographic Area 184). Approved by the Nevada State Engineer to Fulfill Requirements of Ruling #5726. February 9, 2009.
- Swadley, W. C. 1995. Maps Showing Modern Fissures and Quaternary Faults in the Dry Lake Valley Area, Lincoln County, Nevada. U.S. Geological Survey Miscellaneous Investigations Series Map I-2501, Scale 1:50,000.

References Section 3.20, Monitoring and Mitigation Summary

GLOSSARY

A-weighted scale (dBA). The most commonly used frequency weighting measure; simulates human sound perception and correlates well with human perception of the annoying aspects of noise.

Access. The physical ability to have legal ingress to and egress from public lands via public roads or on routes having public easements.

Accommodation (Wildlife). An adaptation or adjustment. Wildlife exhibits accommodation behavior in response to changes in habitat or other disturbance such as increased human presence and activity.

Acoustic Survey. A technique to identify presence of bat species, which utilizes specialized detecting equipment to record bat calls.

Acre-foot/acre-feet. A unit for measuring the volume of water equal to the quantity of water required to cover 1 acre to a depth of 1 foot and is equal to 43,560 cubic feet or 325,851 gallons. The term is commonly used in measuring volumes of water used or stored.

Adaptive Management. A process for continually improving management policies and practices by learning from outcomes of operation programs and new scientific information.

Adversely Affect. To impact negatively; cause harm or reduction, to diminish positive qualities, or to exacerbate negative qualities.

Albedo. A measure of how strongly a surface reflects light from light sources such as the Sun. It is therefore a more specific form of the term reflectivity. Albedo is defined as the ratio of total-reflected radiation to incident radiation. A high albedo is typical of bright surfaces, such as snow. A low albedo is typical of dark surfaces, such as the open ocean.

Alluvial Fans. A fan-shaped deposit of generally coarse material that is created where a stream flows out of the mountains and onto the valley floor. The material may be covered by vegetation.

Alluvium. Material deposited on the land by water, such as gravel, sand, silt, or clay.

Alpine Tarn. A high mountain lake or pool, formed in a bowl-shape at the head of a glacier.

Ambient. The environment as it exists at the point of measurement and against which changes or impacts are measured.

Amenity. A feature which adds to the value of the property or area from the perspective of property owners, guests, tourists, or other visitors to an area.

Amphibian. A class of cold-blooded animals that typically develop from a juvenile water-breathing form to an adult airbreathing form.

Ancillary Facilities. Areas required to support the main focus of construction or use, such as yards, stations, andaccess roads.

Angling, Angler. Fishing, a person who fishes using a hook and line.

Animal Unit. A metric defined for the purpose of measure grazing capacity, consisting of any of the following; one cow, one cow/calf pair, one horse, or five sheep.

Animal Unit Month. The forage needed to support 1 animal unit (see above) for 1 month. Approximately 800 pounds of forage.

Applicant–Committed Environmental Protection Measures. Actions agreed to in advance of project initiation by the proponent; designed to protect resources.

Appropriate Management Level. The optimum number of wild horses that provides a thriving natural ecological balance on the public range.

Aquatic Birds. Wading, swimming, and diving birds, such as waterfowl, shorebirds, seabirds, and rails.

Glossary Page 1

Aquatic Larval Stage. The worm-like juvenile form of many insects before they change into adult insects. The juvenile form inhabits water.

Aquifer. A body of rock that is sufficiently permeable to conduct groundwater and to yield economically significant quantities of water to wells, springs, sands, and soils.

Archaeological Resource. Any material remains of past human life or activities of archaeological interest. These include, but are not limited to: pottery, basketry, bottles, weapons, projectiles, tools, structures or portions of structures, pit houses, rock paintings, rock carvings, intaglios, graves, human skeletal materials, or any portion or piece of any of the foregoing items. Nonfossilized and fossilized paleontological specimens, or any portion or piece thereof, shall not be considered archaeological resources unless found in an archaeological context. No item shall be treated as an archaeological resource unless such item is at least 50 years of age.

Archaeological Site. A geographic locale that contains the material remains of prehistoric or historic human activity.

Archaeology. The reconstruction of past cultures through their material remains and the study of how cultures change over time.

Area of Critical Environmental Concern (ACEC). Area approved through a land use plan where special management attention is required to protect and prevent irreparable damage to important historic, cultural, or scenic values, fish and wildlife resources, or other natural systems or processes, or to protect humans from natural hazards.

Area of Special Designation. Areas where special management attention is required to protect and prevent irreparable damage to important values, resources, systems or processes, or to protect life and safety from natural hazards.

Aridisols. Soils that occur under arid climates, where evaporation greatly exceeds precipitation. They are characterized by an accumulation of carbonates and other salts.

Association (Soil). A group of soils geographically associated in a characteristic repeating pattern and defined and delineated as a single soil map unit.

Assumptions (**for analysis**). The basis for framing the analysis. Assumptions often are based on science, professional judgment, or both and typically are identified at the beginning of the environmental consequences section and, as needed, at the beginning of the program-specific environmental consequences analysis.

Authorized Use. This is the amount of use for which a grazing permittee is billed. It may or may not reflect the total active use. A permittee may be authorized to use less than, but not more than the authorized active use. Example: If a permittee has 500 animal unit months of active use, he may only be authorized 300 animal unit months for a certain year, but cannot be authorized above 500 animal unit months. This amount is subject to change from year-to-year, based on fluctuation of the permittees livestock herd, vegetation production, drought, or other applicable factors.

Avian. Relating to birds.

Avoidance Areas. Areas with sensitive resource values where rights-of-way would be strongly discouraged.

Beneficial Use. Any of various uses of water in an area. Water may be for agricultural, domestic, or industrial use, fish spawning, recreation, wildlife habitat, or other uses.

Best Management Practices. A set of practices which, when applied during implementation of management actions, ensures that negative impacts to natural resources are minimized. Best Management Practices are applied based on site-specific evaluation and represent the most effective and practical means to achieve management goals for a given site or resource.

Big Game. Native ungulate wildlife species that are hunted, such as elk, deer, bison, bighorn sheep, and pronghorn antelope.

Biological (**Cryptogamic**) **Soil or Crust**. Community of non-vascular primary producers that occur as a "crust" on the surface of soils; made up of a mixture of algae, lichens, mosses, and cyanobacteria (bluegreen algae).

Biological Diversity Index. A biological measure of the number of species or taxonomic groups.

Borrow Pit. An excavation dug to provide fill material to make up ground elsewhere.

Page 2 Glossary

Breccia Zones. Breccia is rock made up of angular fragments of other rocks, held together by mineral cement or a fine-grained matrix. Fault breccia is made by breaking and grinding rocks along a fault.

Brood. The young of an animal that is hatched or cared for at the same time.

Brood Range. The distance that the brood of a species travels, to forage and live.

Bureau of Land Management Sensitive Species. Plant or animal species that could become endangered or extirpated from a state, or within a significant portion of its range in the foreseeable future; is undergoing status review by the United States Fish and Wildlife Service; is undergoing significant current or predicted downward trend in habitat capability that would reduce a species' existing distribution, and/or downward trend in population or density such that federally listed, proposed, or candidate status may become necessary. Species typically consist of small and widely dispersed populations; inhabit ecological refugia, or specialized or unique habitats; or are state-listed, but may be better conserved through application of Bureau of Land Management sensitive species status. Listing is approved by the Bureau of Land Management State Director, Director of the Nevada Department of Wildlife, and Director of the Department of Conservation and Natural Resources.

Candidate Species. Those species for which the USFWS has sufficient information on biological vulnerability and threat(s) to support issuance of a proposed rule to list, but for which issuance of the proposed rule is precluded.

Canopy Cover. The percentage of ground covered by a vertical projection of the outermost perimeter of the natural spread of foliage of plants. Small openings within the canopy are included (Bureau of Land Management Technical Reference 4400-7).

Carbonate-rock. A class of sedimentary rocks composed primarily of carbonate minerals.

Carrying Capacity. The maximum population or level of activity that can be supported without degradation of the habitat or the population.

Cave Obligate. A species which can only live in caves or associated underground habitats.

Cave Resource. Any naturally occurring void, cavity, recess, or system of interconnected passages beneath the surface of the earth or within a cliff or ledge, including any cave resource therein, that is large enough to permit a person to enter, whether the entrance is excavated or naturally formed. Also included is any natural pit or sinkhole.

Cirque. A bowl shaped valley head, formed at the top of a valley glacier by erosion.

Classification, Soil. The systematic arrangement of soils into groups or categories on the basis of their characteristics.

Clastic. Clastic pertains to rock or sediment that is composed primarily of broken fragments that have been transported some distance from their origin.

Clay (**Geology**). A rock or mineral fragment of any composition finer than 0.00016 inch in diameter. (**Mineral**) A hydrous aluminum-silicate that occurs as microscopic plates, and commonly has the ability to absorb substantial quantities of water on the surface of the plates.

Clayey Soil. Any of a classification of clay soils: silty clay, sandy clay, or clay.

Clay-rich Gouge. The pulverized, clay-like material found along some faults; formed by the grinding of rock material during fault movement.

Climate. The average or prevailing weather conditions of a place over a lengthy period of years (Bureau of Land Management Technical Reference 4400-7).

Closed. Within the context of federal land management policies by the BLM, USFS, or other agencies, generally denotes that an area is not available for a particular use or uses; refer to specific definitions found in law, regulations, or policy guidance for application to individual programs.

Colluvial. Colluvial material consists of alluvium and angular fragments of original rocks that are typically found at the bottom or on lower slopes of hills.

Colluvium. Soil material, rock fragments, or both, moved by creep, slide, or local wash and deposited at the base of steep slopes.

Glossary Page 3

Community Structure (Vegetation). Refers to the presence of multiple plant life forms (trees, shrubs, grasses, and forbs) and their relative abundance within a given vegetation community.

Compaction (Soil). An increase in soil bulk density of 15 percent or more from the undisturbed level.

Compaction Prone. Fine-textured soils that have clay loam or finer textures. These soils are especially prone to compaction when moist or wet.

Complex (Soil). A map unit of two or more kinds of soil or miscellaneous areas in such an intricate pattern or so small in area that it is not practical to map them separately at the selected scale of mapping. The pattern and proportion of the soils or miscellaneous areas are somewhat similar in all areas.

Conifer. A tree of the order Coniferae with cones and needle-shaped or scale-like leaves.

Connectivity (**Vegetation**). A network of habitat patches linked by areas or corridors of like habitat; connectivity affects how organisms can move through the landscape.

Conservation Agreement. A voluntary agreement between FWS or NOAA Fisheries and other federal or non-federal landowners that identifies specific conservation measures that the participants of the agreement will undertake to conserve species covered by the agreement, none of which are listed under the Endangered Species Act, with the intention of preventing any need to list the species.

Construction Footprint. That area initially disturbed for the purpose of installing proposed facilities including power lines and pipelines.

Consumptive Use. The portion of water withdrawn from a surface or groundwater source that is consumed for a particular use (i.e. irrigation, domestic needs, and industry), and does not return to its original source or another body of water.

Continuum. A continuous series or whole, no part of which is noticeably different from its adjacent parts, although the ends or extremes are very different from each other.

Control. Eradicating, suppressing, reducing, or managing invasive species populations, preventing spread of invasive species from areas where they are present, and taking steps such as restoration of native species and habitats to reduce the effects of invasive species and prevent further invasions.

Corridor. A wide strip of land within which a proposed linear facility could be located; a path for travel by wildlife.

Corvids. Corvids are birds in the family Corvidae. In North America they include crows, ravens, magpies, jays and nutcrackers.

Cover (Vegetation). Any vegetation material that overlies the soil surface and protects it against erosion.

Cover (Wildlife). Any form of environmental protection that helps an animal stay alive and reproduce (mainly shelter from weather and concealment from predators).

Crepuscular. Occurring or active during twilight.

Critical Habitat (threatened and endangered species). This habitat is defined as (1) the specific areas within the geographical area currently occupied by a species, at the time it is listed in accordance with the Endangered Species Act, on which are found those physical or biological features (i) essential to the conservation of the species and (ii) that may require special management considerations or protection, and (2) specific areas outside the geographical area occupied by a species at the time it is listed upon a determination by the Secretary that such areas are essential for the conservation of the species.

Cultural Resources. A definite location of human activity, occupation, or use identifiable through field inventory (survey), historical documentation, or oral evidence. The term includes archaeological, historic, or architectural sites, structures, or places with important public and scientific uses, and may include definite locations (sites or places) of traditional cultural or religious importance to specified social and/or cultural groups (BLM Manual 8100). Federal agencies are mandated to identify, evaluate and mitigate impacts to any cultural resource more than 50 years old.

Page 4 Glossary

Cultural Resources Investigations

Class I (Files Search) Inventory. A file search completed to identify all previously conducted cultural resources investigations and previously recorded cultural resources within a defined distance (typically 1 mile) on either side of proposed rights-of-way, roads, and other project facilities.

Class III (**Pedestrian**) **Inventory**. A Class III intensive field inventory to locate and record cultural resources and places of traditional, cultural, and religious importance to Native Americans.

Cumulative Effect. The impact that results from identified actions when they are added to other past, present, and reasonably foreseeable future actions regardless of who undertakes such other actions. Cumulative effects can result from individually minor but collectively significant actions taking place over a period of time.

Deciduous. Plants that shed their foliage at the end of the growing season.

Delist. To remove from the federal list of endangered and threatened species (50 CFR 17.11 and 17.12) because such species no longer meets any of the five listing factors provided under section 4(a)(1) of the Endangered Species Act and under which the species was originally listed (e.g., because the species has become extinct or is recovered).

Designated Recreation Area. A BLM-designated land area having significant recreational resource value. This status allows BLM recreation programs to allocate funds, management, and personnel toward the preservation and/or enhancement of certain recreation opportunities specific to the site.

Designated Wilderness. See Wildnerness.

Designation. The approval of a resource management plan, plan revision, or plan amendment constitutes formal designation of off-highway vehicle use areas.

Diminish. To decrease in size, extent, or range.

Direct Mortality. The death of an individual plant, fish, or animal, the demise of which can be attributed to a specific event or person.

Dispersed Recreation Activities. Passive or active outdoor recreation that occurs outside of developed sites with modern facilities and where concentrated use occurs.

Distributed Locations (pumping). Groundwater well locations that are selected based on modeling, test well yields, environmental factors, and other criteria with the goal of maximizing pumping and minimizing environmental impacts.

Diurnal. Active during daylight hours.

Drainage (Surface). Runoff, or surface flow of water, from an area.

Drawdown. The lowering of the water level in a well, spring, or water body as a result of water withdrawal in another area; the reduction in head at a point caused by the withdrawal of water from an aquifer.

Drawdown Contour. A boundary derived from water modeling that depicts a certain reduction in the water level compared to its previous level.

Droughty Soils. Coarse-textured soils with poor water holding capacity that can be difficult to revegetate during periods of low precipitation.

Dynamic. Variable or changeable.

Earnings. Wages and salaries, other labor income, and proprietor's income (including inventory valuation and capital consumption adjustments).

Ecological System. All the organisms in a particular region and the environment in which they live. The elements interact with each other in some way, and so are depend on each other either directly or indirectly.

Ecology. The science of the interrelationships between organisms and their environment.

Ecosystem. The complex of a community of organisms and their environment.

Glossary Page 5

Endangered Species. Any species defined through the Endangered Species Act as being in danger of extinction throughout all or a significant portion of its range and published in the Federal Register.

Endangered Species Act (ESA) of 1973, as amended. Federal legislation that is intended to provide a means to conserve the ecosystems upon which endangered and threatened species depend and provide programs for the conservation of those species, thus preventing extinction of plants and animals.

Endemic Species. Native to, and restricted to, a particular geographical region, community type, or specific habitat; generally used for species with comparatively restricted distribution.

Entisols. Soils defined by the absence or near absence of layers that clearly reflect soil-forming processes. Typical geographic settings include areas of active erosion or deposition (i.e., steep slopes or floodplains), areas of quartzite bedrock or quartz sand (i.e., major desert and dune regions), and wetlands.

Environmental Assessment (EA). A systematic analysis of site-specific Bureau of Land Management activities used to determine whether such activities have a significant effect on the quality of the human environment and whether a formal environmental impact statement is required and also to aid an agency's compliance with the National Environmental Policy Act when no Environmental Impact Statement is necessary.

Environmental Impact Statement (EIS). A formal document to be filed with the Environmental Protection Agency and that considers significant environmental impacts expected from implementation of a major federal action.

Ephemeral Stream. A stream, or reach of a stream, that flows only in direct response to precipitation. It receives no continuous supply from melting snow or other source, and its channel is above the water table at all times.

Erionite. A mineral occurring in some volcanic tuff deposits that may be hazardous to human health if inhaled.

Erosion (Accelerated). Erosion that is much more rapid than natural or geologic erosion, occurring mainly as a result of human or animal activities or an event catastrophic in nature, such as a fire that exposes the soil surface.

Erosion (Geologic). Erosion caused by geologic processes acting over long geologic periods and resulting in the wearing away of mountains and the building up of other landscape features as flood plains and coastal plains; synonymous with *natural erosion*.

Erosion. Detachment and movement of soil or rock fragments by water, wind, ice, or gravity. Wearing away of the land surface by running water, wind, ice, or other geologic agents, including such processes as gravitational creep.

Evapotranspiration. The water lost to the atmosphere from the ground surface, evaporation from the capillary fringe of the groundwater table, and the transpiration of groundwater by plants whose roots tap the capillary fringe of the groundwater table.

Exclusion Areas. Areas with sensitive resource values where rights-of-way would be prohibited.

Exotic Species. An organism or species that is not native to the region in which it is found. Synonym non-native: Not native; alien; a species that has been introduced into an area.

Facultative Phreatophyte. Plants that utilize moisture from groundwater for a portion of their water requirements. Plants that are able to take advantage of groundwater when present but can also tolerate periods of low water availability. These species typically occur where water and salts accumulate (Lichvar and Dixon 2007).

Faults (Geologic). A crack or shift in the Earth's crust resulting from the displacement of bedrock.

Fine Textured Soil. Sandy clay, silty clay, or clay.

Fire Suppression. All the work activities connected with fire-extinguishing operations, beginning with the discovery and continuing until the fire is completely extinguished.

Floodplain. A nearly level alluvial plain that borders a stream and is subject to inundation under flood-stage conditions unless protected artificially. It is usually a constructional landform built of sediment deposited during overflow and lateral migration of the stream.

Fluvial (Fluviatile) Deposit. A sedimentary deposit laid down, transported by, or suspended in, a stream.

Forage. The plant material actually consumed by (or available to) grazing animals.

Page 6 Glossary

Forb. Any herbaceous plant not a grass or a grasslike species.

Fragmentation. Process of reducing the size and connectivity of vegetated areas or habitat by division into sections or fragments; a measure of connectivity in vegetative and/or habitat conditions across a landscape.

Friable Soils. Soil that has the crumbly texture ideal for the root growth of plants, usually a loam.

Fugitive Dust. A non-point source of air pollution, such as from unpaved roads, agricultural croplands, and construction sites.

Full Build Out Time Frame. The term "full build out time frame" refers to a future representative point in time selected for comparison of potential effects associated with each of the alternatives. According to the current project schedule, the full build out time frame for Alternative A (Proposed Action) corresponds to the year 2050.

Gabion Structures. Rectangular containers (baskets) fabricated of heavily galvanized wire, which are filled with stone and stacked on one another, usually in tiers that step back with the slope rather than vertically. Used to stablilize a slope by eliminating or slowing slope erosion.

Game Fish. Species of fish that are managed by state wildlife agencies for the purpose of sport fishing.

Genetic Isolation. The lack of interbreeding, thus genetic mixing, within a species. This can occur when a portion of a species population is no longer in contact with the larger population to allow breeding.

Geographic Information System. A computer system capable of storing, analyzing, and displaying data and describing places on the earth's surface.

Graben. A fault-bounded down-dropped portion of the Earth's crust.

Gravel (**Geology**). Unconsolidated, rounded rock fragments greater than 0.08 inch in diameter. Sizes range from pebbles (0.008 to 2.5 inches) to cobbles (2.5 to 10 inches) to boulders (greater than 10 inches).

Greenhouse Gas. Gases which absorb outgoing terrestrial radiation, such as water vapor, methane, chlorofluorocarbons, and carbon dioxide.

Groundwater. Subsurface water that is in the zone of saturation. The top surface of the groundwater is the "water table." Source of water for wells, seepage, springs.

Guano. Accumulated dung and remains of birds and bats, which can be used for fertilizer.

Gully. A miniature valley with steep sides caused by erosion from running water and through which water ordinarily flows only after rainfall.

Habitat. An environment that meets a specific set of physical, biological, temporal, or spatial characteristics that satisfy the requirements of a plant or animal species or group of species for part or all of their life cycle.

Habitat Degradation. The pattern of changes in vegetation and other habitat components that result in loss of food supplies, water sources, cover quality, or space for a wildlife species.

Habitat Fragmentation. The division of large contiguous blocks of wildlife habitat into isolated smaller parcels separated by distances great enough to discourage wildlife movement between parcels.

Habitat Matrix. A habitat matrix identifies and relates the ways that species use different types of habitat.

Habituate. Learned behavior in which an animal exhibits a lessened response to stimulus, such as traffic or other human activity.

Halogeton. A coarse annual herb introduced into North America from Siberia; considered a noxious weed in most areas. Dangerous to sheep and cattle on western rangelands because of its high oxalate content.

Harass. An intentional or negligent act or omission which creates the likelihood of injury to wildlife by annoying it to such an extent as to significantly disrupt normal behavioral patterns including, but not limited to, breeding, feeding, and sheltering. (50 CFR 17.3)

Harm. An act which actually kills or injures listed wildlife; harm may include "significant habitat modification or degradation where it actually kills or injures wildlife by significantly impairing essential behavioral patterns, including breeding, feeding, or sheltering". (50 CFR 17.3)

Hazardous Materials. Anything that poses a substantive present or potential hazard to human health or the environment when improperly treated, stored, transported, disposed of, or otherwise managed.

Herbaceous. A plant that has leaves and stems that die down at the end of the growing season to the soil level. It has no persistent woody stem above ground.

Herd Area. Areas with historic use by wild horses and burros.

Herd Management Area. Areas designated for management of wild horses as one of the multiple uses, where the long term maintenance and management of wild horses can occur due to adequate resources.

Herd. A number of horses, cattle, elk, or other animals feeding, living, or being driven together.

Herpetofauna. A term referring to reptiles and amphibians. This group includes frogs, toads, turtles, salamanders, snakes and lizards.

Herptile Species. A species of reptile or amphibian.

Historic Active Fault. A fault that has been created, shifted, or slipped within the last 150 years.

Historic Property. "...any prehistoric or historic district, site, building, structure, or object included in, or eligible for inclusion in, the National Register. The term includes, for purposes of these regulations, artifacts, records, and remains that are related to and located within such properties" (BLM Manual 8100).

Historic. Period wherein nonnative cultural activities took place, based primarily upon European roots, having no origin in the traditional Native American culture(s). Historic refers to that portion of the past that is documented by written records.

Holocene Active Fault. A fault that has moved within the last 15,000 years.

Horst. A geological fault block feature formed when a portion of the earth's crust remains stationary or is uplifted and the land drops on either side. It typically is bounded by normal faults or graben.

Hydric Soils. Soils that formed under conditions of saturation, flooding, or ponding long enough during the growing season to develop anaerobic (without oxygen) conditions in the upper part.

Hydrogeologic Units. Typically a simplified representation of the soil layers in an area from borehole field data.

Hydrographic Basins. Local drainage basins within large multi-basin flow systems. Hydrographic basins (or areas) are defined by the State Engineer's Office. The terms hydrographic areas, hydrographic basins, and groundwater basins often are used interchangeably to describe the same area in published literature and reports.

Hydrologically Connected. Areas where the groundwater is linked and flow is contiguous.

Hydrologic Basins. A broad tract of land in which the rock strata are tilted toward a common center; an extent of land separated from adjacent basins by a drainage divide.

Hydrologic Linkages. Areas where surface or groundwater flow occurs between hydrologic basins.

Hydrostatic Water. Water used to pressure test a pipeline for structural integrity.

Igneous Rock. Rock that solidified from a molten or semimolten state. The major varieties include intrusive (solidified beneath the surface of the Earth) and volcanic (solidified on or very near the surface of the Earth).

Impact. An impact has both space and time components and can be described as the change in an environmental factor or characteristic over a specific period and within a defined area. The change results from a particular activity compared with the situation which would have occurred had the activity not been initiated.

Important Bird Area (IBA). A site designated by the Audubon Society which provides essential habitat for one or more species of bird. IBAs include sites for breeding, wintering, and/or migrating birds. IBAs may include public or private lands, or both, and they may be protected or unprotected.

Page 8 Glossary

Incomplete or Unavailable Information. When an agency is evaluating reasonably foreseeable significant adverse effects on the human environment in an Environmental Impact Statement and there is incomplete or unavailable information, the agency shall always make it clear that such information is lacking (Council on Environmental Quality 1502.22). These are identified at the beginning of the environmental consequences section.

Incremental. Increasing gradually by regular degrees or additions; an increase of some amount, either fixed or variable.

Indian tribe. As defined in Section 301 of the National Historic Preservation Act, "an Indian tribe, band, nation, or other organized group or community, including a Native village, Regional Corporation or Village Corporation, as those terms are defined in section 3 of the Alaska Native Claims Settlement Act [43 U.S.C. 1602], which is recognized as eligible for the special programs and services provided by the United States to Indians because of their status as Indians" (BLM Manual 8100).

Indicators. Indicators are observations or measurements of physical, chemical, or biological factors used to evaluate site conditions or trends, appropriate to the potential of the site. Indicators are used to determine whether or not standards are being met.

Indigenous. Living naturally within a given area and was part of the area's flora or fauna prior to human settlement of the region.

Indirect effect. Effects caused by the action that are later in time or farther removed in distance, but are still reasonably foreseeable. Indirect effects may include growth-inducing effects and other effects related to induced changes in the pattern of land use, population density or growth rate, and related effects on air and water and other natural systems, including ecosystems.

Infiltration Rate. Maximum rate at which soil under specified conditions can absorb rain or shallow impounded water; expressed in quantity of water absorbed by the soil per unit of time, e.g., inches/hour.

Infiltration. The flow of a fluid into a substance through pores or small openings. The process by which water seeps into a soil, as influenced by soil texture and aspect and vegetation cover.

Infrastructure. The underlying foundation or basic framework (as of a system or organization); the resources (as personnel, buildings, or equipment) required for an activity, the basic facilities needed for the functioning of a community or society, such as transportation and communications systems, water and other utility systems, schools, and prisons.

Inhibit. To limit the range or extent of.

Insectivores. An organism that feeds mainly on insects.

Intermittent Stream. A stream which carries water a considerable portion of the time, but which ceases to flow occasionally or seasonally because bed seepage and evapotranspiration exceed the available water supply.

Intermontane. Occurring or situated between mountain ranges.

Inter-Specific Competition. Individuals of one species suffer a reduction in reproductive success, survivorship, or growth as a result of resource exploitation or interference by individuals of a second species.

Intra-Specific Competition. Individuals of the same species have very similar resource requirements and if these resources are limiting, they will compete for access.

Introduced Species. A species living outside its native distributional range, which has arrived there by human activity, either deliberate or accidental.

Intrusives. Igneous rock bodies that have forced their way in a molten state into surrounding rock.

Invasive Species. An alien species whose introduction does or is likely to cause economic or environmental harm or harm to human health.

Invasive. A species which takes over a new habitat where it was not previously found, often to the detriment of species there previously.

Invertebrate. An animal without a backbone.

Isotopic. Referring to an isotope, a form of a chemical element with the same atomic number as another element but having a different atomic mass.

Jack and Bore Construction. A technique for installing a pipeline under a resource area such as a stream, where a rotating cutting head and auger removes soils while a steel casing is advanced hydraulically. This technique avoids the surface disturbance associated with more conventional trench and cover construction used for pipelines.

Karst. Landscape shaped by the dissolving of soluble bedrock (usually limestone or dolomite).

Key Observation Point. An observer position on a travel route used to determine visible area.

Lacustrine Deposits. Stratified materials deposited in lake waters and later become exposed either by the lowering of the water level or by the elevation of the land.

Lacustrine. A type of deposit that comes from lakes which previously occupied the area. Fine-grained soils that have settled through the water and accumulated on the lake bottom.

Land Available for Disposal. Public land that has been made available for or designated as suitable for future sale or lease by local, state, or federal legislation.

Land Use Plan. A land use plan is a public document that sets aside different areas for different uses, and describes what activities are permitted or not, and any limitations or conditions associated with such use.

Late Quaternary Active Fault. A fault that has moved within the last 130,000 years.

Leasable Minerals. Two classes of minerals (fluid and solid) that can be or have been leased to individuals or entities for their exploration and development.

Lek. An assembly area where birds, especially sage grouse, carry on display and courtship behavior.

Lek (Active). A lek that had two or more birds present during at least one of three or more visitations in a given breeding season. For a strutting ground to attain this status it must also have had 2 or more birds present during at least 2 years in a 5-year period (Connelly et al. 2003).

Lek (**Historic**). A lek that has not had bird activity for twenty years or more and has been checked according to protocol at least intermittently.

Lek (**Inactive**). A lek that has been surveyed three or more times during one breeding season with no birds detected during the visitations and no sign observed on the lek. If a lek is only visited once during a breeding season and was surveyed under adequate conditions and no birds were observed at the location during the current and the previous year and no sign was observed at the lek, then an inactive status can be applied to the lek.

Lek (Unknown). A lek that may not have had birds present during the last visitation, but could be considered viable due to the presence of sign at the lek. A lek that was active in the previous year, but was inadequately sampled in the current year with no birds observed could also be classified as unknown.

Life Zone. A means of describing land areas which have a generally uniform climate and soil, therefore a high degree of uniformity in species composition.

Light Pollution. Excessive or obtrusive artificial light.

Limestone. A sedimentary rock consisting mainly of calcium carbonate.

Lithologic. The character of a rock formation; also: a rock formation having a particular set of characteristics.

Litter. The uppermost layer of organic debris on the soil surface; essentially the freshly fallen or slightly decomposed vegetal material (Bureau of Land Management Technical Reference 4400-4).

Loam. Soil material that is 7 to 27 percent clay particles, 28 to 50 percent silt particles, and less than 52 percent sand particles.

Locatable Minerals. Those that have been described as "valuable mineral deposits." These include precious and base metal ores such as gold, silver, copper, or lead, and certain industrial minerals such as gypsum, chemical grade limestone, and chemical grade silica sand. Uncommon varieties of mineral materials such as pozzolan, pumice, decorative rock, and

Page 10 Glossary

cinders also are regulated as locatable minerals. These minerals are regulated under the General Mining Law of 1872, as amended, and Surface Use and Occupancy Act of July 23, 1955.

Low Reclamation Potential. Soils that are saline, sodic, or strongly alkaline/acid and have low potential for successful stabilization if disturbed. These chemical characteristics are likely to adversely affect plant reestablishment and growth.

Macroinvertebrates (**Terrestrial**). Animals without backbones, which are large enough to be visible without magnification.

Macroinvertebrates (**Aquatic**). Animals without backbones that are larger than 0.5 millimeter in length and inhabit the bottom substrates or vegetation in aquatic environments.

Management Objective (Range). The objectives for which rangeland and rangeland resources are managed which includes specified uses accompanied by a description of the desired vegetation and the expected products and/or values.

Management Plan. A program of action designed to reach a given set of objectives.

Map Unit. The basic system of description in a soil survey and delineation on a soil map. Can vary in level of detail.

Marsh. Flat, wet, treeless areas usually covered by standing water and supporting a native growth of grasses and grasslike plants.

Maternal Roost, Maternity Roost. A site that is used by a group of bats and their young.

Mesic Habitats. Habitats with a moderate or well-balanced supply of moisture.

Metamorphosed. Rock that has been altered in composition, texture, or structure by heat and/or pressure.

Microclimate. A local atmospheric zone where the climate differs from the surrounding area.

Microsiemens Per Centimeter. A unit of measure for specific or electrical conductivity of water. Higher values reflect greater levels of dissolved conductors (e.g., sodium, calcium, or magnesium salts).

Mid-Late Quaternary Active Fault. A fault that has moved within the last 750,000 years.

Migration Corridor. A route followed by animals when moving from one habitat area to another.

Military Operations Area. A type of low-altitude military airspace that is controlled, when active, to separate military activities from civilian air traffic flying under instrument Flight Rules. Training activities typically include basic fighter maneuvers, air combat tactics, low-altitude tactical navigation, and simulated air-to-surface missions.

Mineral Materials. Common geologic materials that include sand, gravel, and common clay. Mineral materials are sold through contract and are regulated under the Mineral Material Act of July 23, 1947, as amended, and the Surface Use and Occupancy Act of July 23, 1955.

Mist Net Surveys. A method of capturing birds and bats in a lightweight net to mark, band, and perform other measurement and data collection.

Mitigate, Mitigation. 1) Avoiding or reducing possible adverse impacts to a resource by limiting the timing, location, or magnitude of an action and its implementation; 2) rectifying possible adverse impact by repairing, rehabilitating or restoring the affected environment or resource; 3) reducing or eliminating adverse impacts by preservation and maintenance operations during the life of an action.

Mitigation Measure. A measure or action taken to reduce the adverse impacts to the environment from implementation of a project or another action. Such measures may include avoidance, replacement, restoration, relocation, timing of operations, etc.

Mollisols. Soils that have a dark colored surface horizon that are base rich. They often contain high organic matter content, a light-colored layer near the surface, and a shallow layer with high clay content, sometimes also containing a dense pan layer that is high in calcium carbonate.

Monitoring. The periodic observation and orderly collection of data to evaluate: 1) Effects of management actions; and 2) effectiveness of actions in meeting management objectives (43 Code of Federal Regulations 4100.0.5). The orderly collection, analysis, and interpretation of resource data to evaluate progress toward meeting management objectives. (BLM Technical Reference 4400-7).

Montane Shrubland. High altitude shrublands located above the tree line.

Moraine. Any glacially formed accumulation of unconsolidated glacial debris (soil and rock) which can occur in currently glaciated and formerly glaciated regions, such as those areas acted upon by a past ice age.

Morphology. The branch of biology that deals with the form and structure of organisms without consideration of function; the form and structure of an organism or one of its parts.

Multiple Use. The management of the public lands and their various resource values so that they are utilized in the combination that will best meet the present and future needs of the American people.

Multiplier. A change in an economic measure resulting from a specified change in some other economic measure.

Mylonite Zones. Mylonite is a brecciated, metamorphic rock frequently found in a fault zone; formed by the crushing actions of fault movement.

National Ambient Air Quality Standards (NAAQS). The allowable concentrations of air pollutants in the ambient (public outdoor) air. National ambient air quality standards are based on the air quality criteria and divided into primary standards (allowing an adequate margin of safety to protect the public health) and secondary standards (allowing an adequate margin of safety to protect the public welfare).

National Environmental Policy Act of 1969 (NEPA). A United States environmental law that established a U.S. national policy promoting the enhancement of the environment; also established the President's Council on Environmental Quality (CEQ). NEPA's most significant effect was to set up procedural requirements for all federal government agencies to prepare Environmental Assessments (EAs) and Environmental Impact Statements (EISs) containing statements of the environmental effects of proposed federal agency actions.

National Register of Historic Places. A register of districts, sites, buildings, structures, and objects, significant in American history, architecture, archaeology and culture, established by the "Historic Preservation Act" of 1966 and maintained by the Secretary of the Interior.

Native Species. With respect to a particular ecological system, a species that, other than as a result of an introduction, historically occurred or currently occurs in that ecological system.

Natural Resources. These include topography, soil, water courses and/or waterbodies, geological formations, vegetation, and fish and wildlife.

Natural System. This refers to a biological, soil, and physical environment largely, but not necessarily entirely, controlled by natural processes rather than by intensive human activity, e.g., the comparison between rangelands and tilled agricultural croplands.

Negligible. Insignificant; able to be ignored or excluded from consideration; too small or unimportant to be of concern.

Neotropical Migrants. A bird species that breeds in North America and spends the non-breeding seasons south of the Tropic of Cancer.

Nocturnal. Species that are active during the dark hours.

Noise Attenuation. The reduction of a noise level from a source by such means as distance, ground effects, or shielding.

Noise Pollution. Displeasing human, animal, or machine-created sound that disrupts the activity or balance of human or animal life.

Noxious Weed. Any plant designated by a federal, state, or county government as injurious to public health, agriculture, recreation, wildlife, or property.

Nursery Colony. A site where a group of female bats bear and raise young.

Page 12 Glossary

Nutrient (Plant). Any element taken in by a plant essential to its growth. Plant nutrients are mainly nitrogen, phosphorus, potassium, calcium, magnesium, sulfur, iron, manganese, copper, boron, and zinc obtained from the soil, and carbon, hydrogen, and oxygen obtained from the air and water.

Obligate Phreatophyte. Plants which typically require access to groundwater at shallow soil depths for the majority of the year.

Off-highway Vehicle. A vehicle that can be operated off of improved and regularly maintained roads.

Organic Matter. Plant and animal residue in the soil in various stages of decomposition.

Paleontology. The study of fossils; what fossils tell us about the ecologies of the past, about evolution, and about our place, as humans, in the world. Informs us about interrelationship between the biological and geological components of ecosystems over time.

Parameter. Any of a set of properties whose values determine the characteristics or behavior of something

Passerine. Referring to birds in the order Passeriformes, which includes perching birds.

Perched Aquifer. An aquifer that has a confining layer below the groundwater, and sits above the main water table.

Perennial Springs. A spring in which water is present during all seasons of the year.

Perennial Stream. A stream in which water is present during all seasons of the year.

Perennial Yield (sometimes also referred to as sustainable yield). The amount of usable water from a ground-water aquifer that can be economically withdrawn and consumed each year for an indefinite period of time. It can not exceed the natural recharge to that aquifer and ultimately is limited to maximum amount of discharge that can be utilized for beneficial use.

Permeability. The quality of the soil that enables water to move downward through the profile, measured as the number of inches per hour that water moves downward through the saturated soil.

Permit. Authorization in writing by the authorized officer or other person authorized by the United States Government, and is a contract between the permittee and the United States.

Permitted Use. The forage allocated by, or under the guidance of, an applicable land use plan for livestock grazing in an allotment under a permit or lease and is expressed in animal unit months.

Personal Income. Employee compensation plus property income.

Phase. A descriptor used to describe multiple identifiable plant communities within a particular state of the state-and-transition model. Communities may shift over time in a reversible manner among phases in a state in response to climate, grazing, and numerous other disturbance factors. As vegetation communities shift among phases, the vegetation and soil maintain resilience to return with similar characteristics.

Phreatophyte. Phreatophytes are deep rooted trees and shrubs that obtain a dependable water supply from the saturated soil water table, maintaining water status that is largely independent of soil water derived from incident precipitation.

Phyla. The second largest taxonomic grouping. Phyla are groups of taxonomic classes of organisms with shared characteristics.

Physiographic Province. A geographic region with similar climatic, land form, and geologic features, and which is significantly different from adjacent regions.

Piezometer. A groundwater-elevation monitoring device.

Plant Cover. 1) The plants or plant parts, living or dead, on the surface of the ground. Vegetative cover or herbage cover is composed of living plants and litter cover of dead parts of plants. 2) The area of ground cover by plants of one or more species.

Playa. Dry lake.

Pluvial Lake. A lake formed during a period of exceptionally high rainfall (such as during a time of glacial advance during the Pleistocene epoch) and now either extinct or existing as a remnant, such as Lake Bonneville.

Potentiometric Surface. A potentiometric surface is one that represents the static head of groundwater in tightly cased wells that tap a water-bearing unit (i.e., aquifer).

Point of Diversion. A specific location or area granted by the State Engineer for pumping water from an underground aquifer.

Points of Diversion (pumping). Groundwater well locations that are selected based on the locations specified in the water rights application. Generally, wells will be located within one mile of the applied-for point of diversion.

Primary Road. A high specification permanent road which is maintained periodically and serves as a main artery in a network of roads.

Prime Farmland. Land that has the best combination of physical and chemical characteristics for producing crops that is available for these uses. It has the combination of soil properties, growing season, and moisture supply needed to produce sustained high yields of crops in an economic manner if it is treated and managed according to acceptable farming methods.

Priority Habitat. A priority habitat may be described by a unique vegetation type or by a dominant plant species that is of primary importance to priority fish and wildlife. A priority habitat may also be described by a successional stage (e.g., old growth, mature forests). Alternatively, a priority habitat may consist of a specific habitat element (e.g., spring, stream, cave) of key value to priority fish and wildlife. A priority habitat may contain priority and non-priority fish and wildlife.

Productivity (Soil). The fertility or capacity of soil to support the growth of vegetation. The organic fertility or capacity of a given area or habitat.

Productivity. The potential rate of incorporation or generation of energy or organic matter (biomass) by an organism, population or trophic unit per unit time per unit area; plant productivity is termed primary production, and animal productivity is termed secondary production.

Predation. Predation describes a biological interaction where a predator (an organism that is hunting) kills and feeds on its prey.

Profile (Soil). A vertical section of the soil extending through all its horizons and into the parent material.

Proliferation. A rapid increase or growth.

Proposed species. A species for which a proposed rule to add the species to the federal list of threatened and endangered species has been published in the Federal Register.

Proximity. The region close to, or near.

Public Land. Any land or interest in land owned by the United States and administered by the Secretary of the Interior through the Bureau of Land Management.

Public Scoping. Discussions with and disclosure to agencies and the public with regard to a project or undertaking wherein areas of concern or issues to be addressed in a NEPA document are determined.

Pumping Effects. Any impact to natural or man-made resources that can be directly attributed to groundwater pumping.

Quality (Soil). Soil quality is the capacity of a specific kind of soil to function, within natural or managed ecological system boundaries, to sustain plant and animal productivity, maintain or enhance water and air quality, and support human health and habitation. Changes in the capacity of soil to function are reflected in soil properties that change in response to management or climate.

Quaternary Active Fault. A fault that has moved within the last 1.6 million years.

Radiative Forces. The change in net irradiance at the atmospheric boundary between the troposphere and the stratosphere (the tropopause). *Net irradiance* is the difference between the incoming radiation energy and the outgoing radiation energy in a given climate system and is measured in Watts per square meter. A positive forcing (more incoming energy) tends to warm the system, while a negative forcing (more outgoing energy) tends to cool it. Possible sources of radiative forcing are changes in solar radiation, or the effects of variations in the amount of greenhouse gases and aerosols present.

Page 14 Glossary

Radionuclides. A naturally occurring or artificially produced radioactive element or isotope that may be hazardous to health, depending on composition and level of exposure.

Reflectivity. The fraction of incident radiation reflected by a surface. Most surfaces can be divided into those that give specular reflection and those that give diffuse reflection. For specular surfaces, such as glass or polished metal, reflectivity will be nearly zero at all angles except at the appropriate reflected angle. For diffuse surfaces, such as matte white paint, reflectivity is uniform; radiation is reflected in all angles equally or near-equally

Range. An open region over which animals may roam and feed; the region throughout which a kind of organism or ecological community naturally lives or occurs.

Range Improvement. An authorized physical modification or treatment designed to improve production of forage; change vegetation composition; control patterns of use; provide water; stabilize soil and water conditions; restore, protect and improve the condition of rangeland ecosystems to benefit livestock, wild horses, and fish and wildlife. The term includes but is not limited to, structures, treatment projects, and use of mechanical devices or modifications achieved through mechanical means.

Rangeland Health. The degree to which the integrity of the soil and the ecological processes of rangeland ecosystems are sustained.

Raptor. A bird of prey, including eagles, hawks, falcons, osprey, and owls.

Recharge. The downward movement of surface water through the soil to groundwater resulting in replenishing the groundwater in the aquifer.

Reclamation. The process by which lands disturbed as a result of human activity are restored by grading, planting, seeding, etc., to stabilize the disturbed area and simulate original conditions.

Recovery Plan. A document which details the goals, tasks required, likely costs, and estimated timeline to recover threatened and endangered species (i.e., increase their numbers and improve their management to the point where they can be removed from the threatened or endangered species list).

Recreation Site. An area where management actions are required to provide a specific recreation setting and activity opportunities, to protect resource values, provide public visitor safety and health, and/or to meet public recreational use demands and recreation partnership commitments. A site may or may not have permanent facilities.

Refugia. An isolated area where extensive changes, typically due to changing climate or by human disturbance, have not occurred and where plants and animals typical of a region may survive.

REGAP. Re-mapping under the Gap Analysis Program. The purpose of the National Gap Analysis Program (GAP) is to provide broad geographic information on the status of ordinary species (those not threatened with extinction or naturally rare) and their habitats to provide land managers, planners, scientists, and policy makers with the information they need to make better-informed decisions. Existing natural vegetation is mapped from satellite imagery and other records using the National Vegetation Classification System to the level of dominant or co-dominant plant species.

Regional Air Quality. The measure in the outdoor atmosphere of one or more contaminants such as dust, fumes, gas, mist, odor, smoke, or vapor.

Reliant. Depending on something for support, such as habitat components.

Research Natural Area. An area preserved for research and education where natural processes predominate. Under current BLM policy, these areas must meet the relevance and importance criteria of an area of critical environmental concern and are designated as an area of critical environmental concern.

Residual Effects. Remaining results or conditions after project and mitigation completion.

Residual Impacts. Impacts remaining after mitigation measures have been implemented.

Resistance. The ability to resist; especially, the inherent capacity of a living organism (or assemblage of organisms) to resist external forces and adverse circumstances such as disease, drought, lack of nourishment, or toxic agents.

Resource. A component of the environment that can be utilized by an organism.

Resource Management Plan. A Bureau of Land Management multiple-use planning document, prepared in accordance with Section 202 of the Federal Land Policy and Management Act, that:

- Establishes resource conditions goals and objectives to be attained;
- Allocates resources and identifies allowable uses;
- Identifies land area for limited, restrictive, or exclusive uses; and
- Provides guidance for implementation of the decisions made in the plan.

Restoration. Holistic actions taken to modify an ecological system to achieve desired, healthy, and functioning conditions and processes. Generally refers to the process of enabling the system to resume its resiliency to disturbances.

Rhyolite. A fine-grained light-colored silica-rich igneous rock composed largely of potash feldspars and quartz.

Right-of-way. A permit or an easement authorizing the use of public land for certain specified purposes, commonly for pipelines, roads, telephone lines, electric lines, reservoirs, etc. Also, the reference to the land covered by such an easement or permit.

Riparian. Referring to or relating to areas adjacent to water or influenced by free water associated with streams or rivers on geologic surfaces occupying the lowest position of a watershed. Pertaining to, living or situated on, the banks of rivers and streams.

Road. Travel route that has been improved and maintained by mechanical means to ensure relatively regular and continuous use.

Rock art - A term in archaeology for any markings that were made on natural stone by human beings. They include Petroglyphs (carvings into stone surfaces), and Pictographs (rock and cave paintings).

Runoff. The (surface) water that flows off the surface of the land without sinking into the soil. The precipitation discharged into stream channels from an area.

Sacred Site. Any specific, discrete, narrowly delineated location of federal land that is identified by an Indian tribe, or individual determined to be an appropriately authoritative representative of an Indian religion, as sacred by virtue of its established religious significance to, or ceremonial use by, an Indian religion; provided that the tribe or appropriately authoritative representative of an Indian religion has informed the agency of the existence of such a site (Executive Order 13007, Section 7 1[b][iii]).

Salable Minerals. See Mineral Materials.

Saline Soil. A soil containing soluble salts in an amount that impairs the growth of plants. A saline soil does not contain excess exchangeable sodium.

Sand (**Geology**). A rock fragment or article between 0.0025 and 0.08 inch in diameter.

Scrub. Refers to a stand of vegetation characterized by thick growth of dwarf or stunted trees and shrubs and a poor soil.

Secondary Road. A road constructed for a specific use or single operation and normally abandoned upon completion of the operation.

Section 7 of the Endangered Species Act. Describes the responsibilities of Federal agencies in conserving threatened and endangered species.

Sediment. Soil, rock particles, and organic or other debris carried from one place to another by wind, water or gravity.

Sedimentary Rocks. Rocks formed by accumulation and cementation of minerals transported by wind or water, or chemically precipitated.

Seep. Wet areas, normally not flowing, arising from an underground water source.

Seismicity. The world-wide and local distribution of earthquakes in space and time; a general term for the number of earthquakes in a unit of time.

Page 16 Glossary

Series (**Soil**). A nationally defined soil type set apart on distinct soil properties that affect use and management. In a soil survey, this includes a group of soils that have profiles that are almost alike, except for differences in texture of the surface layer or of the underlying material. All the soils of a series have horizons that are similar in composition, thickness, and arrangement.

Severe Water Erosion Potential. Used to indicate the most highly erodible soils caused by raindrop splash or surface water runoff. The estimates are based on composition of the whole soil, modified by the presence of rock fragments and slope.

Severe Wind Erosion Potential. Used to indicate the most highly erodible soils based on the composition of sand, silt, and clay and the susceptibility of soils to being blown by wind. Wind erodibility is expressed as a soil grouping index of 1 to 8. The group number is based on sand, silt, and clay content and the susceptibility of soils to being blown by wind. Sandier soils have the highest wind erodibility potential and are assigned to Group 1. Soils with the lowest wind erodibility are assigned to Group 8.

Shrub. A low woody plant.

Silt (**Geology**). A rock fragment or detrital particle smaller than very fine sand and larger then coarse clay, ranging from 0.0024 to 0.00016 inche in diameter and commonly having a high content of clay minerals.

Silt (Soil). Individual mineral particles ranging in diameter from the upper limit of clay (0.002 millimeter) to the lower limit of very fine sand (0.05 millimeter). As a soil textural class: Soil that is 80 percent or more silt and less than 12 percent clay.

Site Preparation. Any action taken in conjunction with a reforest effort (natural or artificial) to create an environment that is favorable for survival of suitable vegetation during the first growing season. This environment can be created by altering ground cover, soil, or microsite conditions through using biological, mechanical, or manual clearing, prescribed burns, herbicides, or a combination of methods.

Siting. The collection of exploration, testing, evaluation, and decision-making activities associated with the process of site screening, site nomination, site recommendation, and site approval for characterization or repository development.

Slate. A compact, fine-grained, platy metamorphic rock formed from shale or claystone.

Slip Surfaces. Slip refers to a planar feature where movement along a geologic fault has occurred and resulted in the displacement of formerly adjacent points on either side of the fault.

Slope. The inclination of the land surface from the horizontal. Percentage of slope is the vertical distance divided by horizontal distance, then multiplied by 100. For example, a slope of 20 percent is a drop of 20 feet in 100 feet of horizontal distance.

Sodic (alkali) Soil. A soil having so high a degree of alkalinity (pH 8.5 or higher) or so high a percentage of exchangeable sodium (15 percent or more of the total exchangeable bases), or both, that plant growth is restricted.

Soil. The unconsolidated mineral and organic material on the immediate surface of the earth that serves as a natural medium for the growth of land plants.

Solitude. The state of being alone or remote from habitations; a lonely, unfrequented, or secluded place. The intent is to evaluate the opportunity for solitude in comparison to habitations of people.

Special Recreation Management Area. An area where recreation is one of the principal management objectives, where intensive recreation management is needed, and where more than minimal recreation-related investments are required.

Special Recreation Permit. Authorizations, which allow for recreational uses of the public lands and related waters. They are issued as a means to control visitor use, protect recreational and natural resources, provide for the health and safety of visitors, and as a mechanism to accommodate commercial recreational use of public lands.

Special Status Species. Plant or animal species that are federally listed or proposed under the Endangered Species Act, or Bureau of Land Management or USFS sensitive species.

Special Stipulation. A specific operating condition or limitation added to a mineral lease to protect sensitive resources. It modifies the original terms and conditions of that lease.

Special Use Area. Units of land that federal or state agencies manage for the protection and enhancement of specific resource values. This land includes designated wilderness, wilderness study areas, areas of critical environmental concern, and other special management areas including national wildlife refuges and ranges and national parks.

Species. A taxon of the rank species; which is the basic unit, and lowest principal category, of biological classification; in the hierarchy of biological classification, the category below genus; a group of organisms formally recognized as distinct from other groups.

Species Composition. The different species found in a given area.

Species of Management Concern. For the purposes of this document, a designation for species identified by the Natural Resources Group committee which are a focus of management by the BLM or the states of Nevada and/or Utah. Nongame species are included because populations are declining, threats to the species need to be monitored, or the species are protected under regulations such as the Migratory Bird Treaty Act.

Specific Conductance. A measurement that indicates the capacity of a sample of water to transmit an electrical current, which is associated with the concentration of ionized substances in the water.

Spring. Flowing water originating from an underground source.

Springsnails. A group of freshwater mollusks that inhabit spring habitats. They also are referred to as pyrgs based on the genus, *Pyrgulopsis*.

Staging Area. An area where construction equipment and materials are assembled before use.

Standard. The goals to be strived for.

State (**Transition State**). A descriptor used to describe a recognizable, resistant, and resilient complex of soil and vegetation for an ecological site. The plant communities within a state are different from those of other states in the state-and-transition model. When a vegetation community loses resilience and characteristic ecological processes, it crosses a threshold into another state. Such transitions are not readily reversible like the shift among phases within a state.

Stipulation. A restriction that is insisted upon as a condition for an agreement.

Stream Channel. The hollow bed where a natural stream of surface water flows or may flow; the deepest or central part of the bed, formed by the main current and covered more or less continuously by water.

Structure (Soil). The arrangement of primary soil particles into compound particles or aggregates.

Study Area. The physical extent of a resource as related to the area of the proposed project.

Subsidence. The movement or sinking of the land surface; often associated with removal of a liquid substance such as water or hydrocarbons from beneath the ground surface.

Subsidence Induced Damage. Damage caused by the movement or shrinking of the land surface.

Subspecies. A taxonomic rank below that of species, usually recognizing individuals that have certain heritable characteristics distinct from other subspecies of a species.

Surface Characteristics. The amount of bare ground, litter, rock, and basal cover of live vegetation, which may include cryptograms.

Surface Disturbing Activities, Surface Disturbance. Ground disturbance means any work or activity that results in a physical change to the ground surface, including excavating, digging, trenching, and plowing.

Surface Occupancy. See definition for No Surface Occupancy.

Survey (Soil). A field investigation resulting in a map showing the geographic distribution of various kinds of soil and an accompanying report that describes the soil types and interprets the findings.

Survey Protocol. The accepted standard methods, timing, equipment, and procedures for sampling species and habitats.

Sustainability. The ability to maintain diversity, productivity, resilience to stress, health, renewability, and yields of desired values, resource uses, products, or services over time in an ecosystem while maintaining its integrity.

Page 18 Glossary

Tackifier. A substance applied to soil surfaces to bind the soil surface and reduce wind dispersion of the soil.

Taxonomy, Taxonomic. The classification of organisms into groups based on similarities of structure or origin.

Taxonomic Composition. The relative abundance of a group of species that comprise a biological community (e.g., fish, invertebrates).

Terminus. The end point: a place where something ends or is complete.

Terrace (Geologic). An old alluvial plain, ordinarily flat or undulating, bordering a river, a lake, or the sea.

Terrestrial. Relating to land; a land animal.

Terrestrial Invertebrates. Animals without backbones which live on land.

Texture (Soil). The relative proportions of sand, silt, and clay particles in a mass of soil.

Threatened Species. Any plant or animal species defined under the Endangered Species Act as likely to become endangered within the foreseeable future throughout all or a significant portion of its range; listings are published in the Federal Register.

Topography. The form and structure of the surface of land.

Total Dissolved Solids. Total amount of dissolved material, organic or inorganic, contained in a sample of water.

Traditional Cultural Property. A property that derives significance from traditional values associated with it by a social and/or cultural group such as an Indian tribe or local community. A traditional cultural property may qualify for the National Register if it meets the criteria and criteria exceptions at 36 Code of Federal Regulations 60.4 (BLM Manual 8100).

Traditional Use. This category is to be applied to any cultural resource known to be perceived by a specified social and/or cultural group as important in maintaining the cultural identity, heritage, or well-being of the group. Cultural properties assigned to this category are to be maintained in ways that recognize the importance ascribed to them and seek to accommodate their continuing traditional use.

Trail. A pathway usually created and maintained by human foot traffic, beasts-of-burden, livestock, or wildlife.

Transect. To divide by cutting across.

Transient. Passing or short-term.

Transition. The trajectory of system change between states that lead to the establishment of a new state.

Transition State. See state.

Trend. The direction of change over time, either toward or away from desired management objectives.

Upland (Geology). Land at a higher elevation, in general, than the alluvial plain or stream terrace; land above the lowlands along streams.

Upland. Terrestrial ecosystems located away from riparian zones, wetlands, springs, seeps and dry washes; ecosystems made up of vegetation not in contact with groundwater or other permanent water sources.

Upland Game Birds. Non-waterfowl game birds, such as grouse, pheasant, quail and wild turkey.

Vigor. Healthy growth; the ability to survive and grow.

Visual Resource Management Classes. A classification of landscapes according to the kinds of structures and changes that are acceptable to meet established visual goals (Bureau of Land Management).

Visual Resources. The visible physical features of a landscape (topography, water, vegetation, animals, structures, and other features) that constitute the scenery of an area.

Watershed. 1) A total area of land above a given point on a waterway that contributes runoff water to the flow at that point. 2) A major subdivision of a drainage basin.

Way. A trace maintained solely by the passage of vehicles which has not been improved and/or maintained by mechanical means to ensure relatively regular and continuous use.

Weed. A plant considered undesirable, unattractive, or troublesome, usually introduced and growing without intentional cultivation.

Wetlands. Areas characterized by soils that are usually saturated or ponded, i.e., hydric soils, that support mostly waterloving plants (hydrophytic plants).

Wild Horses. Unbranded and unclaimed horses that use public land as all or part of their habitat, or that have been removed from such land by an Authorized Officer but have not lost their status under Section 3 of the "Wild Free-Roaming Horse and Burro Act."

Wilderness Study Area. A roadless area or island that has been inventoried and found to have wilderness characteristics as described in section 603 of the Federal Land Policy and Management Act of 1976 and section 2 (c) of "The Wilderness Act." Wilderness Study Areas were administratively designated by Bureau of Land Management following evaluation of wilderness inventories.

Wilderness. An area designated by Congress and defined in Section 2(c) of the Wilderness Act of 1964 as an area where the earth and its community of life are untrammeled by man, where man himself is a visitor who does not remain. An area of wilderness is further defined as an area of undeveloped federal land retaining it primeval character and influence, without permanent improvements or human habitation, which is protected and managed so as to preserve its natural conditions and which: 1) generally appears to have been affected primarily by the forces of nature, with the imprint of man's work substantially unnoticeable; 2) has outstanding opportunities for solitude or a primitive and unconfined type of recreation; 3) has at least 5,000 acres of land or is of sufficient size as to make practicable its preservation and use in an unimpaired condition; and 4) also may contain ecological, geological, or other features of scientific, educational, scenic, or historical values.

Wildland Fire. Any nonstructure fire, other than prescribed fire, that occurs in the wildland.

Wildlife Action Plan. A comprehensive state wildlife agency document which addresses eight parameters for wildlife species: the current distribution and abundance, location and condition of habitats critical to species' survival, problems that may harm the species and habitat, priority research needed to adequately address conservation actions, prescriptions and goals for conserving wildlife species and critical habitats, monitoring of wildlife populations and habitats and success of prescribed conservation actions, assessment of Plan at intervals not to exceed ten years, involvement of federal, state, local agencies and Indian tribes that manage lands or programs affecting the wildlife, and incorporation of public participation.

Winter Hibernaculum. A protective case, covering, or structure, such as a plant bud, tree bark, or burrow in which an organism remains dormant for the winter; the shelter of a hibernating animal.

Woodland. A forest community occupied primarily by noncommercial species such as juniper, mountain mahogany, or aspen.

Xeric. An environment or habitat that is extremely dry, lacking humidity and water.

Zone of Saturation. The area in an aquifer, below the water table, in which relatively all pores and fractures are saturated with water. The phreatic zone may fluctuate with changes of season and during wet and dry periods. Multiple zones of saturation may occur below any given point on the surface.

Page 20 Glossary

INDEX

Adaptive Management	Appendix E
Alternatives	Section 2.1.1
Amphibian	Sections 3.7.1.2; 3.7.1.3
Ancillary Facilities	Section 2.5.1.4
Applicant–Committed Environmental Protection Measu	res Section 2.5.3; Appendix E
Appropriate Management Level	Section 3.13.1.1
Aquatic Birds	Section 3.6.1; Appendix F3.6
Aquifer	
Archaeological Resource	Sections 3.16.1.1; 3.17.1.1
Archaeological Site	Section 3.14.1.1
Area of Critical Environmental Concern (ACEC)	Section 3.14.1.1
Avoidance Areas	Section 3.8.1.2; Appendix E
Best Management Practices	Section 2.3.1; Appendix D
Big Game	Section 3.6.1.4, Appendix F3.6
Brood Range (Greater sage-grouse)	Section 3.6.1.2; Appendix F3.6
Candidate Species	Sections 3.6.1.2; 3.7.1.4, p. 3.7-18-19
Climate	Section 3.1.1.3
Climate Change	Section 3.3.1.4
Conservation Agreement	Section 3.17.1.4
Corridor	Section 1.3.1 and 3.8.1.4
Critical Habitat (threatened and endangered species)	Sections 3.6.1.2; 3.7.1.4; Appendices F3.6 and F3.7
Cultural Property	Section 3.17.1
Cultural Resources	Section 3.16
Cumulative Effect(s)	Sections 2.9; 3.1.4
Dispersed Recreation Activities	Sections 3.9.1
Distributed Locations (pumping)	Section 2.1.1
Drawdown	
Ecological System	Section 3.6.1.1
Endangered Species	Sections 3.5.1.2; 3.6.1.1 and 3.7.1.1; Appendices F3.5; 3.6; 3.7
Endangered Species Act (ESA) of 1973, as amended	
Exclusion Areas	Section 3.8.1.2
Faults (Geologic)	
Fire Suppression	Section 3.6; Appendix F3.6
Flood Plain	Section 3.5.2.2

Greenhouse Gas	
Groundwater Resources	Section 3.3.1.5
Hazardous Materials	Section 3.19.1.2, Section 3.19.1.3
Herd Management Area	Section 3.13.1.1
Historic Property	Section 3.16.2.1
Impact Parameters	Section 2.10
Important Bird Area	Sections 3.6.1.2 and 3.6.1.4
Invasive Species	Section 3.5.1.2; Appendix F3.5
Key Observation Point	Section 3.15.1;-Appendix F3.15
Land Available for Disposal	Section 3.8-1
Land Use Plan	2-9; Appendix D
Leasable Minerals	Section 3.11.1.1
Management Objective (species conservation)	Sections 3.5.1; 3.6.1; 3.7.1
Migration Corridor	Section 3.6.1.2
Mitigate, Mitigation	Section 3.20
Mitigation Measure	Section 3.20
Monitoring	Appendices C and E
National Ambient Air Quality Standards	Section 3.1.1.2
National Register of Historic Places	Sections 1.3.2; 3.16.1.1
No Action Alternative	Section 2.2
Noxious Weed	Section 3.5.1.2
Off-highway Vehicle	Section 3.9.1.1
Paleontology	Section 3.2.1.1
Permeability (rock)	Section 3.3.1.5
Phreatophyte	Section 3.5.1.4
Proposed Action Alternative	Section 2.2
Proposed Project Facilities	Section 2.5
Points of Diversion	Section 2.1.1
Public Land	Section 3.8.1.2
Raptor	Section 3.6.1.2
Recovery Plan	Section 3.6.1.2 and 3.7.1.4
Recreation Area	
Recreation Site	
Resource Management Plans	2-9; Appendix D
Riparian	Sections 3.5.1.2 and 3.5.1.4; 3.5.2.8
Rock art	Sections 3.1/1.1 and 3.16.1.1

Sacred Site	Sections 3.16.1.1 and 3.17.1.1
Section 7 of the Endangered Species Act	Section 1.5.5
Sensitive Species (Bureau of Land Management)	Sections3.5.1.2; 3.6.1.2; and 3.7.1.4
Special Designation Area	Section 3.14.1.1
Special Recreation Management Area	Section 3.9.1.2
Special Status Species	Sections3.5.1.2; 3.6.1.2; and 3.7.1.4
Special Use Area	Section 3.9.1.2
Species of Management Concern	Sections3.5.1.2; 3.6.1.2; and 3.7.1.4
Threatened Species	Sections3.5.1.2; 3.6.1.2; and 3.7.1.4
Traditional Cultural Property	Sections 3.16.1.1 and 3.17.1.1
Traditional Use	Sections 3.16.1.1 and 3.17.1.1
Visual Resources	Section 3.15
Water Rights	
Wetlands	Section 3.5.1.2
Wild Horses	Section 3.13.1.2
Wilderness	Section 3.14.1.1
Wilderness Study Area	Section 3.14.1.1
Wildlife Action Plan	