

W S E NV C UT

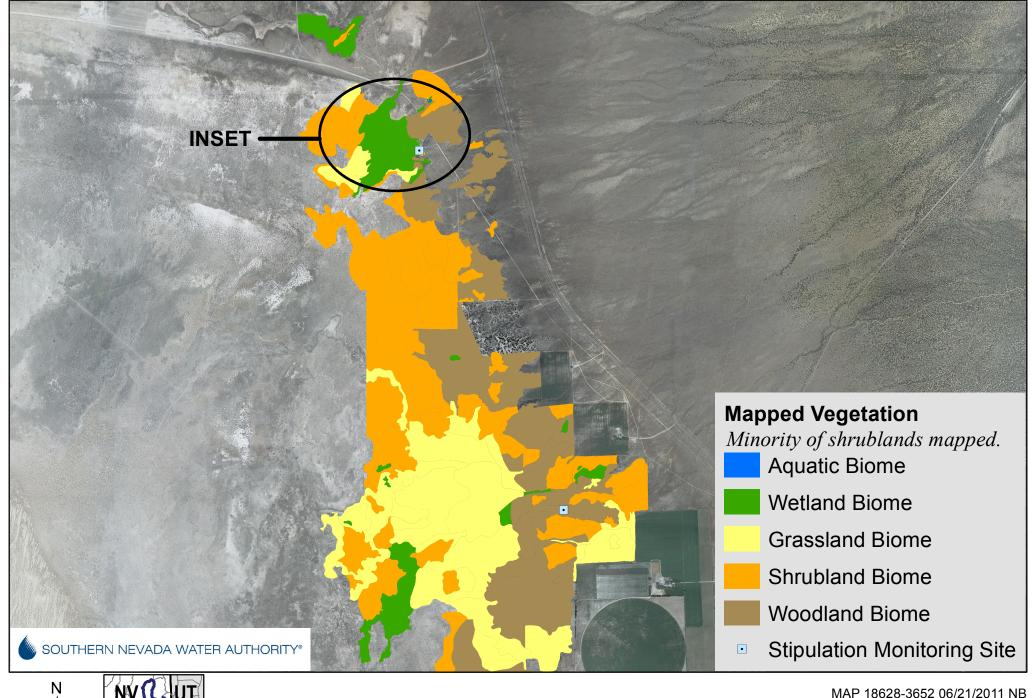
Mapped Vegetation in Spring Valley (2008, 2009)

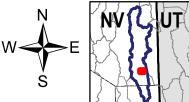
Northern Spring Valley not shown.

Miles

10

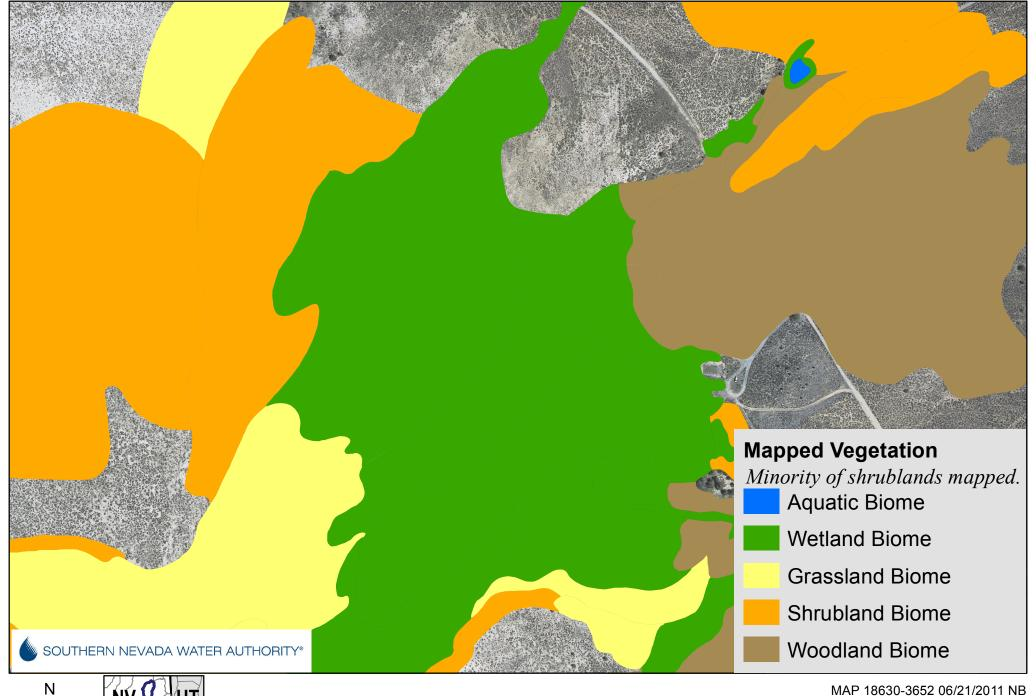
0 2.5 5



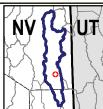


Mapped Vegetation, Shoshone Ponds Area (2008)

Miles 0 0.25 0.5








Vegetation Mapping, Shoshone Ponds Area (2008)

Meters 0 25 50 100



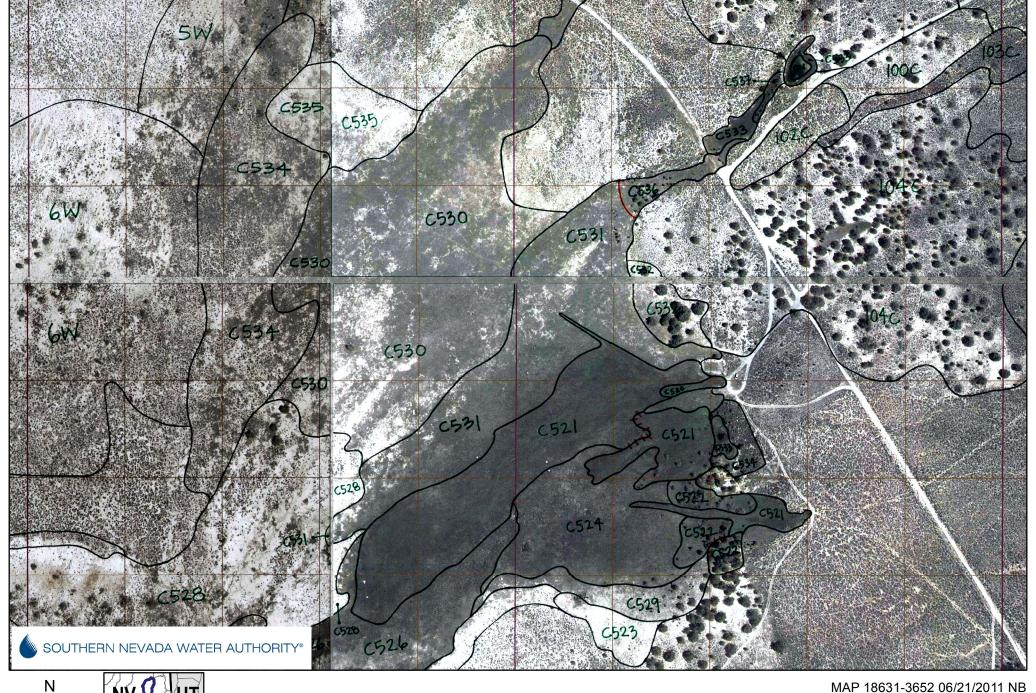




Vegetation Mapping, Shoshone Ponds Area (2008)

High Resolution (6 inch) Aerial Imagery

Meters 0 25 50 100



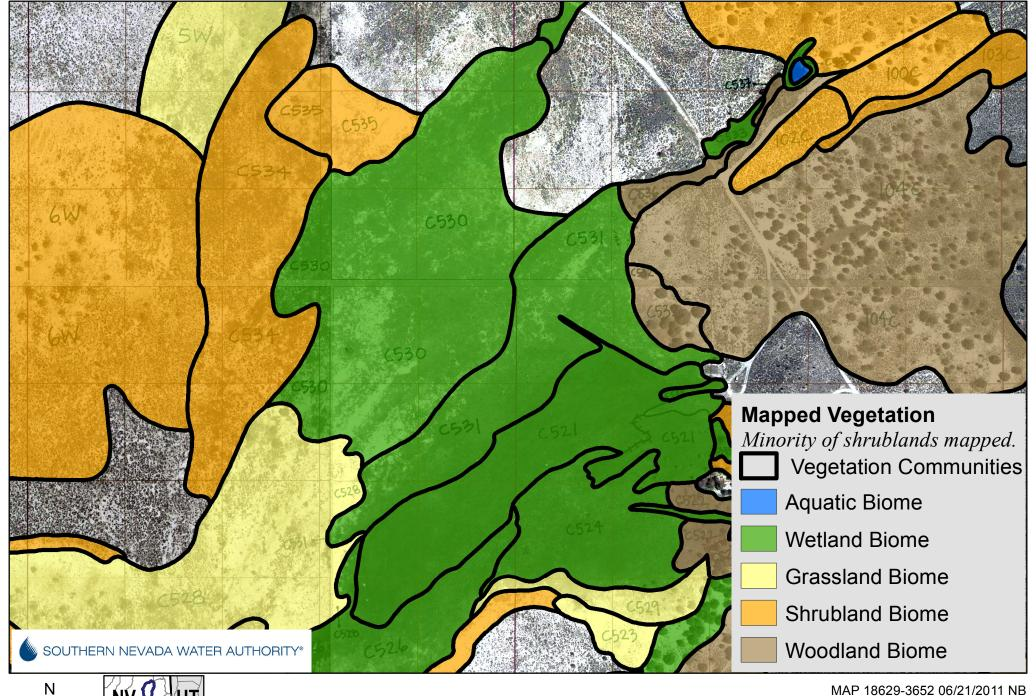
W E



Vegetation Mapping, Shoshone Ponds Area (2008)

Field Map of Vegetation Communities on Aerial Imagery

Meters 0 25 50 100







Vegetation Mapping, Shoshone Ponds Area (2008)

Biome Designation for Vegetation Communities

Meters

0 25 50

100