
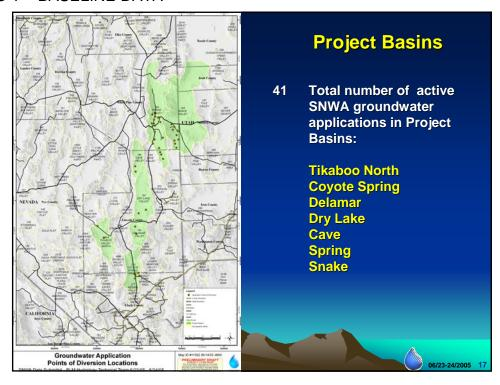
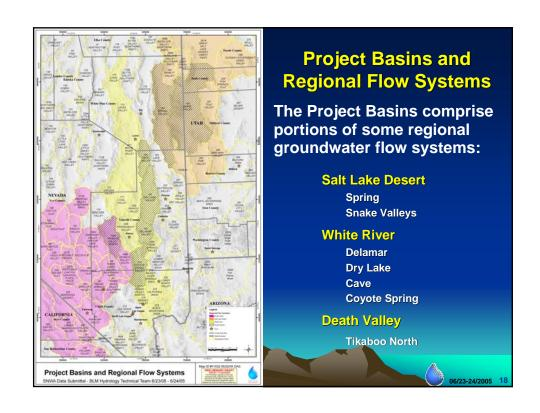



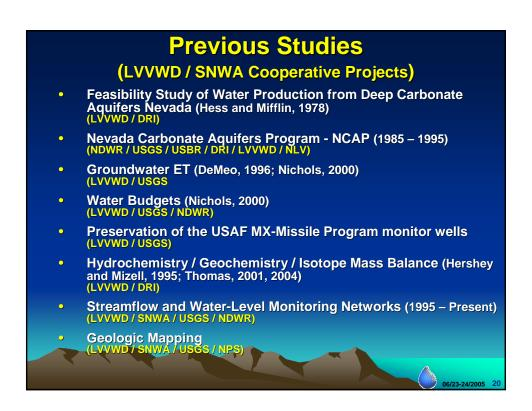
Anticipated Project Schedu		
Environmental review process	2005 - 2007	
Exploratory well drilling, geotechnical, survey, and design	2007 - 2009	
Primary pipeline construction in all segments except Snake and Tikaboo North Valleys	2009 - 2015	
Pipeline construction in Snake Valley	2015 - 2018 2019 - 2021	
Pipeline construction in Tikaboo Valley North		











# Previous LVVWD / SNWA Studies Cooperative Water Project (CWP) Report Series Related Report Nos. 3, 6, 7, 8, 9, 10, 11, 13, 14, 16, 17 Water Resources and Ground-Water Modeling in the White River and Meadow Valley Wash Flow Systems (LVVWD, 2001) Survey of groundwater and surface-water monitoring sites (SNWA, 2003 and 2005) Surface Water Resources and Basin Water Budget for Spring Valley, White Pine and Lincoln Counties (LVVWD, 2003)

# **Other Relevant Studies**

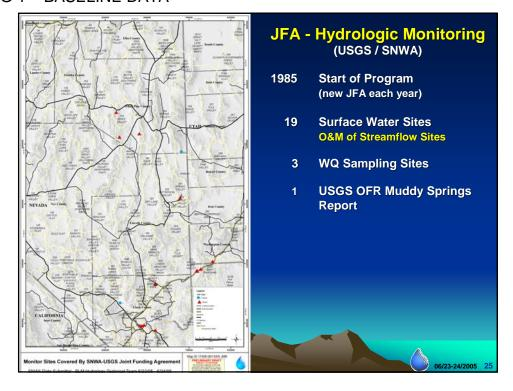
- NDWR / USGS Reconnaissance Report Series
- USAF MX Siting Investigation / Water Resources Program
- NDWR Nevada's Water Resources Report Series
- USGS Regional Aquifer System Analysis (RASA)
- NBMG Geologic Mapping (county maps)
- USGS Geologic Mapping
- NBMG Oil and Gas Well Databases

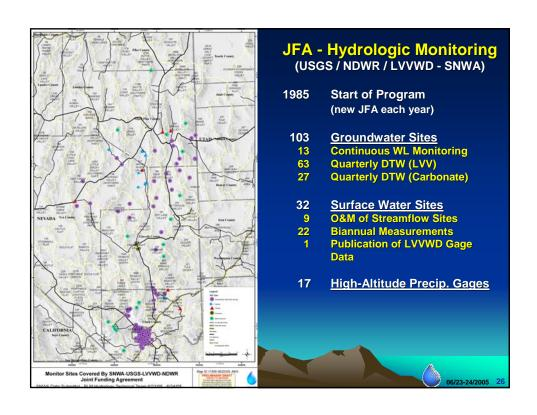


# **Data Collection / Compilation Efforts**


- Joint Funding Agreements Hydrologic Monitoring (USGS / SNWA / LVVWD / NDWR)
- SNWA data collection
  - SE Order 1169 study
  - Groundwater development project
- DRI water-chemistry sampling
- UNR ET / weather-station data / SNWA Vegetation Mapping
- Joint Funding Agreements Geophysical Surveys (USGS (GUMP) / SNWA)











	НА	Depth Drilled (ft)	Rock Type	DTW Date	DTW (ft)\1
181M-1	181	1,430	carbonate	06/09/05	677
181W909M	181	1,320	alluvium	04/30/05	525
182M-1	182	1,320	volcanic	02/21/05	825
182W906M	182	1,640	volcanic		
209M-1	209	940	carbonate		
180W501M	180				
180W902M	180				
169M-7	169				
169W508M	169				
169W509M	169				

